The East Sussex (Eastbourne)(Parking Places and Waiting, No Stopping and Loading Restrictions) Traffic Regulation Order 2021 Amendment No * 202*

Statement of Reasons

The County Council has a duty under section 122 of the Road Traffic Regulation Act 1984 when making TROs to consider the expeditious, convenient and safe movement of traffic and other traffic (including pedestrians) and the provision of suitable and adequate parking facilities on and off the highway. The East Sussex County Council as traffic authority propose to make the above-named order:

a) For safety reasons in order to prohibit waiting at all times at certain junctions to preserve sight lines facilitate turning movements.

- b) To improve the air quality by improving traffic flow and reducing congestion.
- c) To ensure and facilitate free flow of traffic and access/egress
- d) To improve levels of available parking and manage parking demands.
- e) For preserving or improving the amenities of the area through which the road runs:

as indicated in the documents and map deposited.

These proposals are being promoted under the provisions of the Road Traffic Regulation Act 1984 which allows the Council to take measures under Section 1.

In accordance with the above ESCC propose the following amendments to the above order.

- In order to prevent obstruction and maintain visibility, it is necessary to propose new No Waiting At Any Time in the following roads: Birch Road, Blackwater Road, Chatham Green, Cobbold Avenue, Dutchells Way, Harbour Quay, Hazelwood Avenue, Malvern Close, Slindon Crescent, St Lawrence Way, Staveley Road, Summerdown Road, Tanbridge Road, Telscombe Road, Tideswell Road, Willingdon Road, Woburn Way
- In order to prevent obstruction and maintain visibility, it is necessary to propose changes to No Waiting At Any Time in the following roads: **Bedfordwell Road, Birch Close, Cavendish Avenue, East Dean Road, Hazelwood Avenue, Meads Road, Pevensey Road, Seaside**
- In order to prevent obstruction and maintain visibility, it is necessary to propose changes to reduce the length of Permit Holders or Time Limited bays and make changes to adjacent restrictions in the following road: **Cavendish Place**
- In order to prevent obstruction and maintain visibility, it is necessary to propose changes to reduce the length of Permit Holders or Pay and Display bays and make changes to adjacent restrictions in the following roads: **King Edwards Parade**, **Lascelles Terrace**

- In order to better utilise existing road space, it is proposed to replace an Ambulance Only bay with No Waiting At Any Time in the following road: **Belmore Road**
- In order to allow access and egress for residents it is proposed to reduce the length of Permit Holders or Time Limited bays in the following road: **Spencer Road**
- In order to allow access and egress for residents it is proposed to reduce the length of Taxi Only bays in the following road: **Old Orchard Road**
- In order to increase parking provision for permit holders and visitors, it is proposed to introduce new and make changes to existing Permit holders or Time Limited bays and adjacent restrictions in the following road: **Blackwater Road**
- In order to introduce new disabled bays, changes to Disabled Persons Parking Places and adjacent restrictions are proposed in the following roads: Arlington Road, Carew Road, Carlisle Road, Hyde Gardens, Langney Road, Lismore Road, Longstone Road, Seaside
- In order to better utilise existing road space, it is proposed to replace a section of Disabled Persons Parking Places with Taxi Only bays in the following road: Wilmington Gardens
- In order to better utilise existing road space, it is proposed to introduce a new Car Club bay in the following road: Langney Road
- In order to improve safety for children and parents, it is proposed to introduce a School Keep Clear in the following road: **Cobbold Avenue**
- In order to improve loading provision for goods vehicles, it is proposed to replace a section of Permit Holders or Pay and Display with a dual use Loading Bay and Taxi Only bay in the following road: **Cornfield Road**
- In order to better utilise existing road space, it is proposed to reduce the operating hours of a Bus Lane in the following road: **Gildredge Road**
- In order to better utilise existing road space, it is proposed to replace a Loading Bay with a Motorcycle Only bay in the following road: **Station Street**
- In order to better utilise existing road space, it is proposed to replace Taxi Only bays with a Motorcycle Only parking area and make changes to adjacent restrictions in the following road: **Hyde Gardens**
- In order to increase provision of overnight parking for residents, it is proposed to reduce the operating hours of Disabled Persons Parking Places in the following road: Junction Road
- In order to improve access for public transport, it is proposed to extend a Bus Stop Clearway and reduce the adjacent Permit Holders or Time Limited bays in the following road: **Meads Street**

Further changes have been proposed which will ratify some of the provisions in the Traffic Regulation Order and which will have no physical change on site.

EAST SUSSEX COUNTY COUNCIL

ROAD TRAFFIC REGULATION ACT 1984, ROAD TRAFFIC ACT 1991 & TRAFFIC MANAGEMENT ACT 2004

The East Sussex (Eastbourne)(Parking Places and Waiting, No Stopping and Loading Restrictions) Traffic Regulation Order 2021 Amendment No * 202*

Notice is hereby given that East Sussex County Council propose to make the above Order under the relevant sections of the Road Traffic Regulation Act 1984, as amended, and of all other enabling powers which will introduce new or revise the existing parking, waiting and loading restrictions along the following lengths of road:-

Changes to **Prohibition of Waiting At Any Time** - Bedfordwell Road, Belmore Road, Birch Close, Blackwater Road, Carlisle Road, Cavendish Avenue, Cavendish Place, East Dean Road, Hazelwood Avenue, King Edwards Parade, Lascelles Terrace, Meads Road, Old Orchard Road, Pevensey Road, Seaside

Changes to No Loading At Any Time - Cavendish Place, King Edwards Parade

Changes to **Permit Holders or Time Limited Mon to Sat 8am-6pm maximum stay 2 hours no return within 1 hour** - Cavendish Place, Meads Street, Spencer Road

Changes to **Permit Holders or Time Limited Mon to Sat 8am-6pm maximum stay 4 hours no return within 1 hour** - Blackwater Road

Changes to **Permit Holders or Pay and Display Mon to Sat 8am-6pm maximum stay 4 hours no return** within 1 hour - Lascelles Terrace

Changes to **Permit Holders or Pay and Display Mon to Sat 8am-6pm maximum stay 2 hours no return within 1 hour** - Cornfield Road

Changes to Permit Holders Only Mon to Sat 8am-6pm - Langney Road

Changes to Permit Holders or Pay and Display 8am - 6pm 1 April to 31 October - King Edwards Parade

Changes to Taxis Only At Any Time - Old Orchard Road

Changes to **Disabled Persons Parking Places maximum stay 3 hours no return within 2 hours -** Hyde Gardens, Junction Road, Lismore Road

Changes to **Disabled Persons Parking Places 8am-11pm maximum stay 30 minutes no return within 1 hour** - Wilmington Gardens

Changes to Bus Lane All Hours Cycles permitted - Gildredge Road

Changes to Bus Stop Clearway No Stopping except Local Buses - Meads Street

Introduction of **Prohibition of Waiting at Any Time** - Birch Road, Blackwater Road, Chatham Green, Cobbold Avenue, Dutchells Way, Harbour Quay, Hazelwood Avenue, Malvern Close, Slindon Crescent, Spencer Road, St Lawrence Way, Staveley Road, Summerdown Road, Tanbridge Road, Telscombe Road, Tideswell Road, Willingdon Road, Woburn Way

Introduction of **Permit Holders or Time Limited Mon to Sat 8am-6pm maximum stay 4 hours no return within 1 hour** - Blackwater Road

Introduction of **Disabled Persons Parking Places** - Carew Road, Carlisle Road, Langney Road, Longstone Road, Seaside

Introduction of **Disabled Persons Parking Places 8am-8pm maximum stay 1 hour no return within 1 hour** - Arlington Road

Introduction of Taxis Only at Any Time - Wilmington Gardens

Introduction of Car Club Only at Any Time - Langney Road

Introduction of School Keep Clear Mon to Fri 8am-9.30am and 2.30pm-4pm - Cobbold Avenue

Introduction of Loading/ Unloading Goods Vehicles Only 7am-7pm and Taxi Only 7pm-7am - Cornfield Road

Introduction of Motorcycles Only at Any Time - Station Street

Introduction of Motorcycles Only Parking Place at Any Time - Hyde Gardens

Removal of Ambulances Only at Any Time - Belmore Road

Removal of Doctors Only at Any Time - Lismore Road

Removal of Loading/ Unloading Goods Vehicles Only 7am-7pm - Station Street

Removal of Taxi Only at Any Time – Hyde Gardens

A copy of the draft Order, plans showing the lengths of road and a statement of the Council's reasons for proposing the Order along with a copy of the Order being amended can be viewed in Reception, East Sussex County Council, County Hall, St. Anne's Crescent, Lewes BN7 1UE on Monday to Friday between 9am and 4pm or online at https://consultation.eastsussex.gov.uk/economy-transport-environment/eastbourne-2-formal

Any person wishing to make an objection or other representation concerning this proposal must do so in writing, together with the grounds on which it is made, to Communities Economy & Transport, Parking, B Floor, East Sussex County Council, County Hall, St. Anne's Crescent, Lewes BN7 1UE, email parking.escc@eastsussex.gov.uk or online at https://consultation.eastsussex.gov.uk/economy-transport-environment/eastbourne-2-formal quoting reference TRO/506 to arrive no later than 7 February 2025.

If you have any questions, require further information or would like paper copies of the proposals please telephone Parking Services on 01323 466244 or email <u>parking.escc@eastsussex.gov.uk</u>

Phillip Baker, Deputy Chief Executive

Governance Services Department, County Hall, Lewes, East Sussex, BN7 1UE

EAST SUSSEX COUNTY COUNCIL

BUS STOP CLEARWAY

NOTICE is hereby given that East Sussex County Council propose to extend the length and operational times of a bus stop clearway (as defined in Schedule 7, Part 3 provision 3 of the Traffic Signs Regulation and General Directions 2016), which will change the restriction to:-

NO STOPPING AT ANY TIME EXCEPT LOCAL BUSES

Meads Street, North side From a point 8 metres north-west of the boundary of numbers 20 and 22 Meads Street north-westwards for a distance of 25 metres.

The bus stop clearway conforms to current regulations and will ensure unhindered access for the local scheduled bus services.

January 2025

Parking Services East Sussex County Council County Hall Lewes BN7 1UE parking.escc@eastsussex.gov.uk Telephone Number: 01323 466244

EAST SUSSEX COUNTY COUNCIL

ROAD TRAFFIC REGULATION ACT 1984, ROAD TRAFFIC ACT 1991 & TRAFFIC MANAGEMENT ACT 2004

The East Sussex (Eastbourne) (Parking Places and Waiting, No Stopping and Loading Restrictions) Traffic Regulation Order 2021 Amendment No * 202*

East Sussex County Council, in exercise of their powers under Sections 1(1), 2(1) to (4), 3(2), 4(2), 32, 35(1) and (3), 45, 46, 49, 51, 52 and 53 of, and Part IV of Schedule 9 to the Road Traffic Regulation Act 1984 ("the Act"), as amended, the Road Traffic Act 1991, as amended, Part 6 of the Traffic Management Act 2004, and of all other enabling powers and after consultation with the Chief Officer of Police in accordance with Part III of Schedule 9 to the Act hereby make the following Order:-

1. Commencement and citation

This Order may be cited as "The East Sussex (Eastbourne) (Parking Places and Waiting, No Stopping and Loading Restrictions) Traffic Regulation Order 2021 Amendment No. * Order 202*" and shall come into effect on xxxxxx

- 2. When this Order comes into effect:
 - (i) The East Sussex (Eastbourne) (Parking Places and Waiting, No Stopping and Loading Restrictions) Traffic Regulation Order 2021 as amended, shall have effect except as hereinafter contained.
 - (ii) The Order Plans shall be amended as follows:

The map tiles below shall be revoked	The map tiles below shall be inserted
Overview Area A	Overview Area A Revision *
ND173	ND173 Revision *
NE172	NE172 Revision *
NF172	NF172 Revision *
Overview Area B	Overview Area B Revision *
NN185	NN185 Revision *
Overview Area C	Overview Area C Revision *
NW171	NW171 Revision *
NX171	NX171 Revision *
NX172	NX172 Revision *
NY172	NY172 Revision *
OB170	OB170 Revision *
OC176	OC176 Revision *
OG170	OG170 Revision *
OI172	OI172 Revision *
Overview Area D	Overview Area D Revision *
NK187	NK187 Revision *
NK190	NK190 Revision *
NM187	NM187 Revision *
NM188	NM188 Revision *
NR182	NR182 Revision *
NS182	NS182 Revision *
NV182	NV182 Revision *
NV186	NV186 Revision *
NV187	NV187 Revision *
NY181	NY181 Revision *
NZ181	NZ181 Revision *
OC177	OC177 Revision *

Overview Area E	Overview Area E Revision *
OL174	OL174 Revision *
OM174	OM174 Revision *
OP173	OP173 Revision *
OQ173	OQ173 Revision *
OQ174	OQ174 Revision *
Overview Area TC	Overview Area TC Revision *
OD179	OD179 Revision *
OE178	OE178 Revision *
OF177	OF177 Revision *
OF178	OF178 Revision *
OF179	OF179 Revision *
OG177	OG177 Revision *
OG178	OG178 Revision *
OG179	OG179 Revision *
OH175	OH175 Revision *
OH176	OH176 Revision *
OH177	OH177 Revision *
OH178	OH178 Revision *
OI176	OI176 Revision *
OI177	OI177 Revision *
OI178	OI178 Revision *
OJ176	OJ176 Revision *
OJ177	OJ177 Revision *
OK175	OK175 Revision*
OK176	OJ176 Revision *
OK177	OK177 Revision *
OL177	OL177 Revision *
OL178	OL178 Revision *
ON177	ON177 Revision *

(iii) Part I - Preliminary Interpretation shall be amended by adding the following definitions;

1.	"car club" means a car club or similar organization (including any person or organisation acting on behalf of such club or organisation) approved in writing by the Council;	
	"car club vehicle" means a vehicle of a type approved by the Council and provided by a car club or by the Council for the use of persons who have paid any relevant membership or other car club charge and who clearly and continuously display a car club permit approved by the Council in the vehicle;	

- (iv) Part II Waiting and Loading restrictions and designation of Parking Places shall be amended by adding the following definitions:
- 4. (15) Each parking place referred to in the Order Plans as being Resident Permit Holders parking places, or as being Resident Permit Holders or Time Limited parking places may be used, subject to the provisions of this Order, for the leaving during the permitted hours of such vehicles of the class specified in paragraph (1) of this Article which display in the manner specified in Article 5(2) either valid resident's or resident's visitor permit issued in respect of that vehicle under the provisions of this Order, or where such a permit is not displayed in the manner specified in Article 5(2), the vehicle does not wait in the parking place for a period exceeding the permitted length of stay.

	(16)	Each parking place referred to in the Order Plans as being Car Club parking places may be used, subject to the provisions of this Order, for the leaving during the permitted hours of car club vehicles displaying a valid Car Club permit issued by Eastbourne Parking Information Centre.
--	------	--

- (v) Part III Supplementary Provisions Display of tickets, permits, waivers and blue badges shall be amended by replacing the following definition:
- 5. (2) A valid permit shall be clearly and continuously displayed in a vehicle so that the VRM (Vehicle Registration Mark), permit code and expiry date, or in the case of a scratch card permit the VRM, permit code and date when parking is allowed, including the time where applicable, is clearly visible from the front or nearside of the vehicle, for its entire length of stay in that parking place. In the case of a day permit issued by a hotel or guest house acting as an authorized agent of the Council, the name of the issuing hotel or guest house shall be displayed in place of the VRM.
 - (vi) Schedule G7 Cost of Car Club Permits shall be inserted as follows:

)

Schedule G7 - Cost of Car Club Permits

Car Club Permit - £25 each

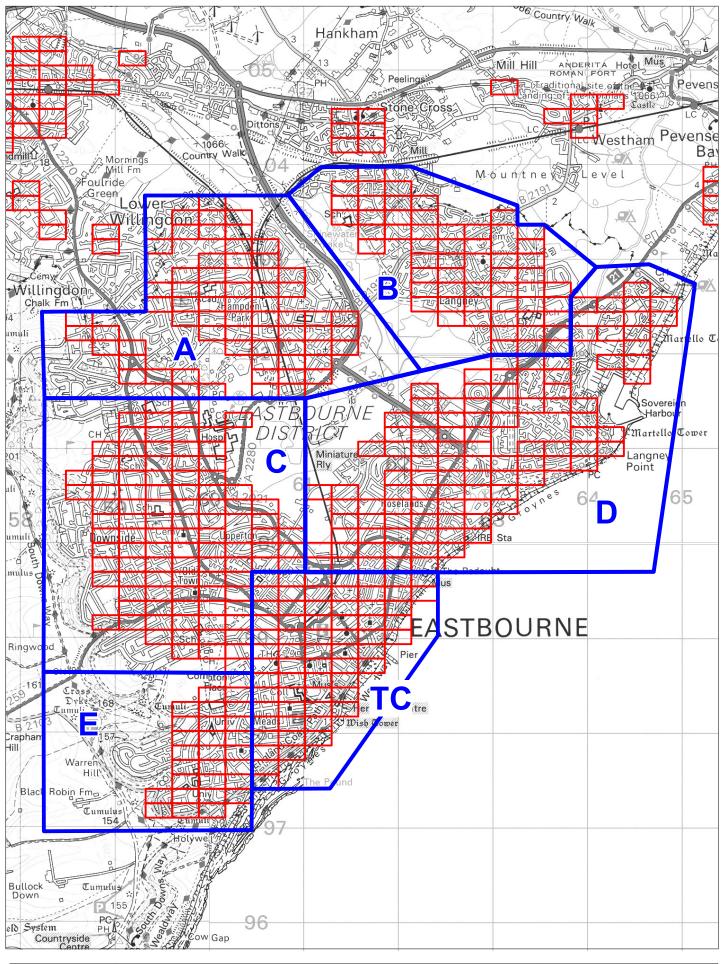
THE COMMON SEAL of	
EAST SUSSEX COUNTY COUNCIL	
was affixed hereto	
on the xx day of xxxxxxx	
Two Thousand and xxxxxx	
in the presence of:-	

AUTHORISED SIGNATORY

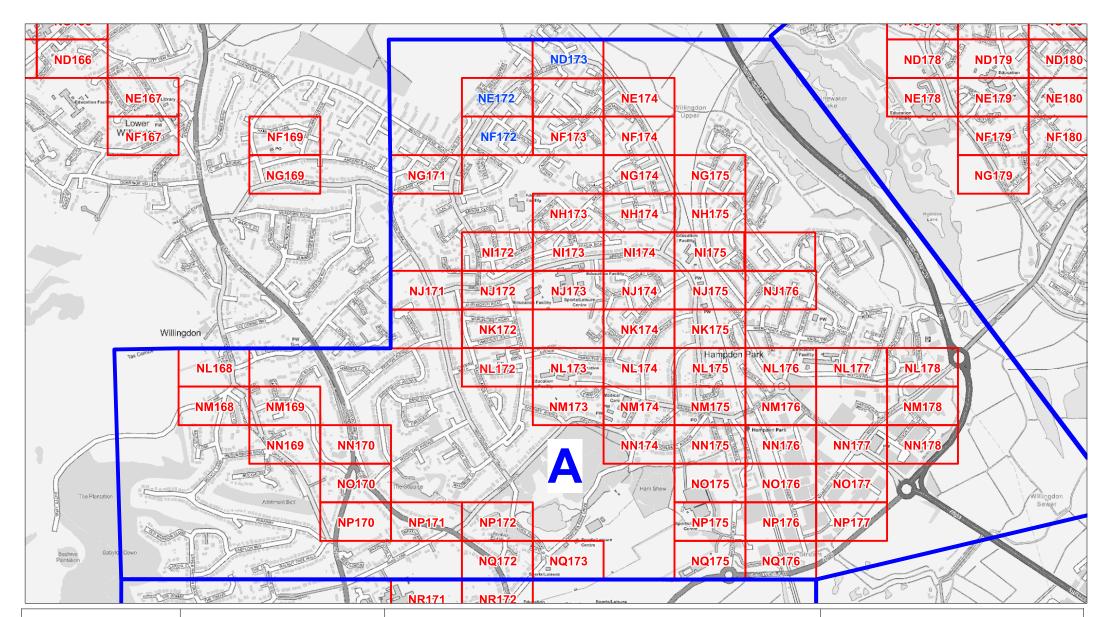
H & T Ctte. 2.4.74 - para 4.2 joint report of Director of Legal & Community Services & County Engineer - Para 4. The East Sussex (Eastbourne) (Parking Places and Waiting, No Stopping and Loading Restrictions) Traffic Regulation Order 2021 Amendment No * 202*

The Order Plans

Amendments



East Sussex County Council	The East Sussex (Eastbourne) (Parking Places and Waiting, No Stopping and Loading Restrictions) Traffic Regulation	Locations of Parking and		W S E	
	Order 2021 Amendment No * 202*	· · · · · · · · · · · · · · · · · · ·		SCALE	NTS
			© Crown copyright. All rights reserved	DATE	06/01/2025
	AREA OVERVIEW	Map Tile	East Sussex County Council Licence No. 100019601 2025	Tile Ref: Area C	Overview Revision: 2025



East Sussex County Council

The East Sussex (Eastbourne) (Parking Places and Waiting, No Stopping and Loading Restrictions) Traffic Regulation Order 2021 Amendment No * 202*

AREA A Overview

AA000 Tile Ref amended by this TRO

Existing Tile Ref

AA000

Locations of Parking, Waiting, No Stopping,

and Loading Restrictions

© Crown copyright. All rights reserved East Sussex County Council Licence No. 100019601 2025 NTS

06/01/2025

Revision: 2025

SCALE

DATE

Tile Ref: Overview Area A



© Crown copyright. All rights reserved	
East Sussex County Council	
Licence No. AC0000808855 2025	

East Sussex County Council

The East Sussex (Eastbourne) (Parking Places and Waiting, No Stopping and Loading Restrictions) Traffic Regulation Order 2021 Amendment No * 202*

Area A



Key to TRO Restriction Types

No Waiting at Any Time No Waiting No Loading at Any Time No Loading at Any Time Pay and Display Resident Permit Holders Only --- Permit Holders Only Permit Holders or Pay and Display Permit Holders or Time Limited Loading/Unloading Only and Taxi C Disabled Badge Holders Only

		Motorcycles Only
		Loading/ Unloading
		Limited Waiting
		Ambulance Only
		Doctors Only
		Buses Only
	1	No Stopping On Entrance Markin
		On Entrance Markin
		No Waiting Vehicles
		5 tonnes gross weig
Only		No Stopping

Taxi Only	Key to Labels
Motorcycles Only	ABCD Proposed New or
Loading/ Unloading Only	Change to Existing
Limited Waiting	Permanent
Ambulance Only	TRO restriction
•	ADOD Existing
 Doctors Only 	ABCD Permanent
Buses Only	TRO restriction
No Stopping On Entrance Markings	ABCD Non TRO item
No Waiting Vehicles over	Proposed No Waiting
5 tonnes gross weight	At Any Time
No Stopping	Proposed removal of
on Footway or Verge	No Waiting At Any Time

	Adjacent Map Tile		N
			W-D-E
			s
	•	SCALE	1:1000
		DATE	06/01/2025
e	-	Tile Revision	Ref: ND173

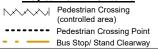
HSTER CLOSE 1,1 STERCIOSE 8 ٥Å, (V) HEELWOOD AVENUE MOBURN WAY \$⁴ ي s ST MARTINS ROAD 041 70 $^{\land}$ 79 NCV 8 5TPAUSCIOSE MOSION NA El Sub Sta Shelt 7g2 ح0 157 Bus Stop Clearway 5 4 (non TRO) - No Stopping 72 except Buses 7am-7pm c, 35 Shelter *‰* > 206 CROXDEN WAY 7₅₀ 7₈₀ Taxi Only Key to Labels The East Sussex (Eastbourne) Key to TRO Restriction Types Adjacent Map Tile

© Crown copyright. All rights reserved East Sussex County Council Licence No. AC0000808855 2025

> East Sussex County Council

(Parking Places and Waiting, No Stopping and Loading Restrictions) Traffic Regulation Order 2021 Amendment No * 202*

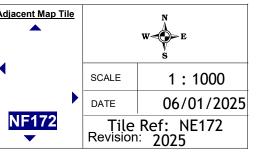
Area A Key to Non TRO Items





Motorcycles Only Loading/ Unloading Only Limited Waiting Ambulance Only Doctors Only Buses Only No Stopping On Entrance Markings No Waiting Vehicles over 5 tonnes gross weight No Stopping on Footway or Verge

ABCD Proposed New or Change to Existing Permanent TRO restriction ABCD Existing Permanent TRO restriction ABCD Non TRO item Proposed No Waiting At Any Time Proposed removal of No Waiting At Any Time





© Crown copyright. All rights reserved East Sussex County Council Licence No. AC0000808855 2025

> **East Sussex County Council**

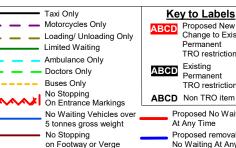
The East Sussex (Eastbourne) (Parking Places and Waiting, No Stopping and Loading Restrictions) Traffic Regulation Order 2021 Amendment No * 202*

Area A Key to Non TRO Items

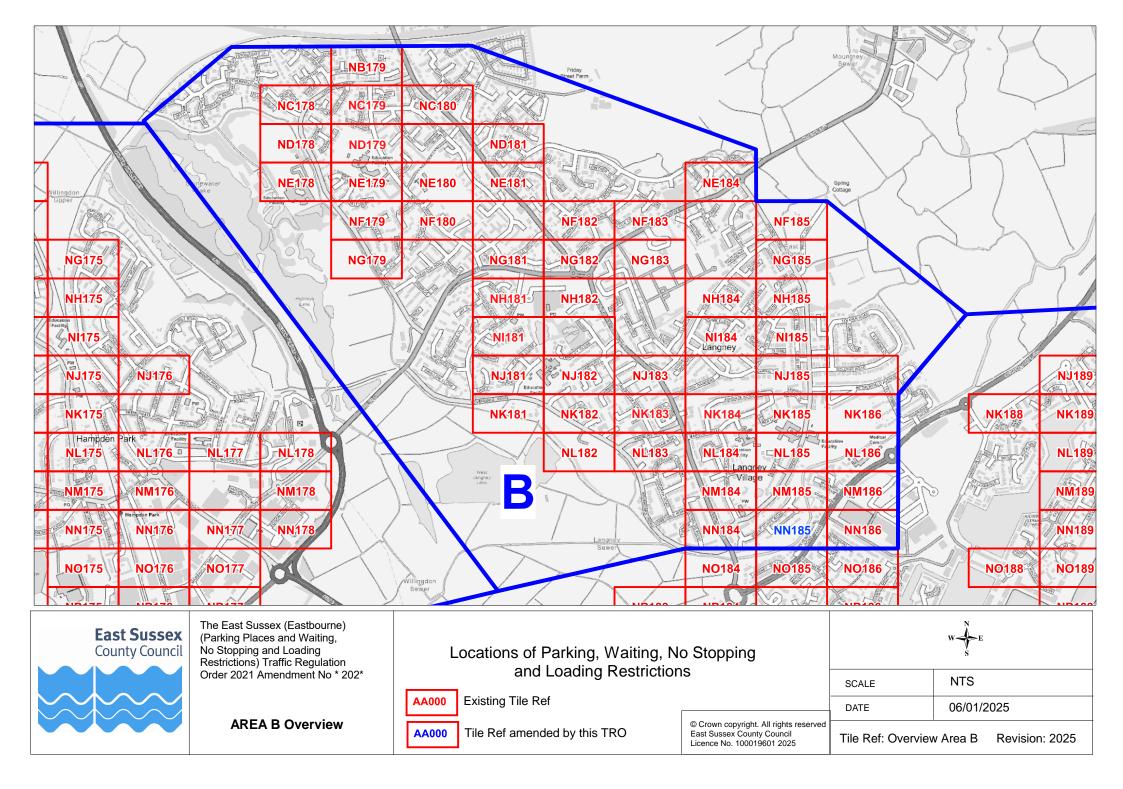
Pedestrian Crossing (controlled area) ---- Pedestrian Crossing Point - -Bus Stop/ Stand Clearway

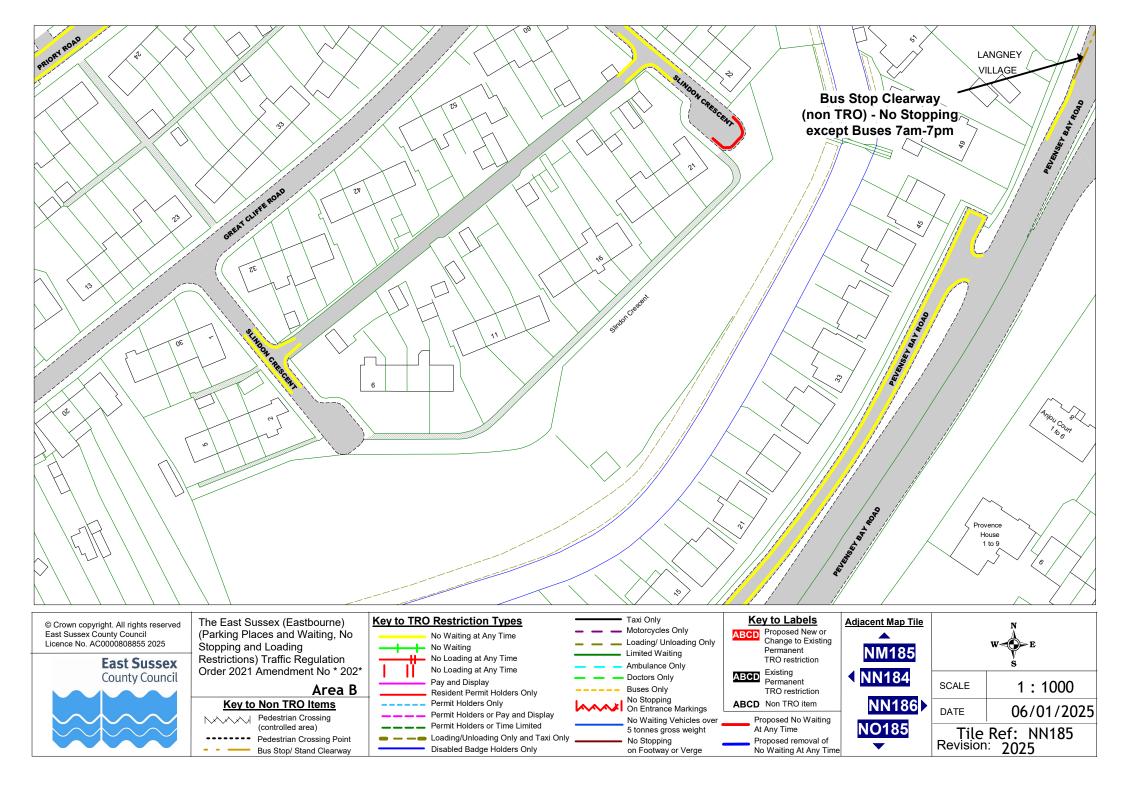
Key to TRO Restriction Types

No Waiting at Any Time No Waiting No Loading at Any Time No Loading at Any Time Pay and Display Resident Permit Holders Only --- Permit Holders Only Permit Holders or Pay and Display Permit Holders or Time Limited Loading/Unloading Only and Taxi Only Disabled Badge Holders Only

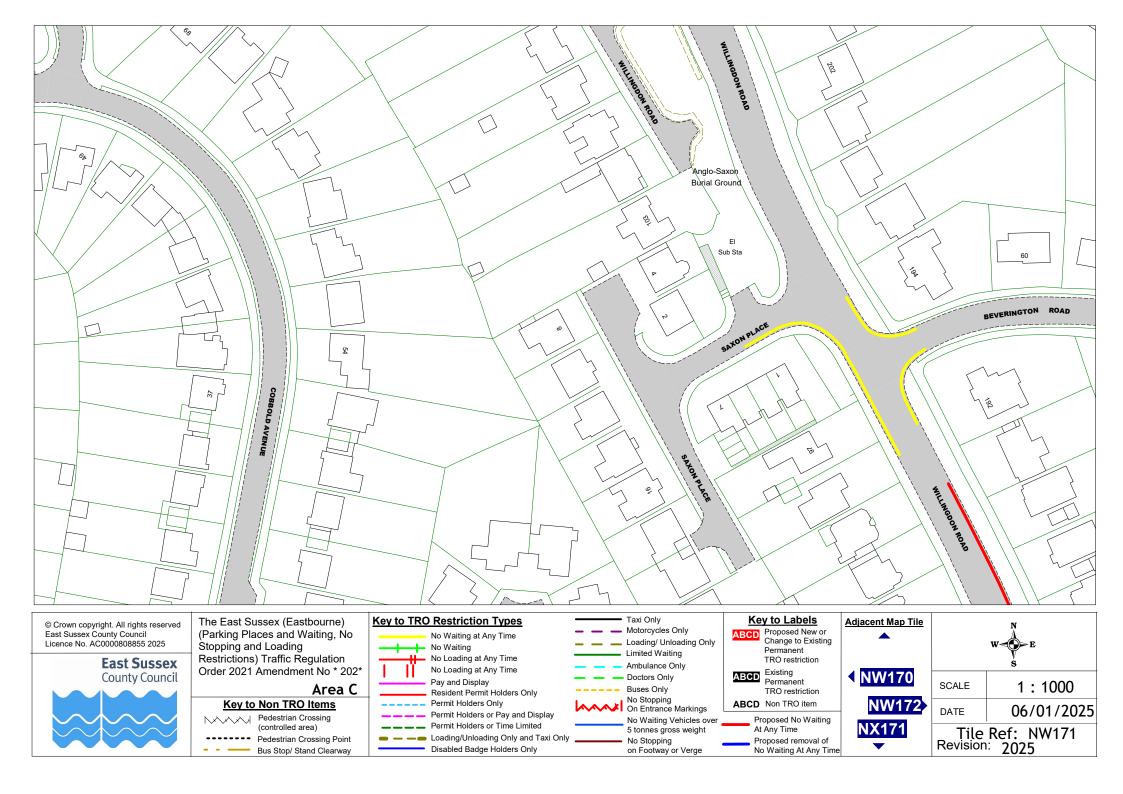


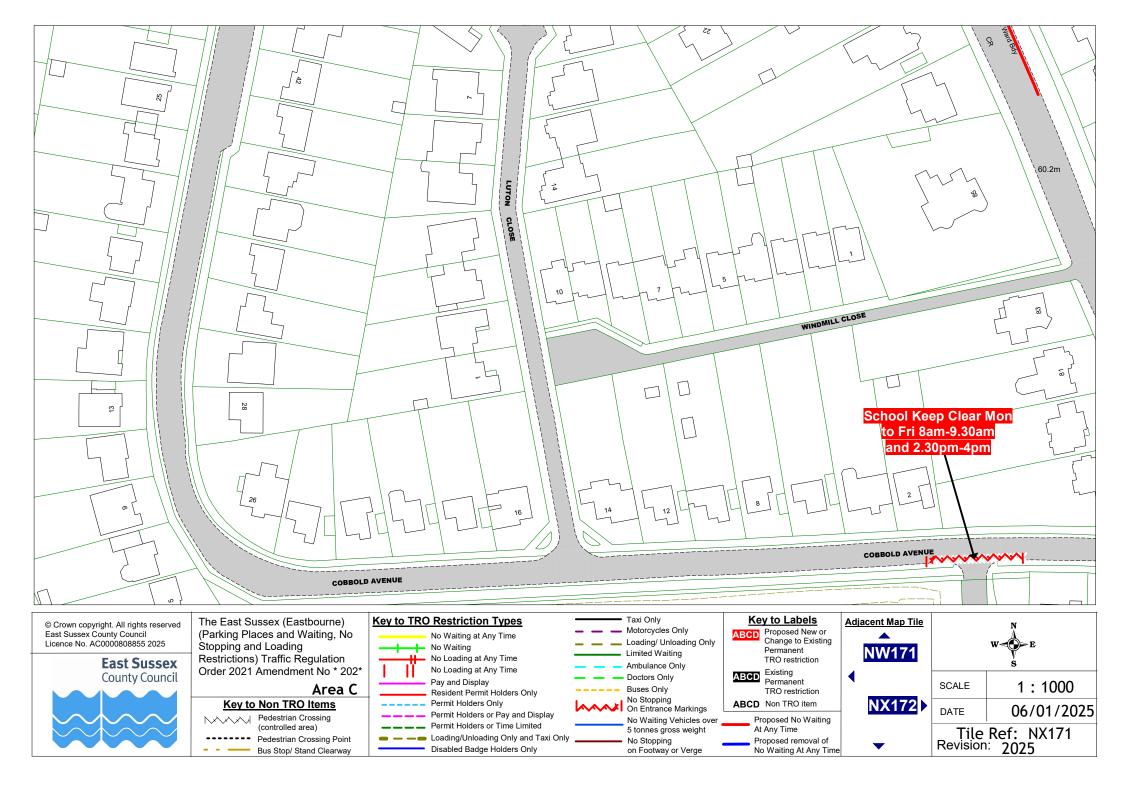
Key to Labels	Adjacent Map Tile	N	
ABCD Proposed New or Change to Existing Permanent TRO restriction	NE172		W - E
ABCD Existing Permanent TRO restriction	•	SCALE	1:1000
ABCD Non TRO item Proposed No Waiting	NF173	DATE	06/01/2025
At Any Time Proposed removal of No Waiting At Any Time	-	Tile Revision	Ref: NF172

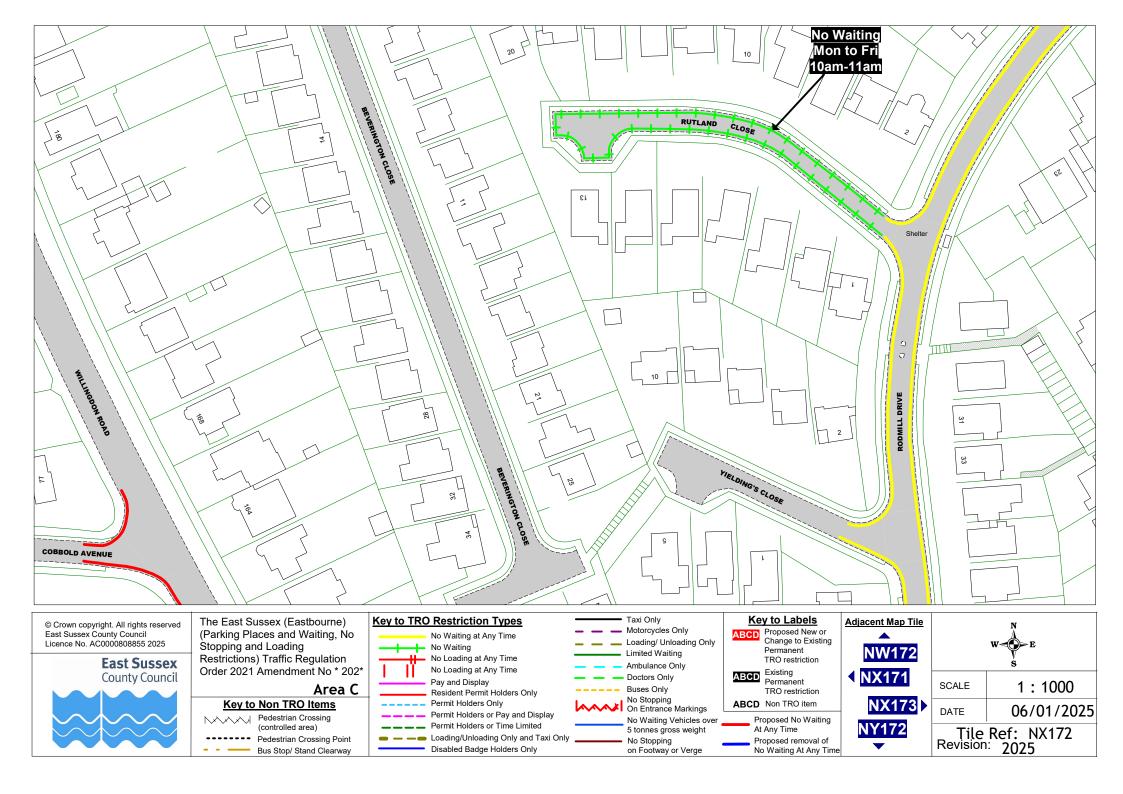


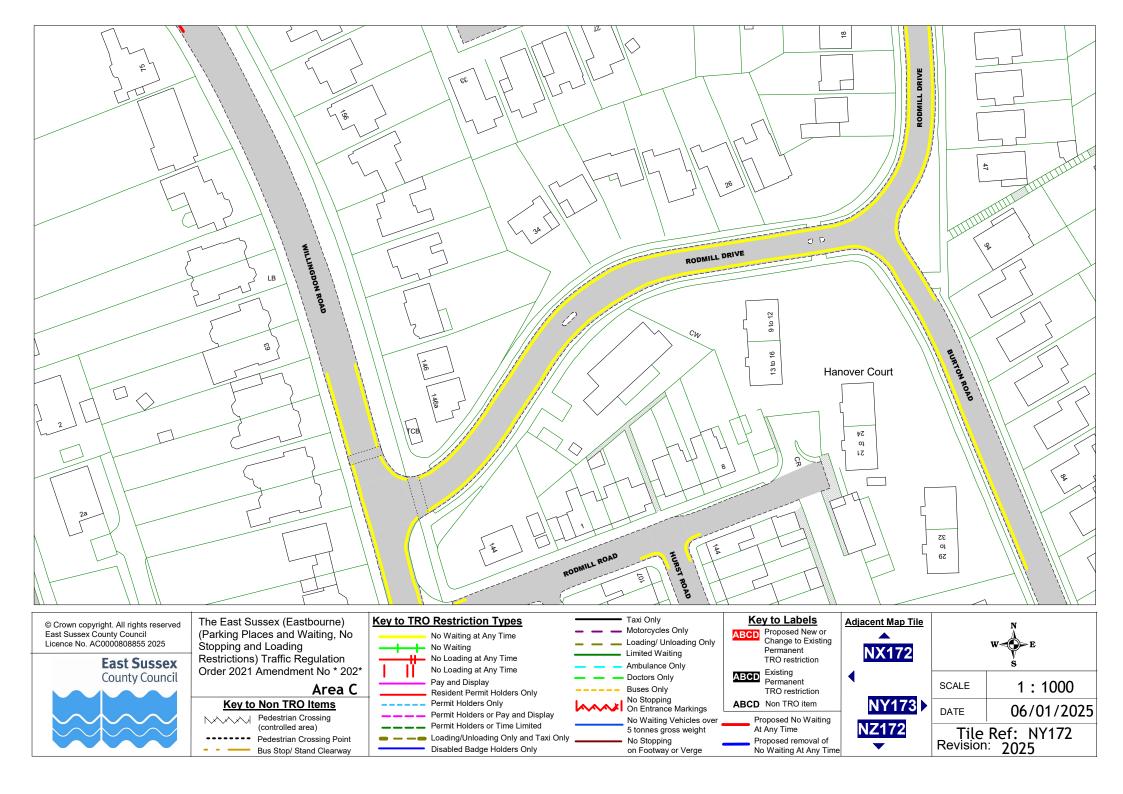


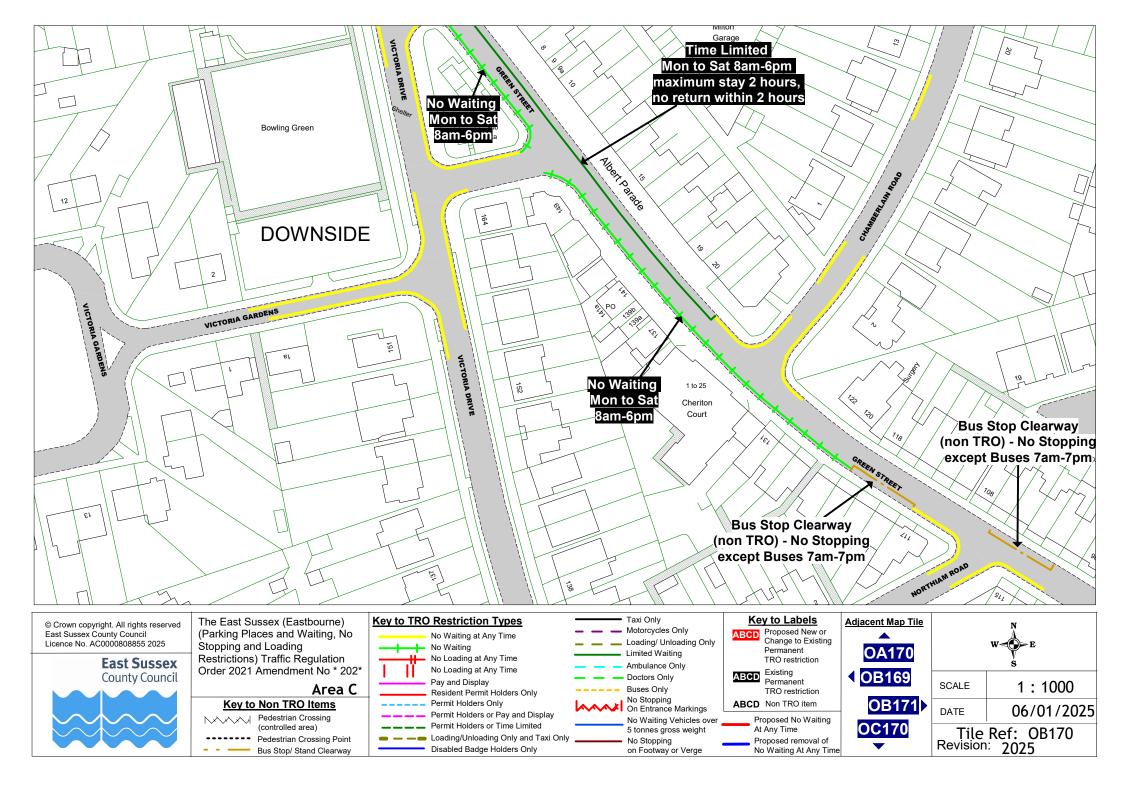
	w.	Planstein	T	IS - MARTINE	(there	at the	NQ172			NQ175	NQ176					NQ181
			-completion			NR171	NR172	ation Education So cility Pacifity	ettsllatsurs Centre or			8 50	i j	\searrow		NR181
		63	Canal Contraction	F.	NS170	NS171	NS172		NS174	\mathcal{N}	-	Æ		\nearrow	NS180	NS181
				Ē	NT170	NT171	NT172	NT173	A T		\mathcal{K}	Sabler		X	NT180	NT181
		Willingdon Hill		NU169	NU170	NU171_	NU172	NU173			Ry	Lottbridge Sewer	$\left(\right)$	NU179	NU180	NU181
		Further Minister		NV169	NV170		NV172	NV173	FIE	T				RIC		NV181
		Michaelson	NW168	NW169	NW170	NW171	NW172	NW173			TI.		fuest on Facility		NW180	NW181
	n		NX168	NX169		(NX171	NX172		NX174		L.	ŃX177	ŃX178		NX180	NX181
			EE,	NY169	1 Bar El Bar B		NY172	NY173	NY174=	-NY175	i and			NY179	Education ROSE	NY181
			A A A A A A A A A A A A A A A A A A A	NZ169		NZ171	NZ172	NZ173	STATE OF STATE	NZ175	Education Pacifity	$\langle \rangle$	NZ178	NZ179	-	NZ181
		-	VIII	OA169	OA170		OA172	-OA173		OA175	OA176		OA178	OA179-		OA181
	Elitari	antrali	A CARLER		OB170	OB171	La contraction of the second s	OB173	0B174	erton	S.C. II &	OB177		OB179		
				OC169 OD169			OC172 OD172	OC173	OC174 OD174	OC175	OC176 OD176	OC177	OC178	OC 179	OC180	OC181
				00109	OE170	OD171 OE171		OD173 OE173	OE174			OD177 OE177	OE178		1 15	
					OF170	OF171	OF172		OF174	OF175		OF177	OF178	OE179 Ballin Pallin OE179	OF180	OÉ181
Othern's Horry		A Company		OG169	OG170	OG171	OG172	OG173	OG174	OG175		0G177	OG178	OF179 OG179		
<i>हुँ थे</i> उ	Pos Duwn			Cherry Planiation	5	OH171	OH172	OH173	OH174	OH175	OH176	And a state of the	OH178	OH179		J
		Ringwood	71	Same	A.		01172	OI173	OI174	OI175	OI176		OI178	01179		'/
							and the second se	FAST	OURNE OJ174	OJ175	OJ176	OJ177	oj1178	411		
						. //			422		1 Can fight		318-110			
East Sussex County Council C				Locations of Parking, Waiting, No Stopping,				2								
Order 2021 Amendment No * 202* AREA C Overview			and Loading Restrictions			SCALE		NTS								
			erview	AA000	AA000 Existing Tile Ref					06/01/	2025					
			AA000					Tile Ref: Overview Area C Revision: 2025								

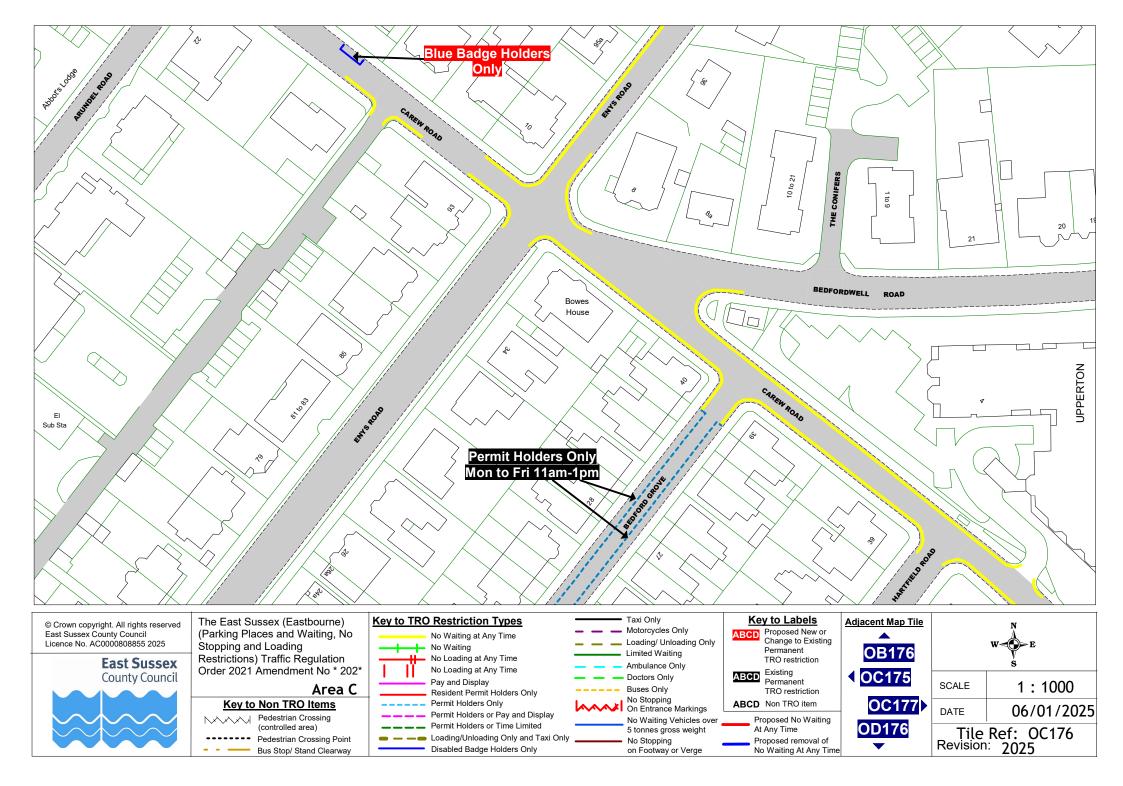


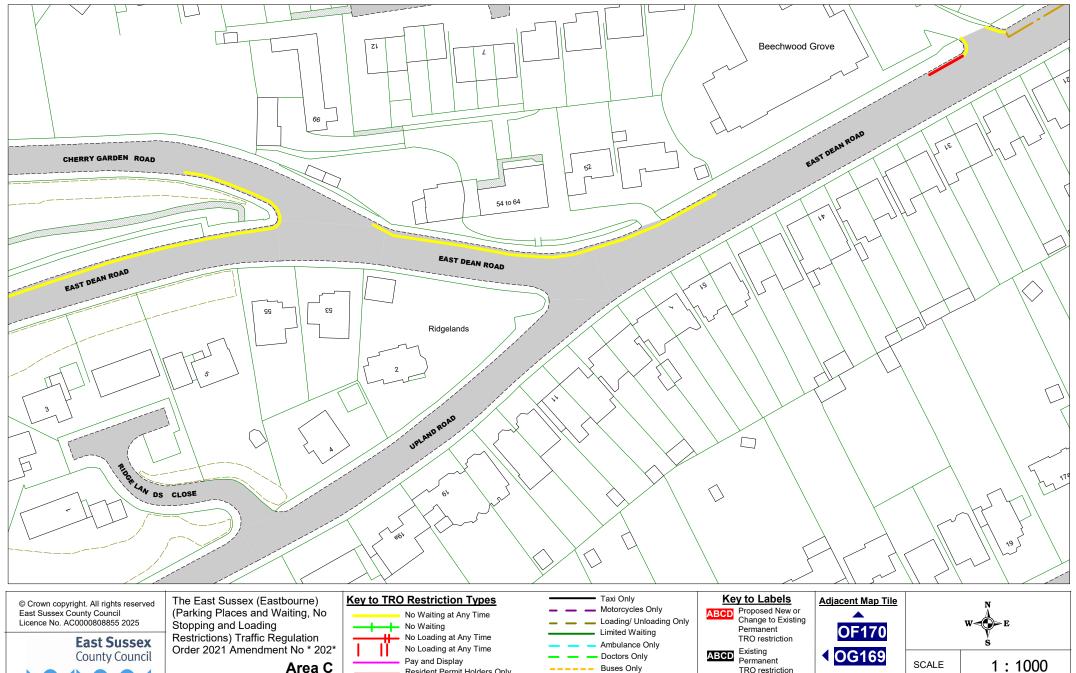












Key to Non TRO Items Pedestrian Crossing (controlled area)

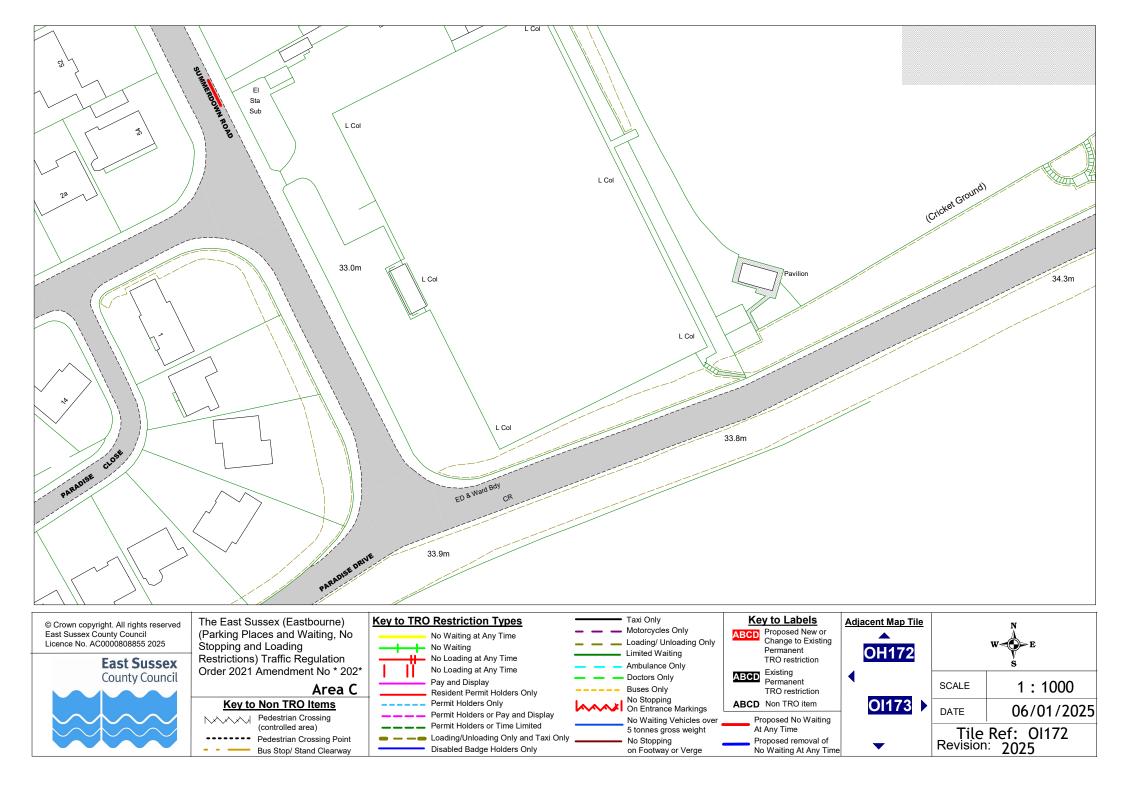
Pedestrian Crossing Point Bus Stop/ Stand Clearway

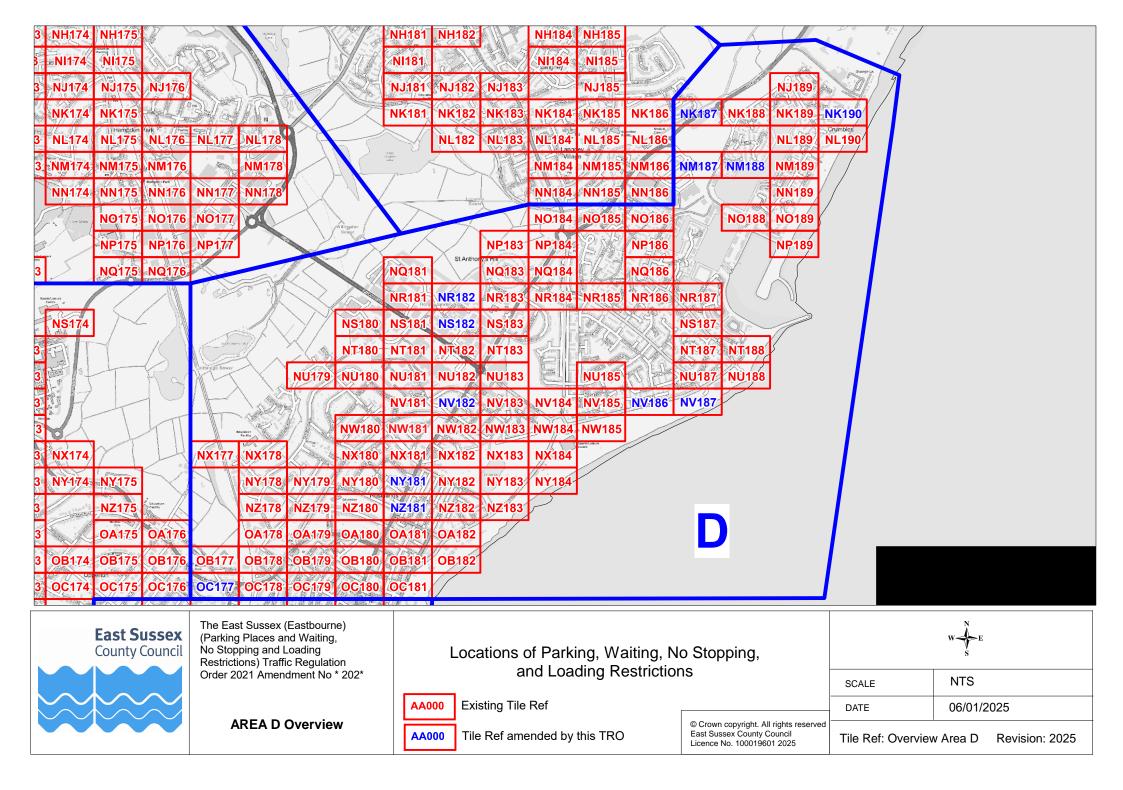
Pay and Display Resident Permit Holders Only Permit Holders Only Permit Holders or Pay and Display Permit Holders or Time Limited Loading/Unloading Only and Taxi Only Disabled Badge Holders Only

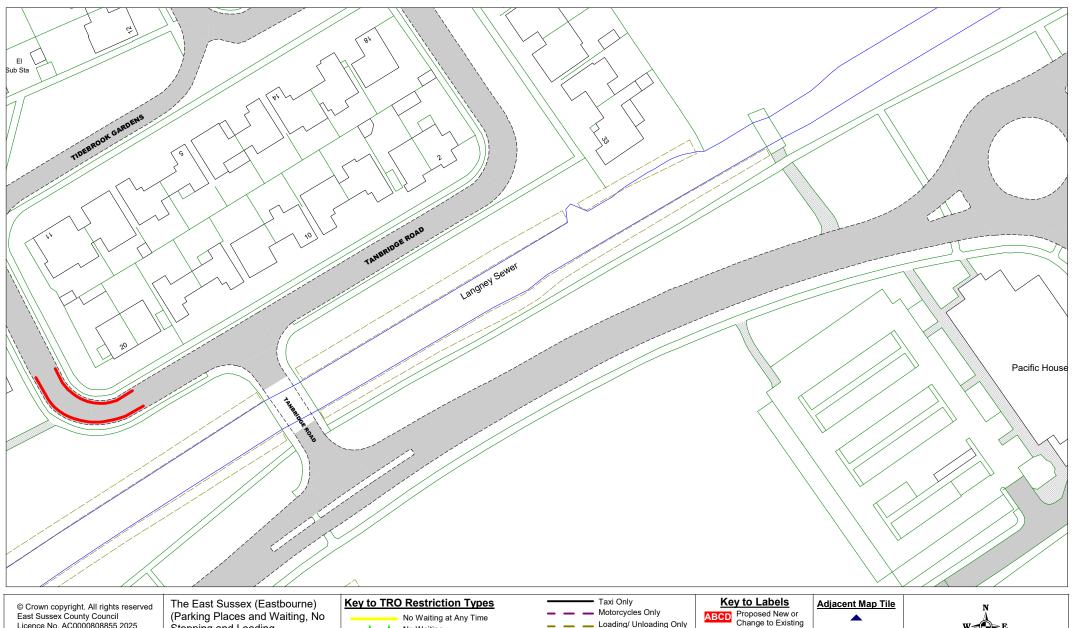
Buses Only No Stopping On Entrance Markings No Waiting Vehicles over 5 tonnes gross weight No Stopping on Footway or Verge

Key to Labels	Adjacent Map Tile
ABCD Proposed New or Change to Existing Permanent TRO restriction	OF170
ABCD Existing Permanent TRO restriction	 OG169 OG171
Proposed No Waiting	
At Any Time	
Proposed removal of	-
No Waiting At Any Time	

OF170					
OG169	SCALE	1:1000			
OG171	DATE 06/01/2025				
•	Tile Ref: OG170 Revision: 2025				







© Crown copyright. All rights reserved East Sussex County Council Licence No. AC0000808855 2025

> Restrictions) Traffic Regulation **East Sussex** Order 2021 Amendment No * 202* **County Council** Pedestrian Crossing (controlled area)

Stopping and Loading

Key to Non TRO Items

--- Pedestrian Crossing Point

Bus Stop/ Stand Clearway

Area D

(Parking Places and Waiting, No

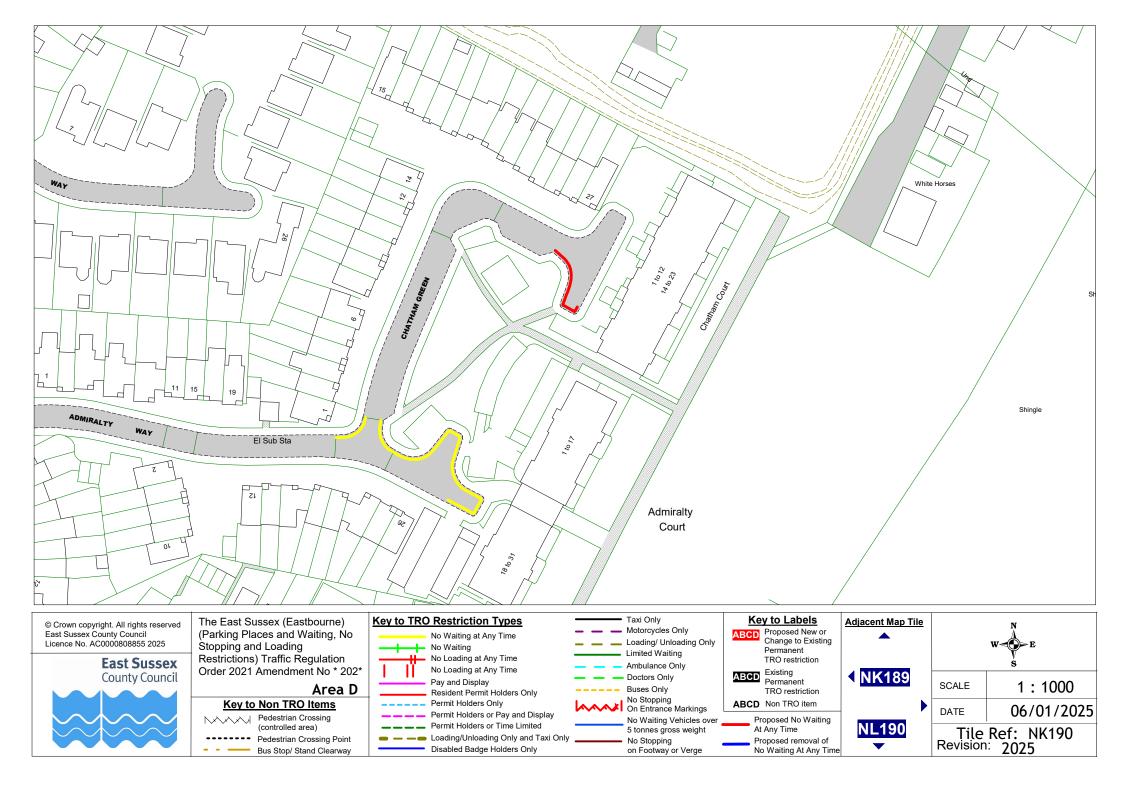


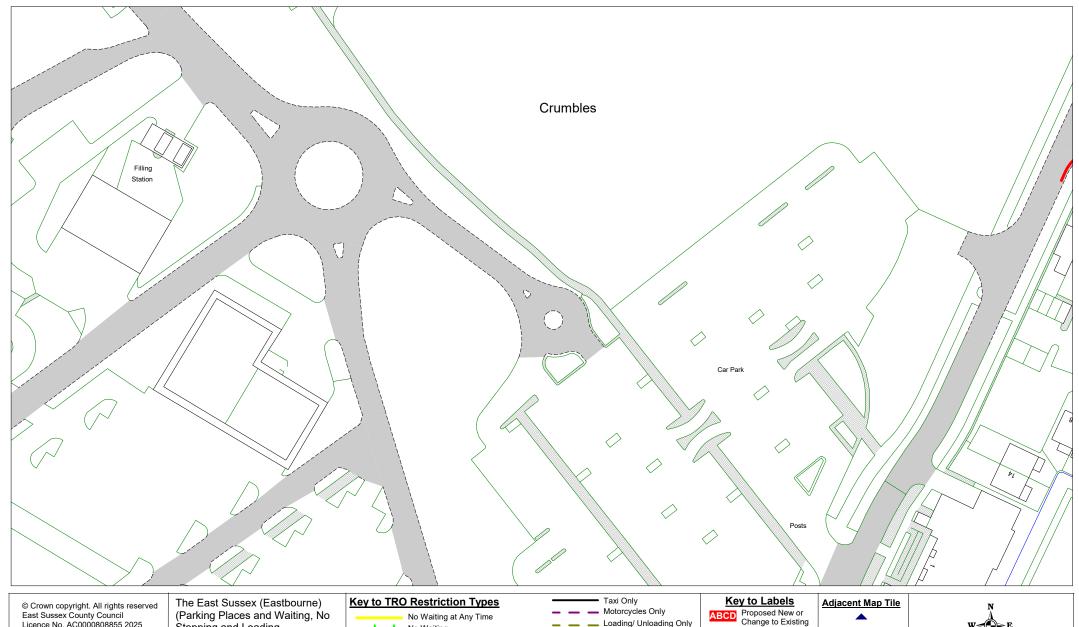
5 Permit Holders or Pay and Display Permit Holders or Time Limited - Loading/Unloading Only and Taxi Only Disabled Badge Holders Only

_ _ .

Taxi Only	Key to Labels
— Motorcycles Only	ABCD Proposed New
Loading/ Unloading Only	Change to Exis
Limited Waiting	Permanent TRO restriction
Ambulance Only	Estation a
 Doctors Only 	ABCD Existing Permanent
Buses Only	TRO restriction
No Stopping On Entrance Markings	ABCD Non TRO item
No Waiting Vehicles over	Proposed No Wai
5 tonnes gross weight	At Any Time
No Stopping	Proposed remova
on Footway or Verge	No Waiting At Any

	7			
Key to Labels Proposed New or Change to Existing Permanent TRO restriction	Adjacent Map Tile			
ED Existing Permanent TRO restriction	▲ NK186	SCALE	1:1000	
CD Non TRO item Proposed No Waiting	NK188	DATE	06/01/2025	
At Any Time Proposed removal of No Waiting At Any Time	•	Tile Revision	Ref: NK187 2025	





© Crown copyright. All rights reserved East Sussex County Council Licence No. AC0000808855 2025

> **East Sussex County Council**

(Parking Places and Waiting, No Stopping and Loading Restrictions) Traffic Regulation

Order 2021 Amendment No * 202* Area D

Key to Non TRO Items

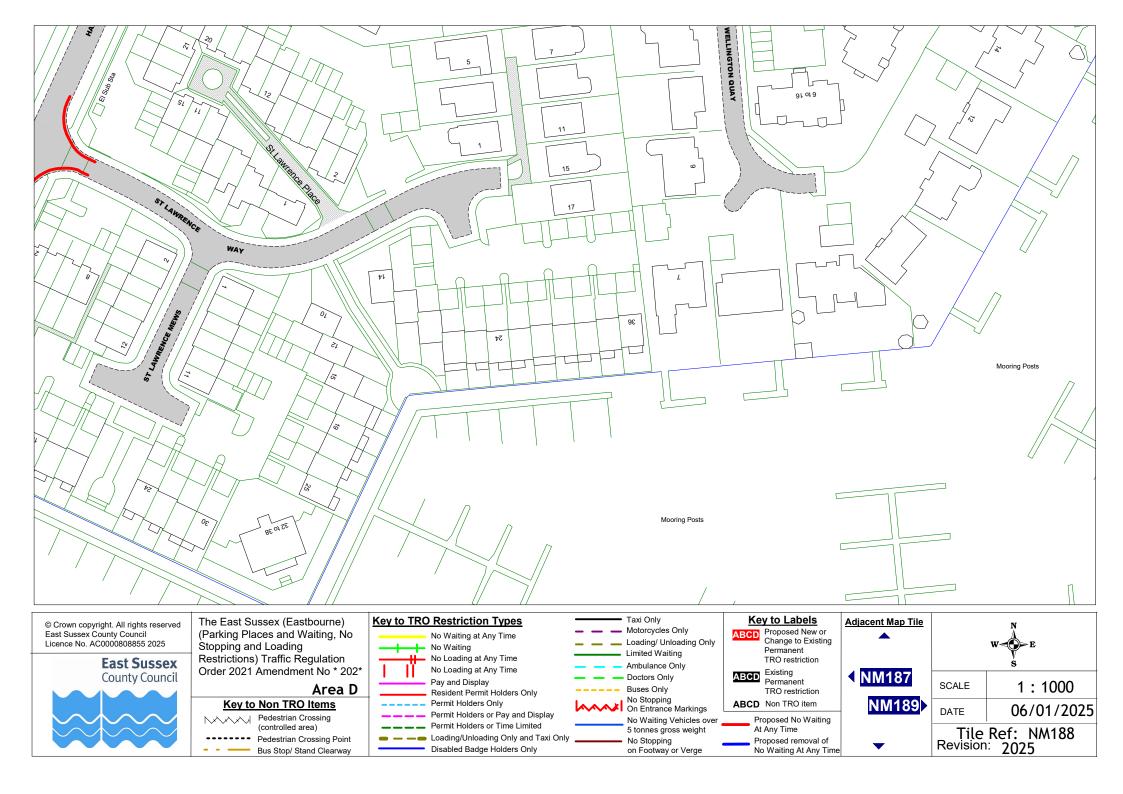
Pedestrian Crossing (controlled area) Pedestrian Crossing Point Bus Stop/ Stand Clearway

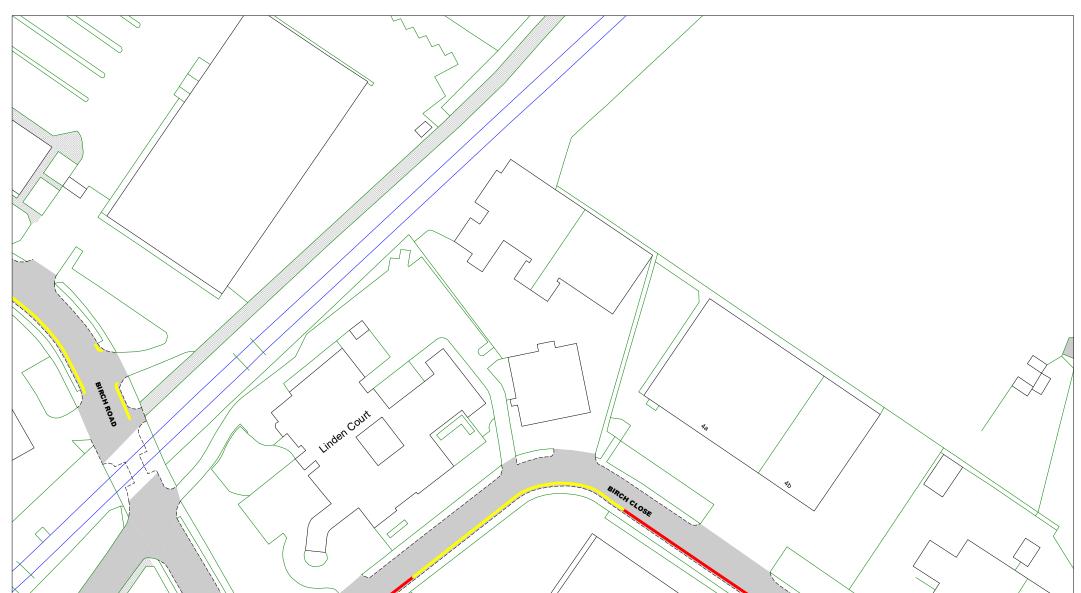
No Waiting at Any Time No Waiting No Loading at Any Time No Loading at Any Time Pay and Display Resident Permit Holders Only Permit Holders Only Permit Holders or Pay and Display Permit Holders or Time Limited - Loading/Unloading Only and Taxi Only

Disabled Badge Holders Only

• Taxi Only	Key to Labels
Motorcycles Only	ABCD Proposed New of
Loading/ Unloading Only	Change to Exist
Limited Waiting	Permanent TRO restriction
Ambulance Only	Eviating
 Doctors Only 	ABCD Permanent
Buses Only	TRO restriction
No Stopping On Entrance Markings	ABCD Non TRO item
No Waiting Vehicles over	Proposed No Waiti
5 tonnes gross weight	At Any Time
 No Stopping 	Proposed removal
on Footway or Verge	No Waiting At Any

Ke	y to Labels	Adjacent Map Tile		N
ABCD	Proposed New or Change to Existing Permanent TRO restriction			W - E
ABCD	Existing Permanent TRO restriction	▲ NM186	SCALE	1:1000
ABCD	Non TRO item	NM188	DATE	06/01/2025
At Pr	Any Time oposed removal of Waiting At Any Time	-	Tile Revision	Ref: NM187





© Crown copyright. All rights reserved
East Sussex County Council
Licence No. AC0000808855 2025

East Sussex County Council

(Parking Places and Waiting, No Stopping and Loading Restrictions) Traffic Regulation Order 2021 Amendment No * 202* Area D

The East Sussex (Eastbourne)

Key to Non TRO Items

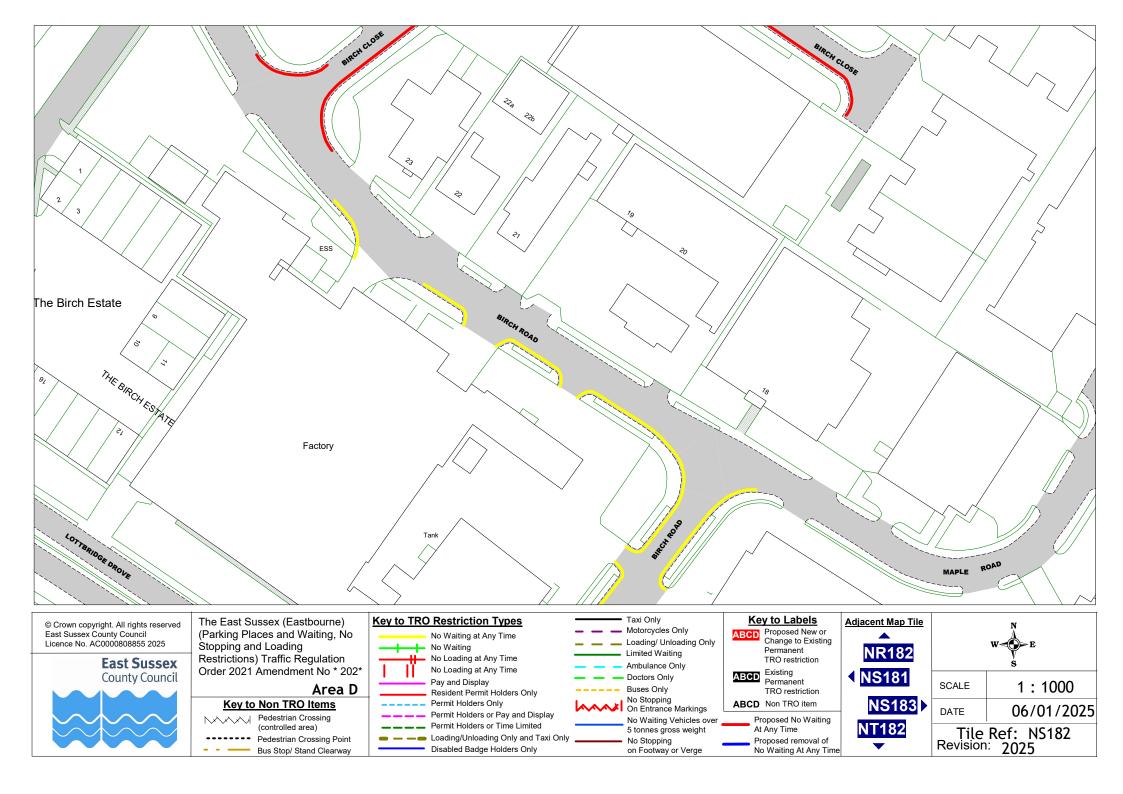
Pedestrian Crossing (controlled area) Pedestrian Crossing Point Bus Stop/ Stand Clearway

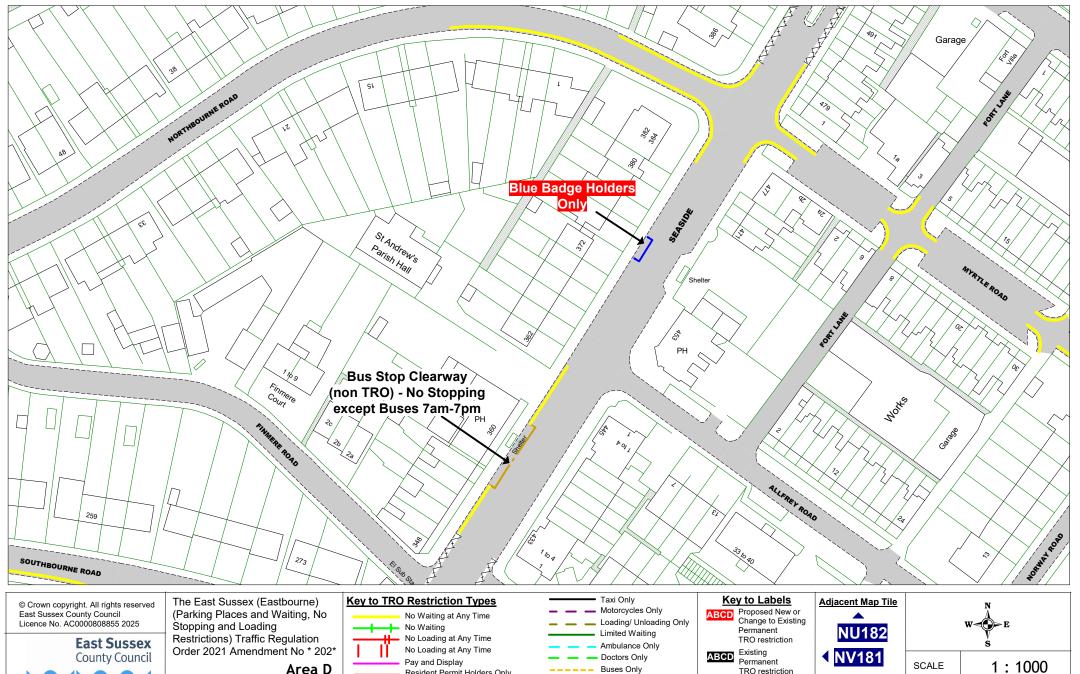
Key to TRO Restriction Types

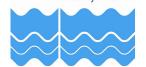




		/	
Key to Labels ABCD Proposed New or Change to Existing Permanent TRO restriction	Adjacent Map Tile		W S E
ABCD Existing Permanent TRO restriction	NR181	SCALE	1:1000
ABCD Non TRO item Proposed No Waiting	NR183	DATE	06/01/2025
At Any Time Proposed removal of No Waiting At Any Time	NS182	Tile Revision	Ref: NR182







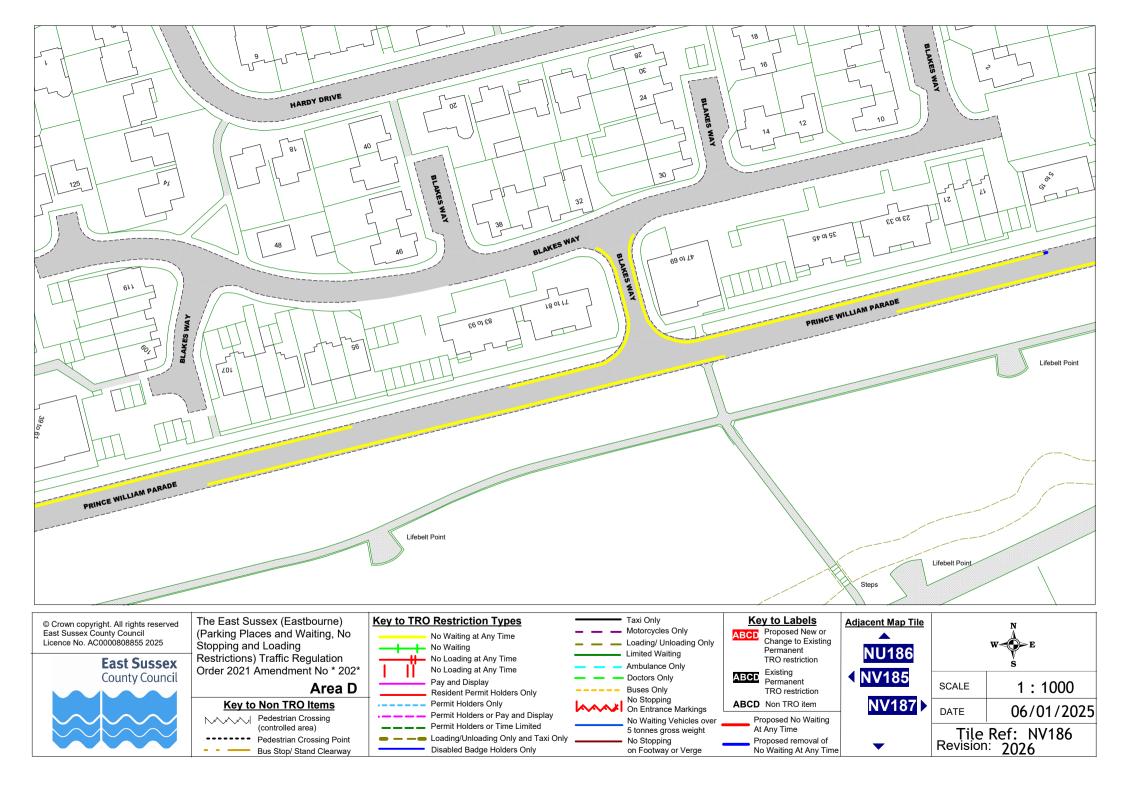
Area D

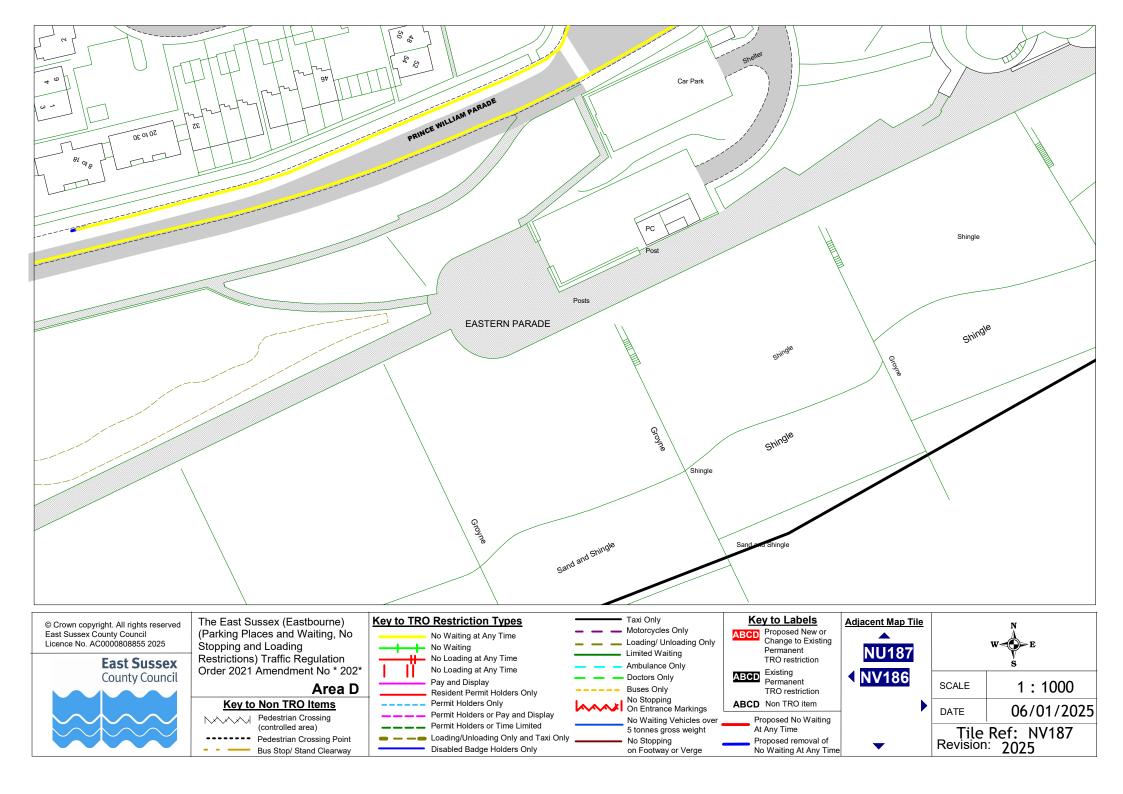






Key to Labels	Adjacent Map Tile		N
Proposed New or Change to Existing Permanent TRO restriction	NU182	W E	
Existing Permanent TRO restriction	NV181	SCALE	1:1000
CD Non TRO item Proposed No Waiting	NV183	DATE	06/01/2025
At Any Time Proposed removal of No Waiting At Any Time	NW182	Tile Revision	Ref: NV182 2025







© Crown copyright. All rights reserved East Sussex County Council Licence No. AC0000808855 2025

> Restrictions) Traffic Regulation **East Sussex** Order 2021 Amendment No * 202* **County Council** Pedestrian Crossing

The East Sussex (Eastbourne)

Stopping and Loading

- - -

(Parking Places and Waiting, No

Key to Non TRO Items

•••••• Pedestrian Crossing Point

(controlled area)

Bus Stop/ Stand Clearway

Area D

Key to TRO Restriction Types

- No Waiting at Any Time No Waiting No Loading at Any Time No Loading at Any Time Pay and Display Resident Permit Holders Only ---- Permit Holders Only Permit Holders or Pay and Display Permit Holders or Time Limited Loading/Unloading Only and Taxi Only Disabled Badge Holders Only
- Taxi Only Motorcycles O Loading/ Unic Limited Waitin Ambulance O Doctors Only Buses Only No Stopping On Entrance No Waiting V 5 tonnes gros No Stopping on Footway or

	Key to Labels			
Only oading Only ng Only	ABCD Proposed New or Change to Existing Permanent TRO restriction			
niiy	ABCD Existing Permanent TRO restriction			
Markings	ABCD Non TRO item			
ehicles over	Proposed No Waiting At Any Time			
or Verge	Proposed removal of No Waiting At Any Time			

Adjacent Map Tile	W E S				
▲ NY180	SCALE	1:1000			
NY182	DATE	06/01/2025			
NZ181	Tile Ref: NY181 Revision: 2025				



© Crown copyright. All rights reserved East Sussex County Council Licence No. AC0000808855 2025

> **East Sussex County Council**

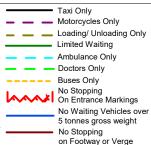
The East Sussex (Eastbourne) (Parking Places and Waiting, No Stopping and Loading **Restrictions) Traffic Regulation** Order 2021 Amendment No * 202*

Area D Key to Non TRO Items

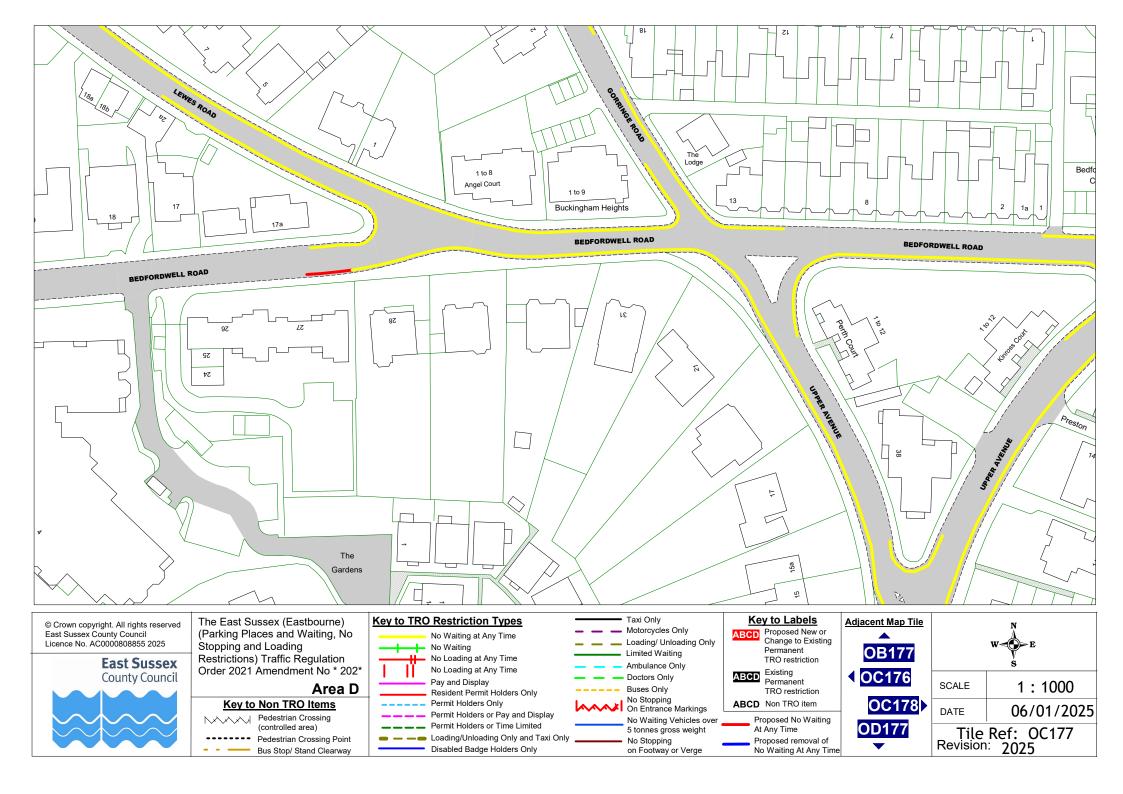


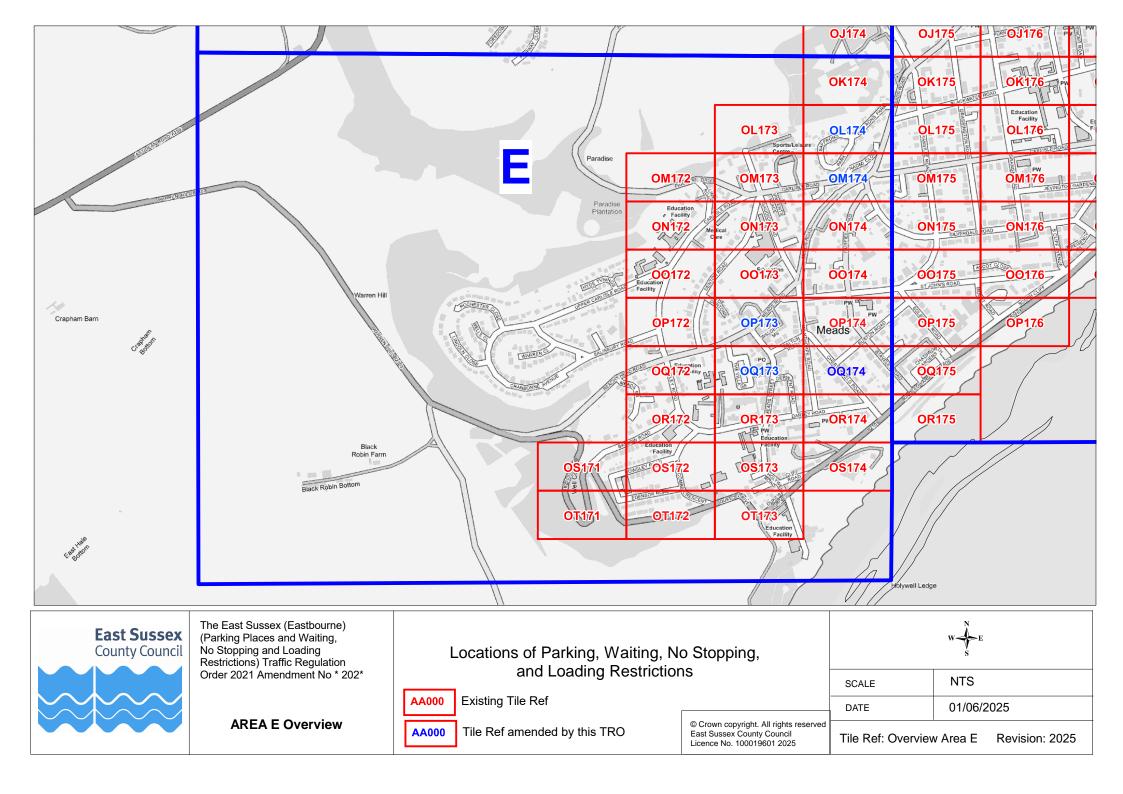
Key to TRO Restriction Types

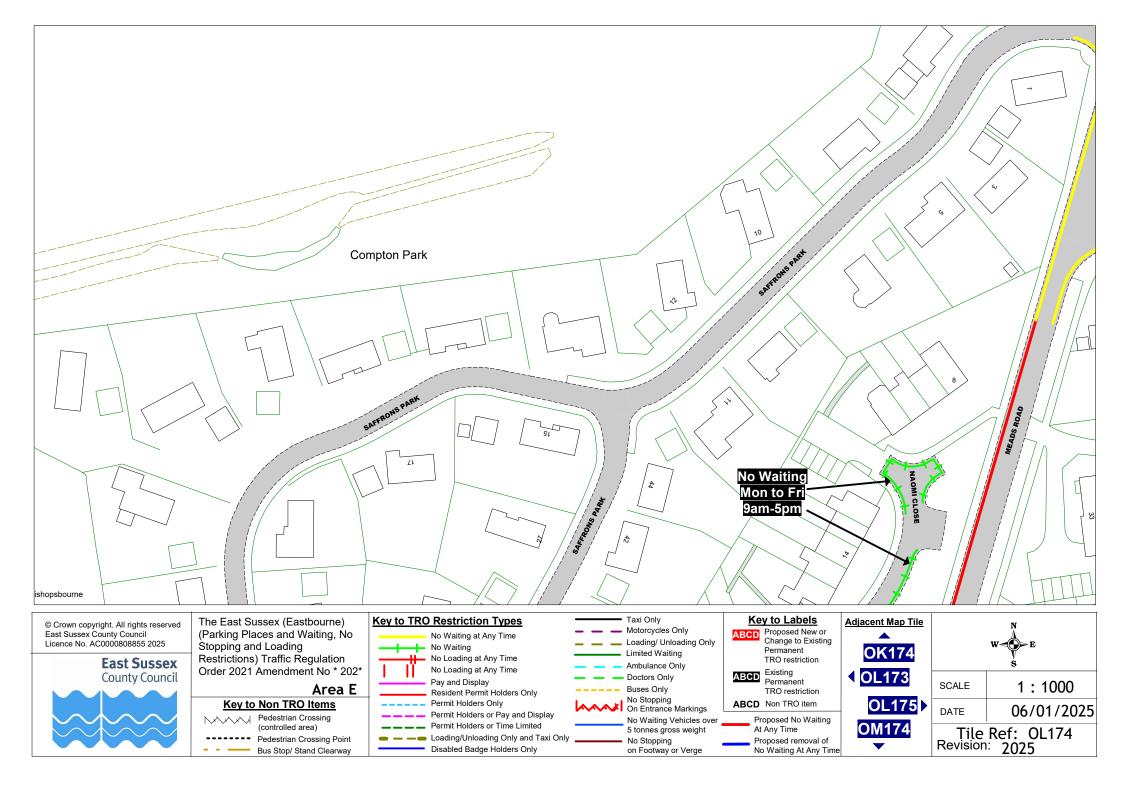


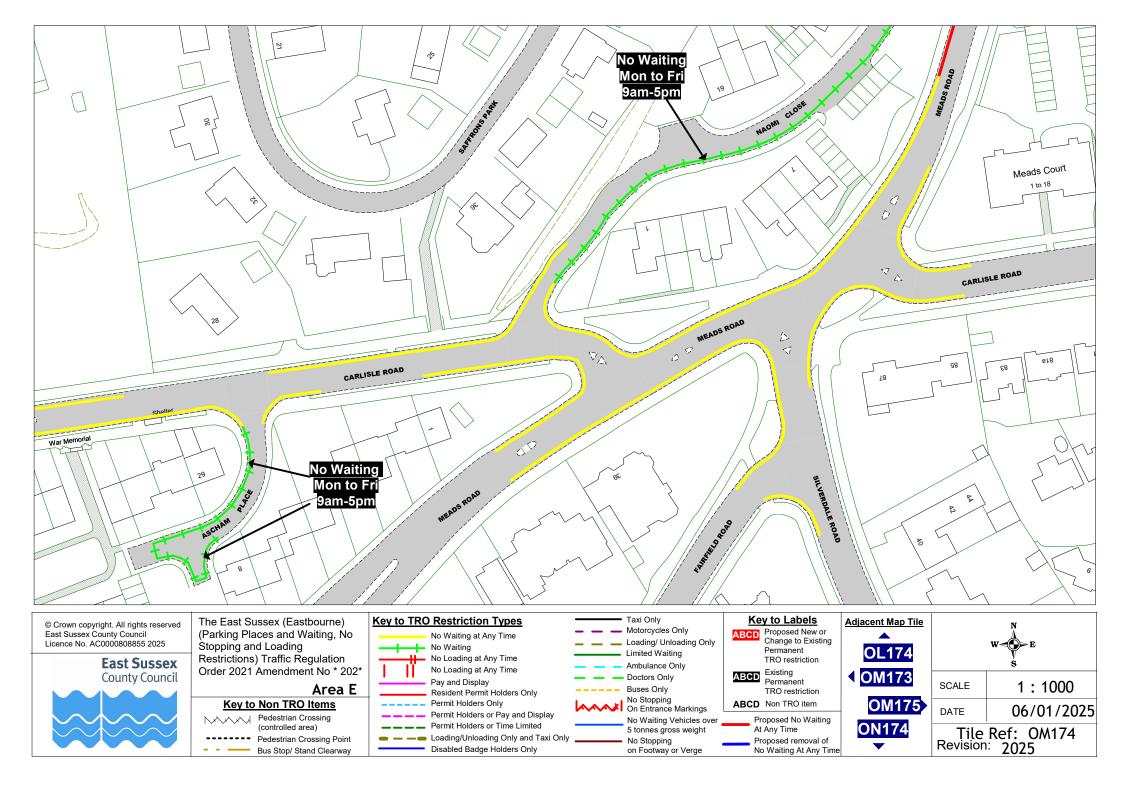


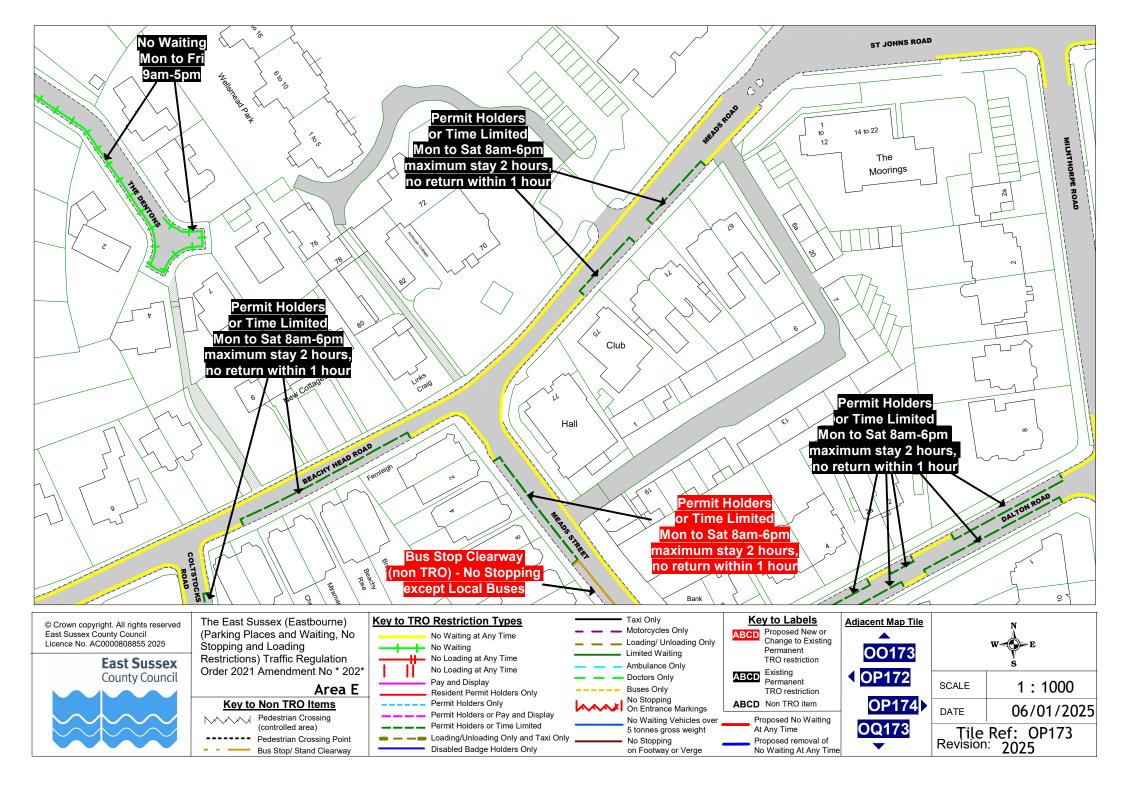
ABCD Proposed New or Change to Existing Permanent	Adjacent Map Tile		W C E
TRO restriction	IN T I O I		V S
ABCD Existing Permanent TRO restriction	▲ NZ180	SCALE	1:1000
ABCD Non TRO item	NZ182 🕨	DATE	06/01/2025
Proposed No Waiting			
At Any Time	OA181	Tile	Ref: NZ181
Proposed removal of No Waiting At Any Time	•	Revision	2025

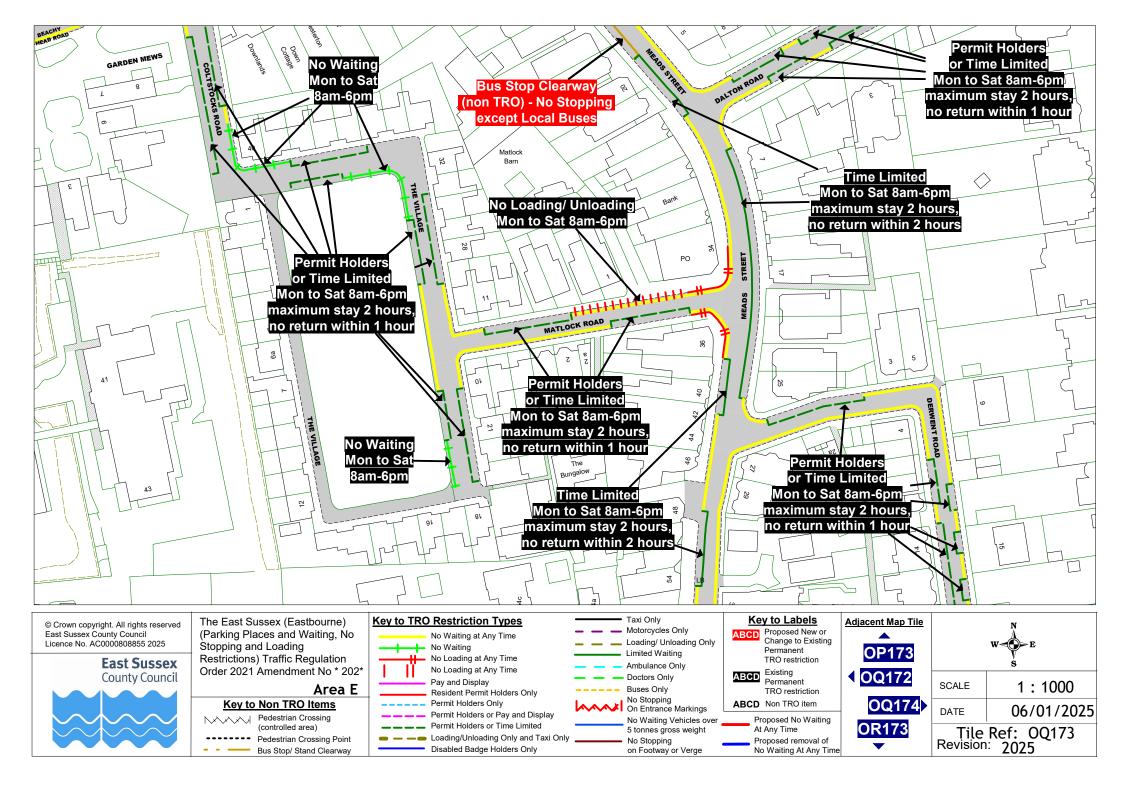


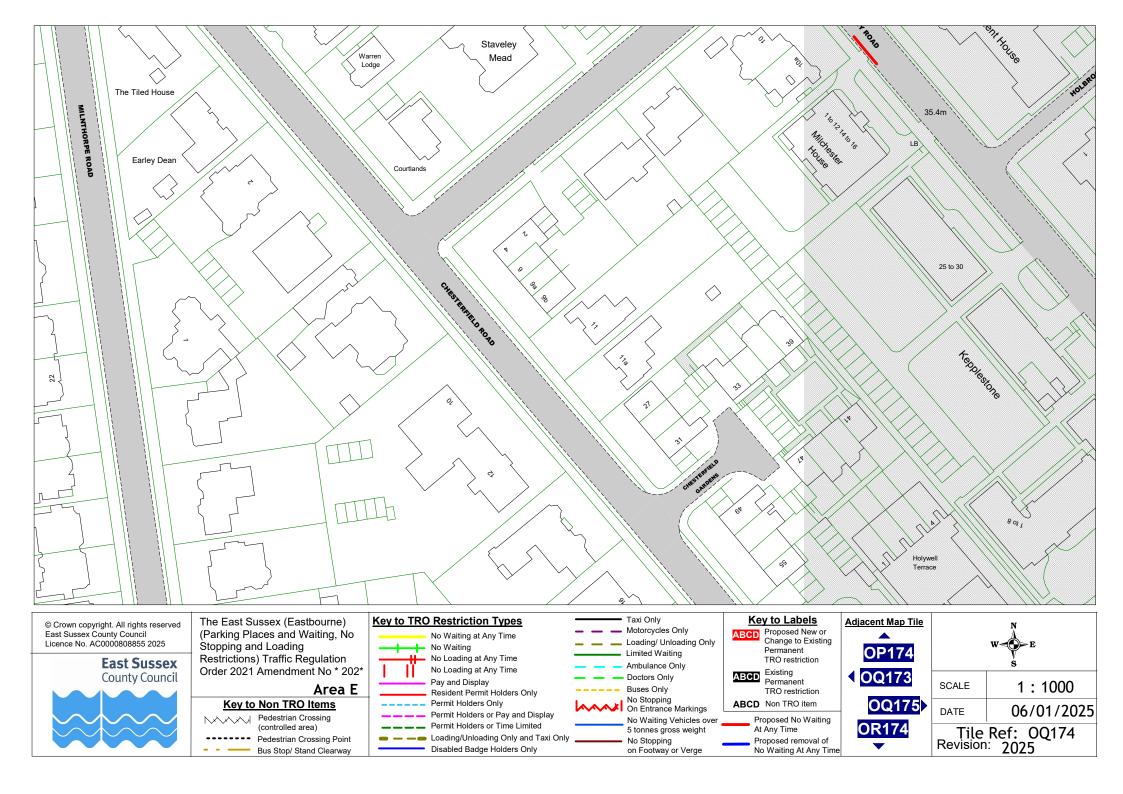












OC170	OC171	OC172		0C174	OC175	OC176	0C177	OC178	OC179	OC180	OC181	
OD170	OD171	OD172	OD173	OD174	OD175	OD176	OD177	OD178	OD179	OD180	OD181	
OE170	0E171	0E172	調	OE174	OE175	OE176	OE177	OE178	OE179	OE180	OE181	
OF170	OF171-	OF172	OF173	OF174	OF175	OF176	OF177	OF178	OF179	OE180		
OG170	OG171	OG172	OG173	OG174	OG175	OG176	OG177	OG178	0G179	OG180		
THE R.	OH171	*OH172 ^{ing}	OH173	OH174	OH175	OH176	OH177	OH178	OH179	ОН180		
L. U			OI173 FAST	OI174	OI175	01176	01177	OI1,78	01179			
	a series and a series of the s			OJ174	OJ175	0J176	OJ177	n Hospital OJ178	OJ179			
				OK174	OK175	OK176	OK177	OK178		_/		
-			OL173	OL174	OL175	Education Facility OL.1-7-6	OL177	OL178		C/		
	Paradise	OM172	OM173	OM174	OM175	OM176	OM177	OM17.8				
	Paradise Plantation	Education Pasility ON172	ON173	ON174	ON175	ON176	ON177	\sum				
		OO172	00173	00174	00175	00176	00177					
		OP172	OP173	OP174	OP175	OP176	Д(
transferrer		OQ172	0Q173		OQ175		V					
		OR172	OR173	OR174	OR175							
		Facility	HIM C	MA	<u>}</u>							



East Sussex County Council No Stopping and Loading Restrictions) Traffic Regulation Order 2021 Amendment No * 202*

AREA TC Overview

AA000 Existing Tile Ref

AA000 Tile Ref amended by this TRO

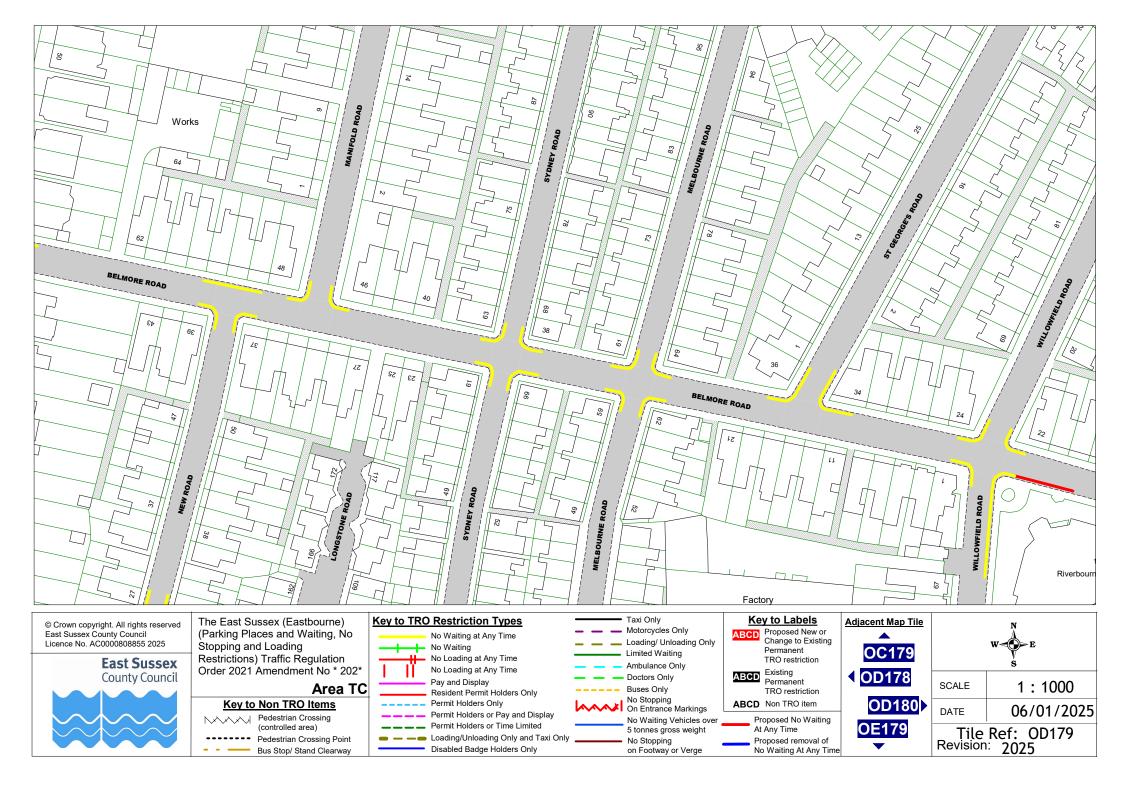
Locations of Parking, Waiting, No Stopping, and Loading Restrictions

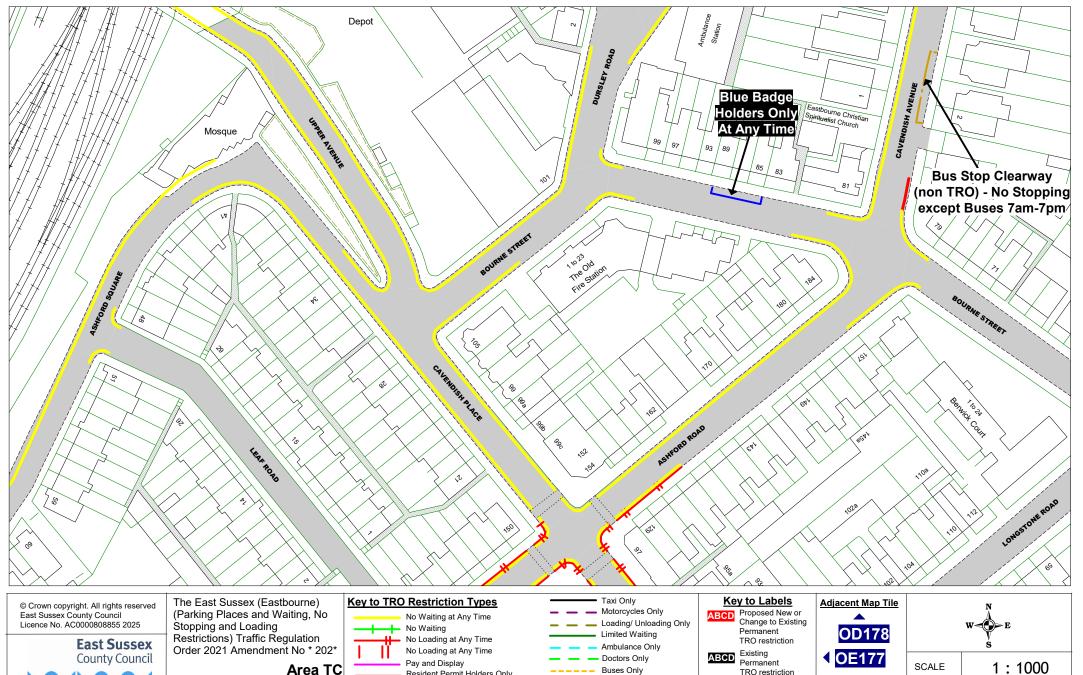
NTS

06/01/2025

SCALE

DATE





Key to Non TRO Items Pedestrian Crossing . ~ J

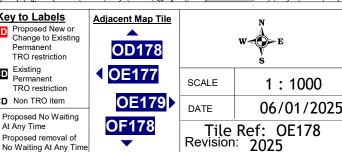
(controlled area) Pedestrian Crossing Point Bus Stop/ Stand Clearway

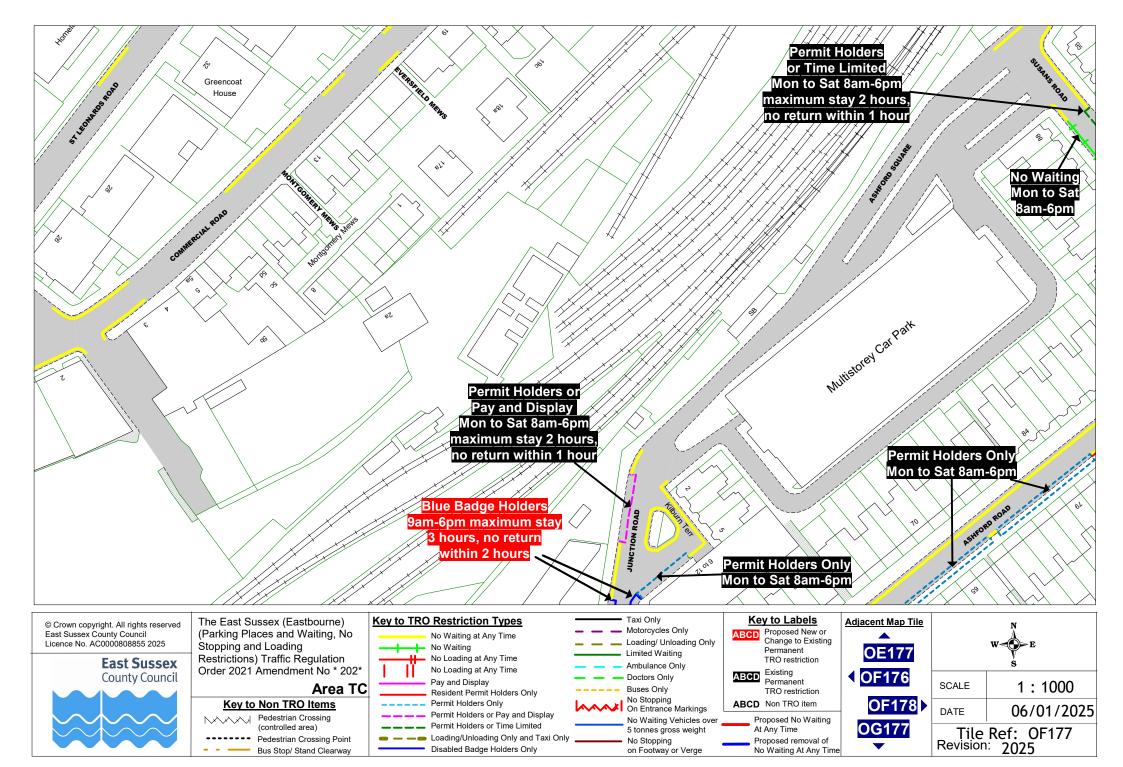


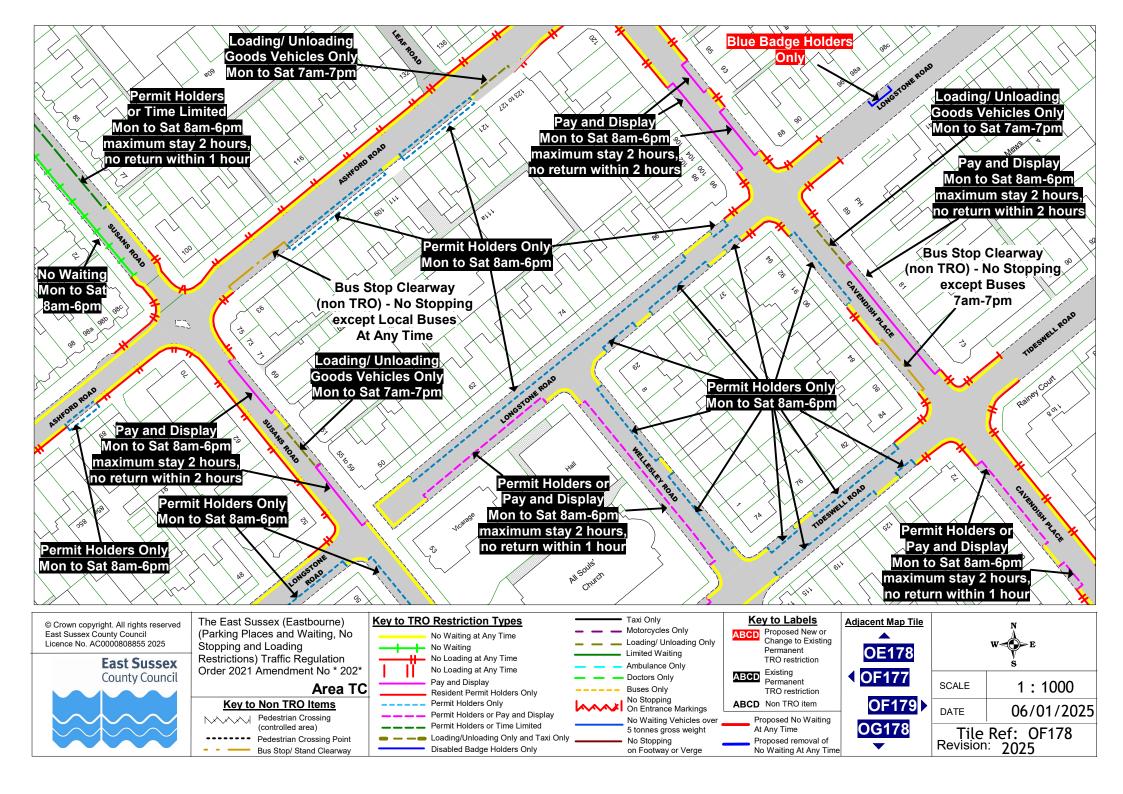


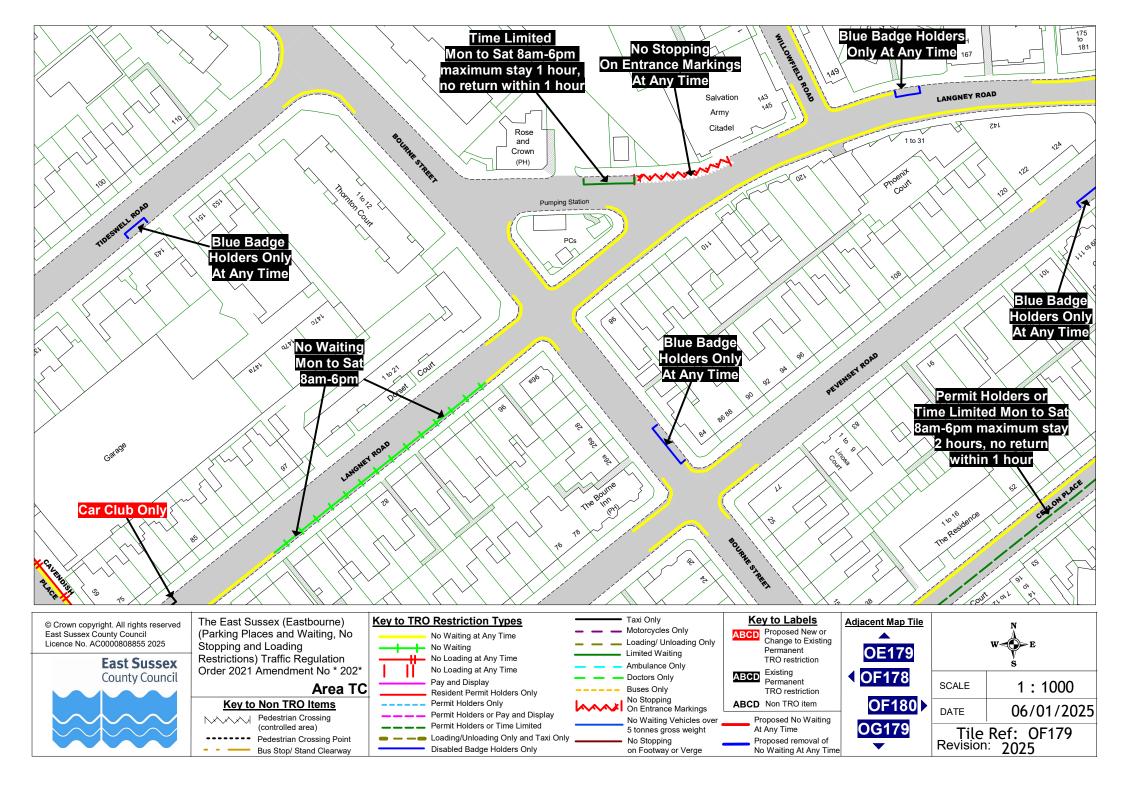
ABCD Non TRO item

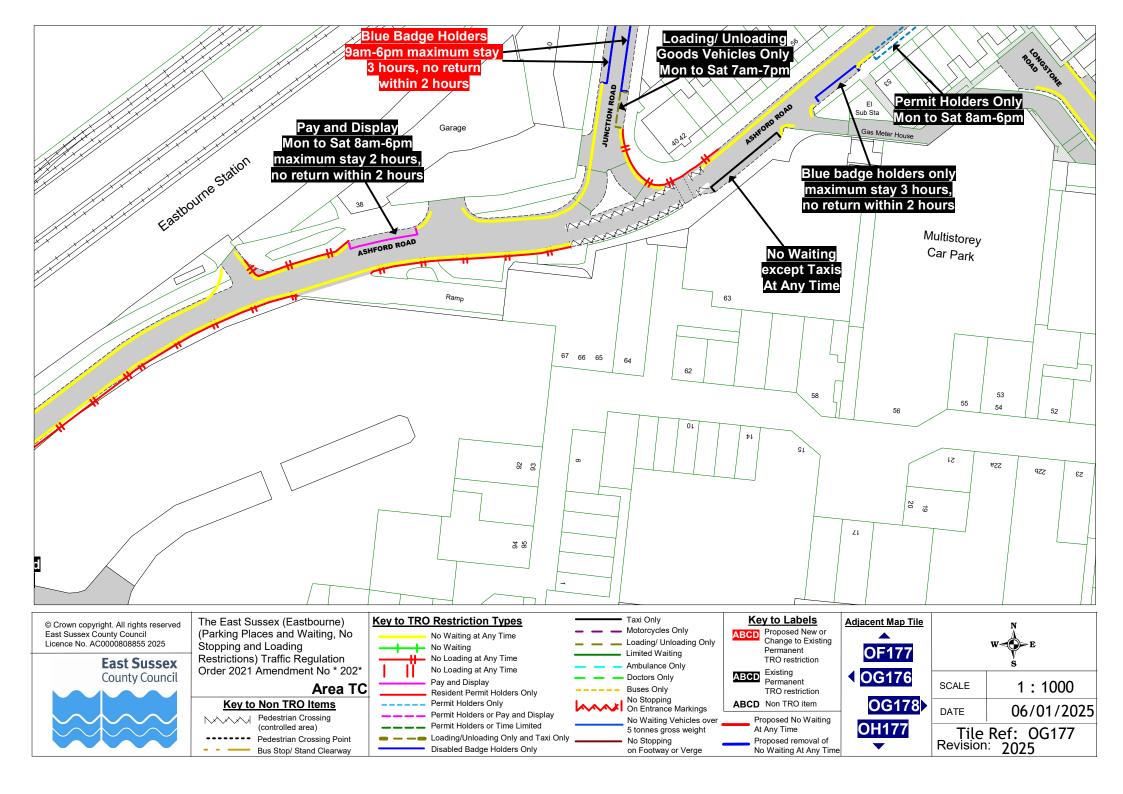
At Any Time

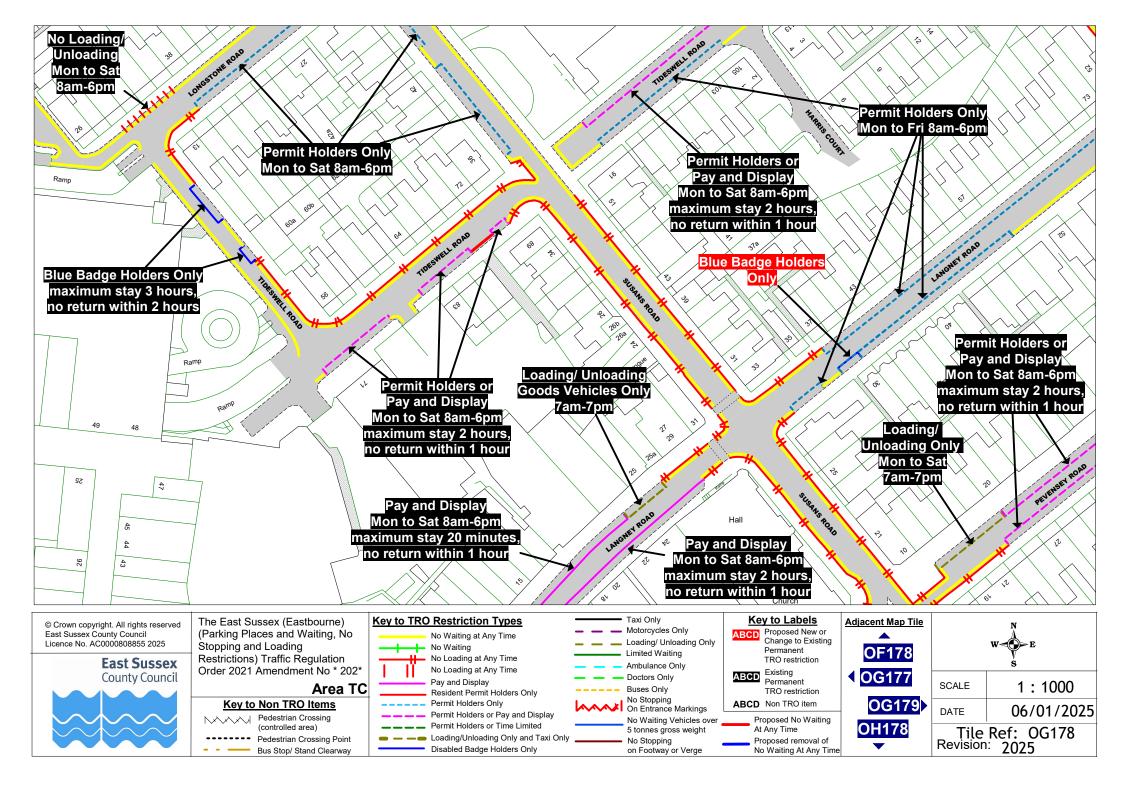


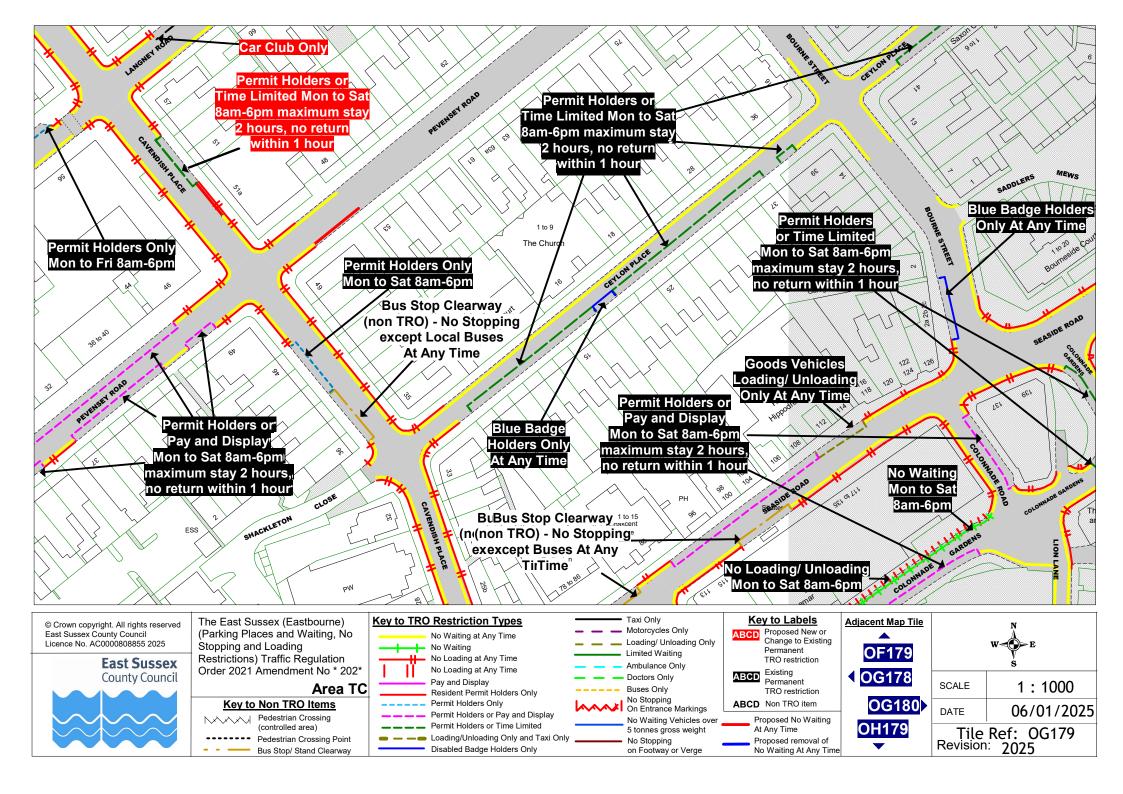


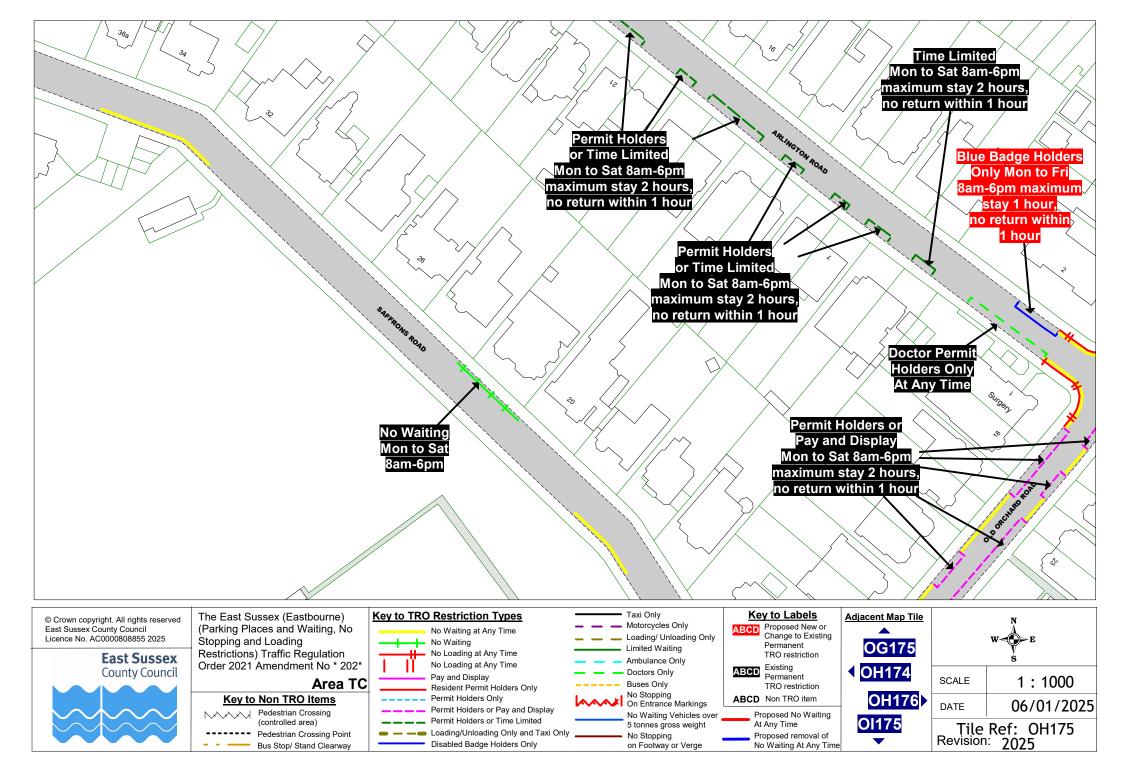


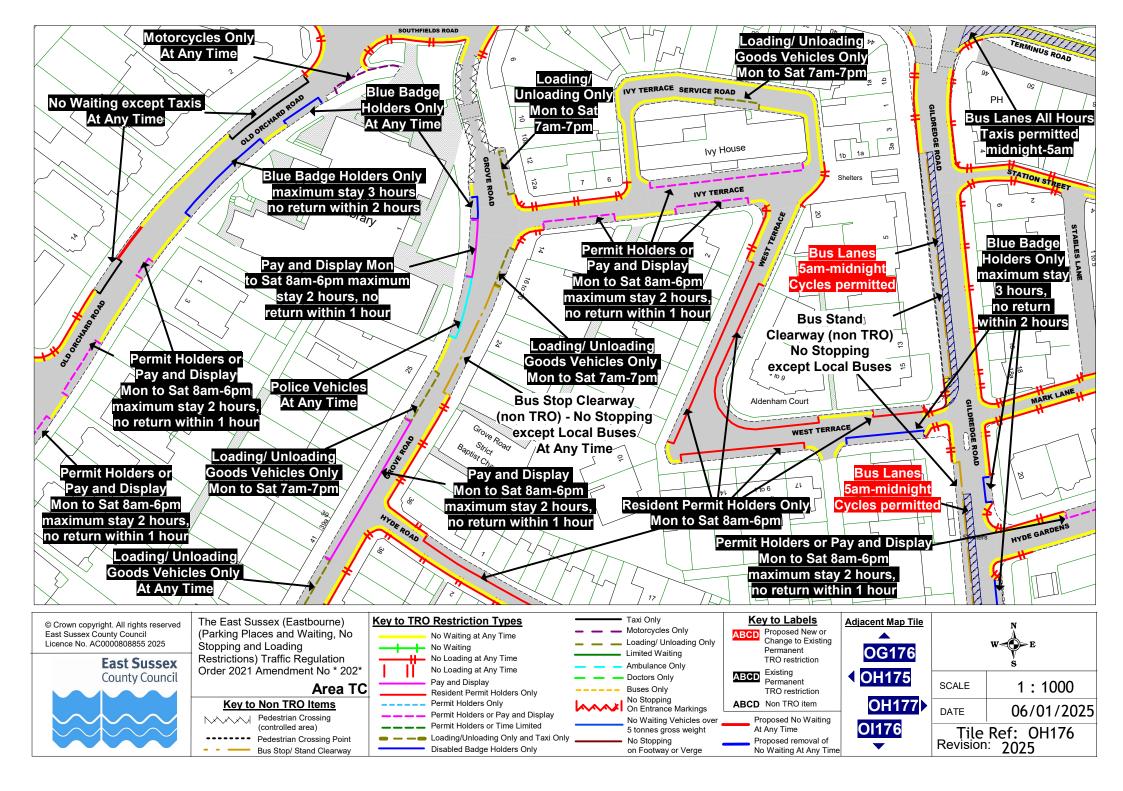


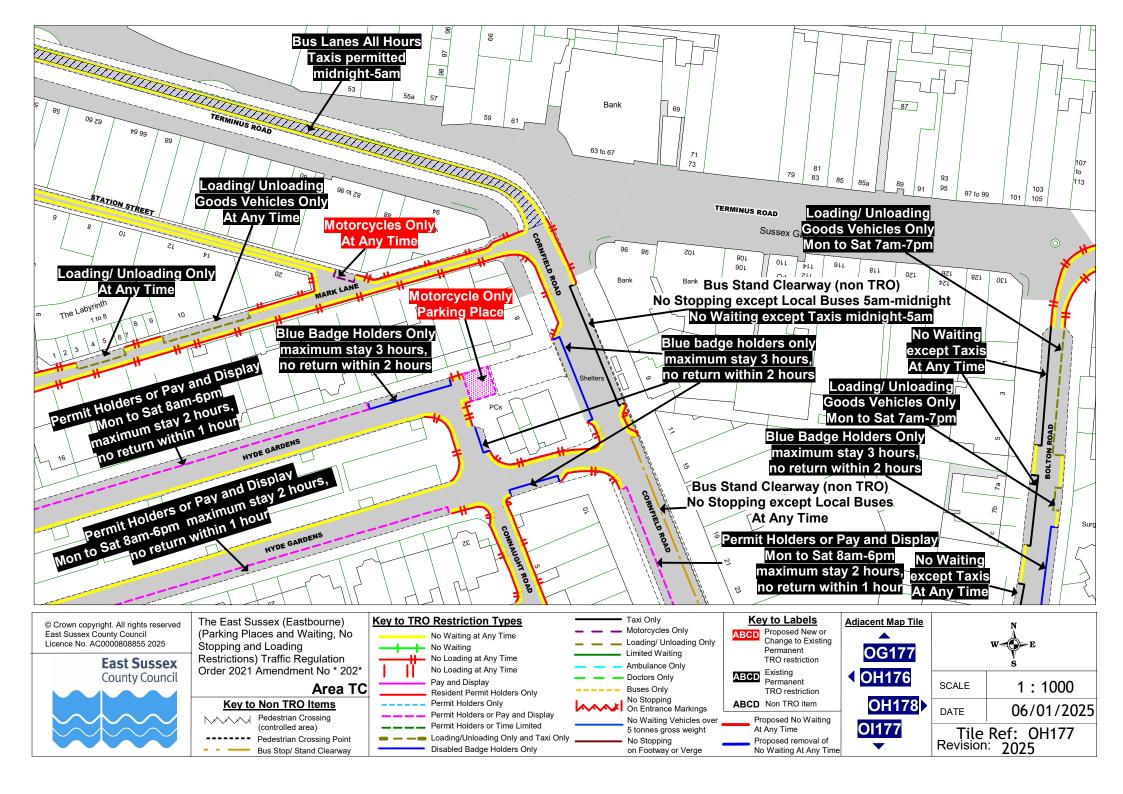


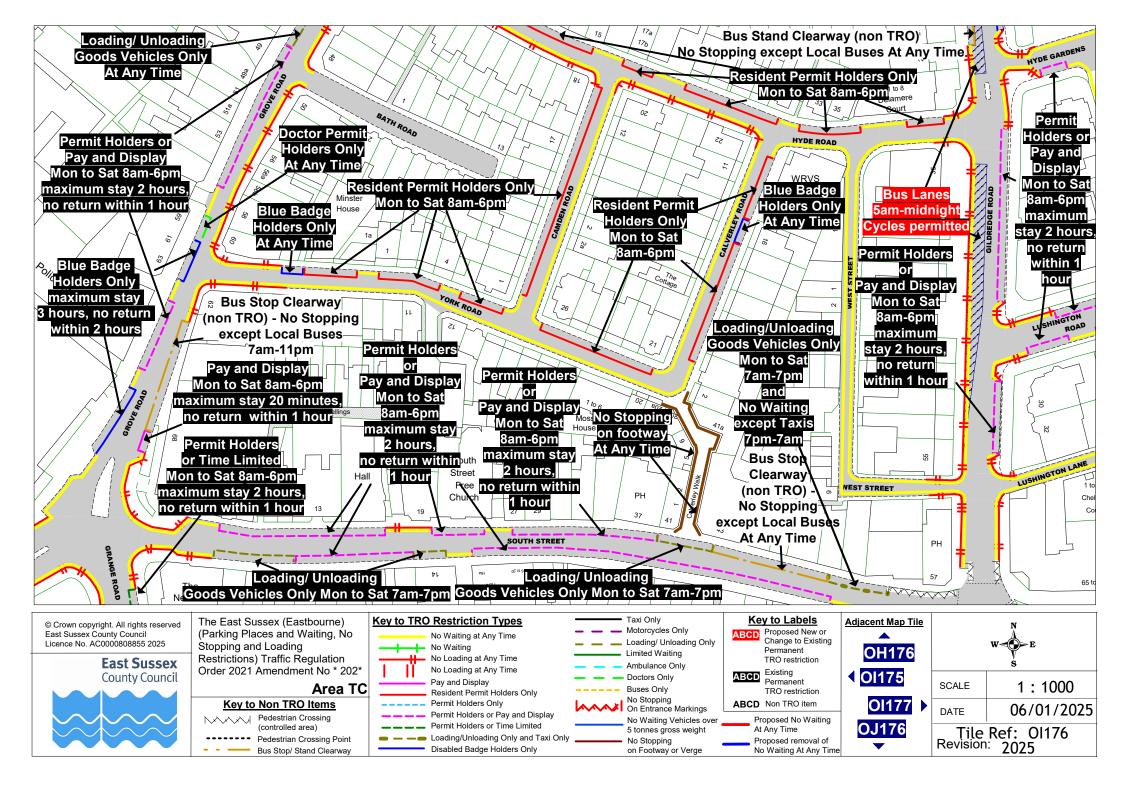


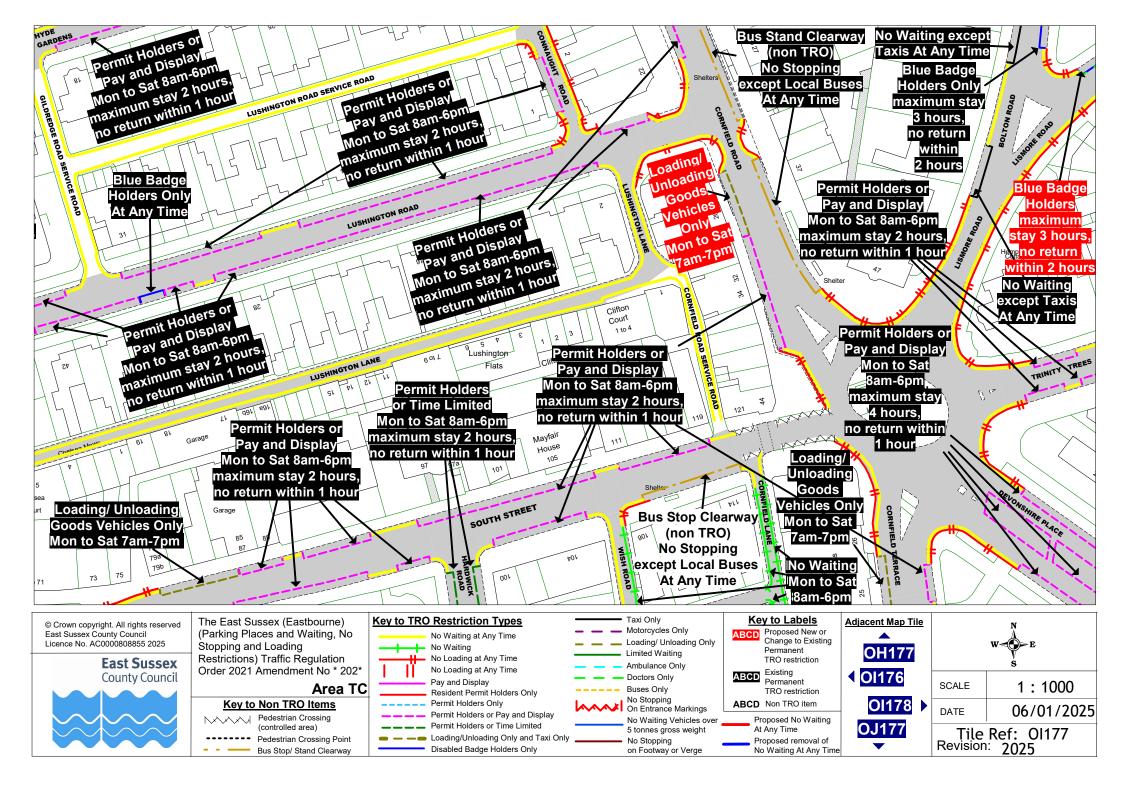


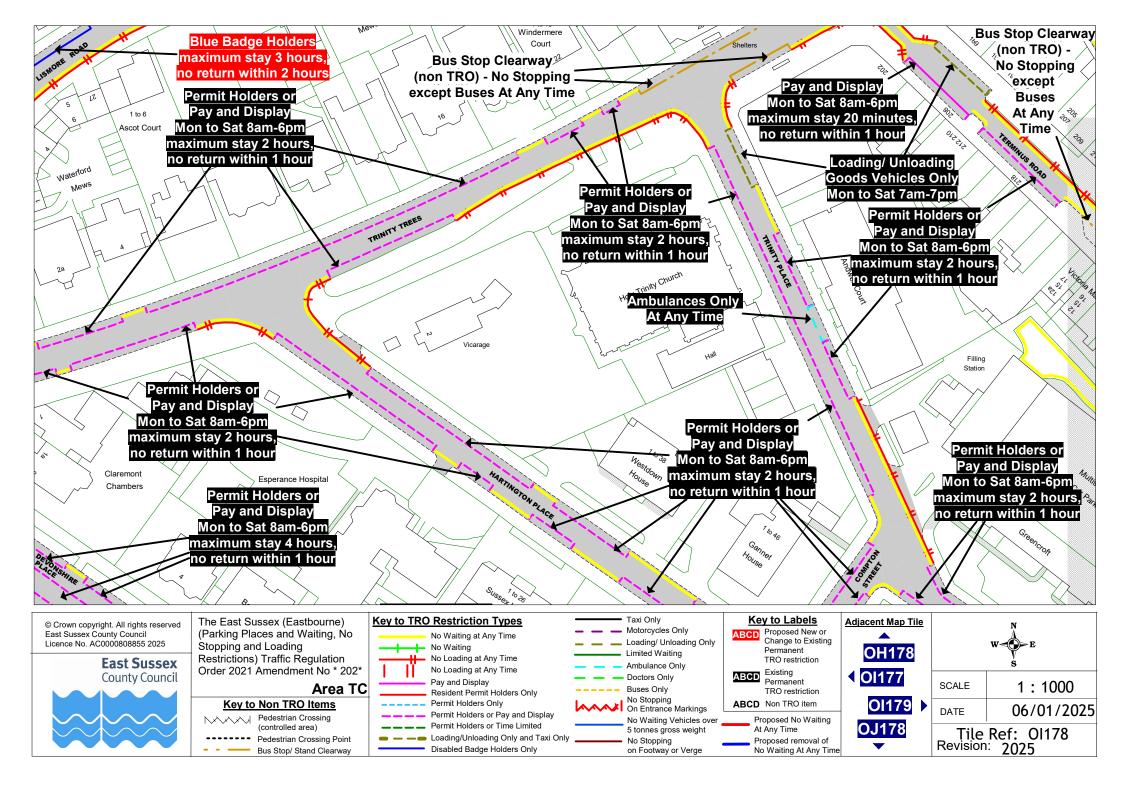


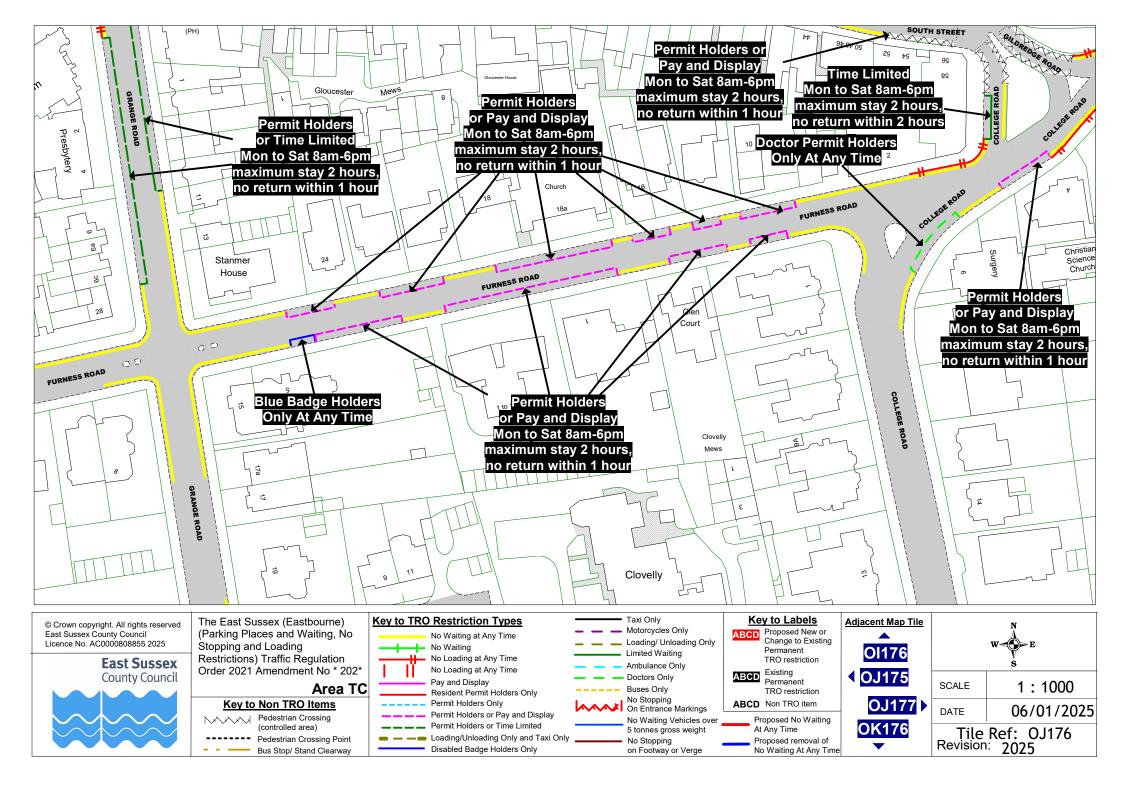


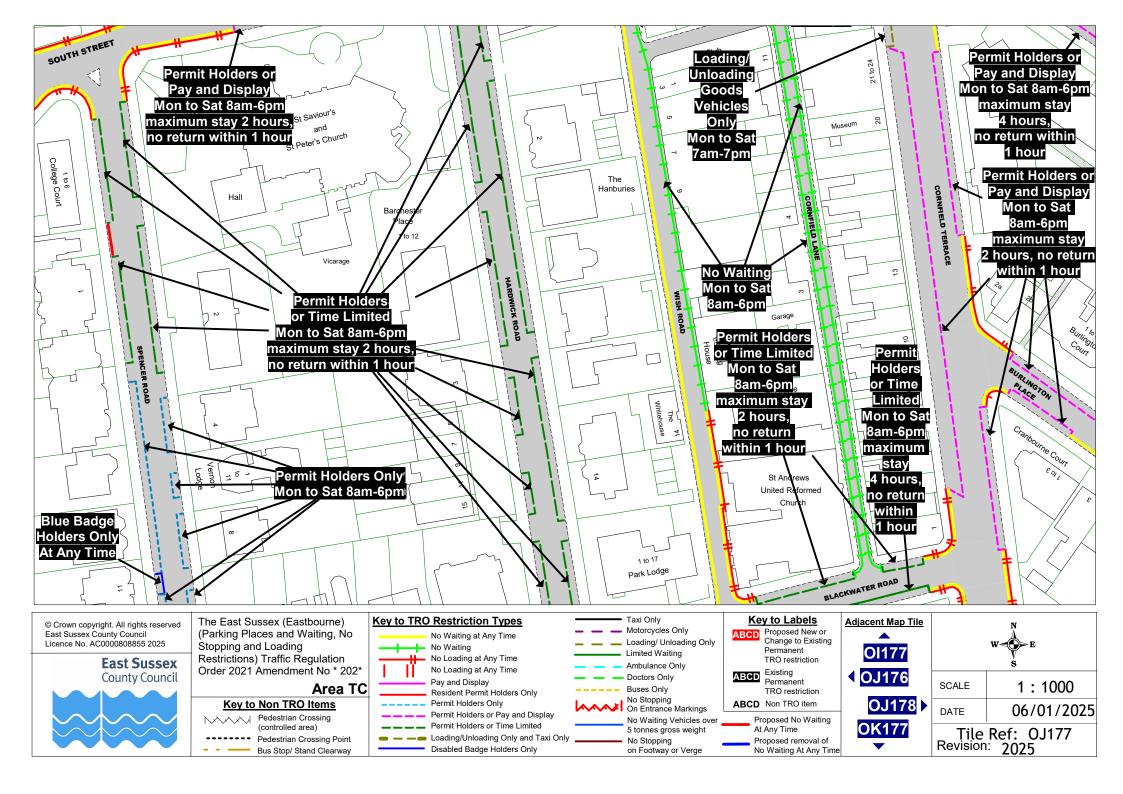


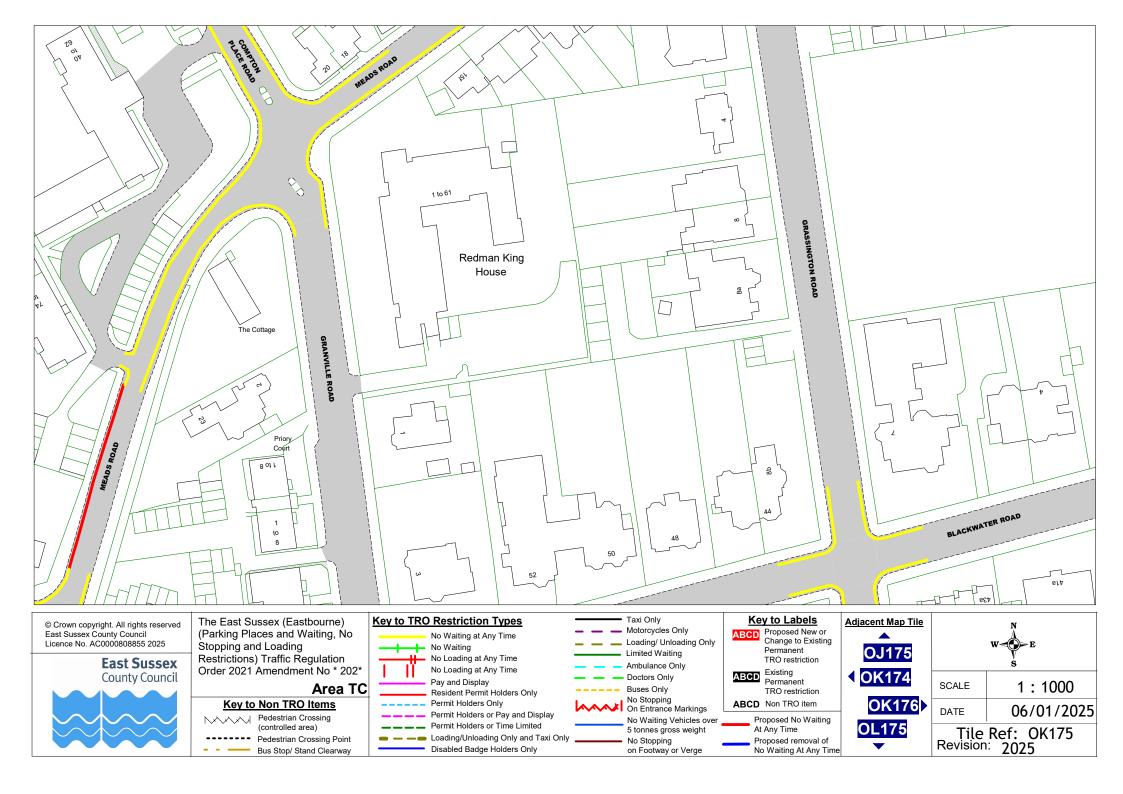


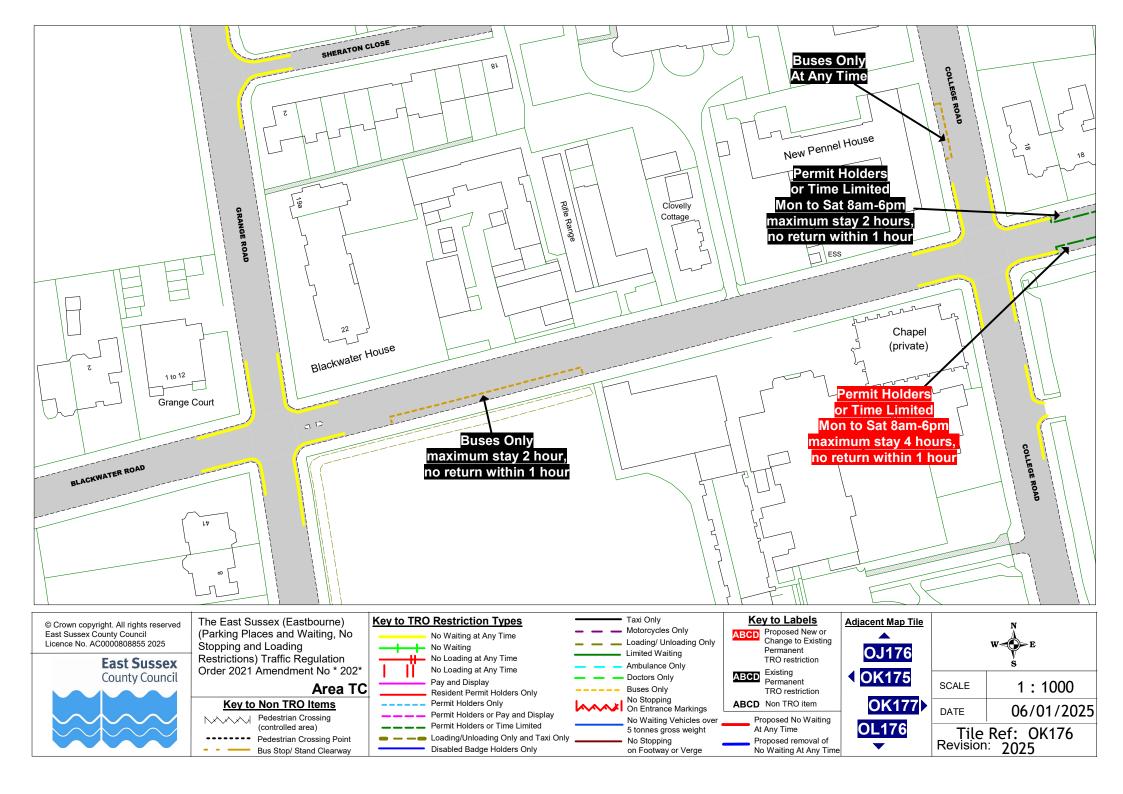


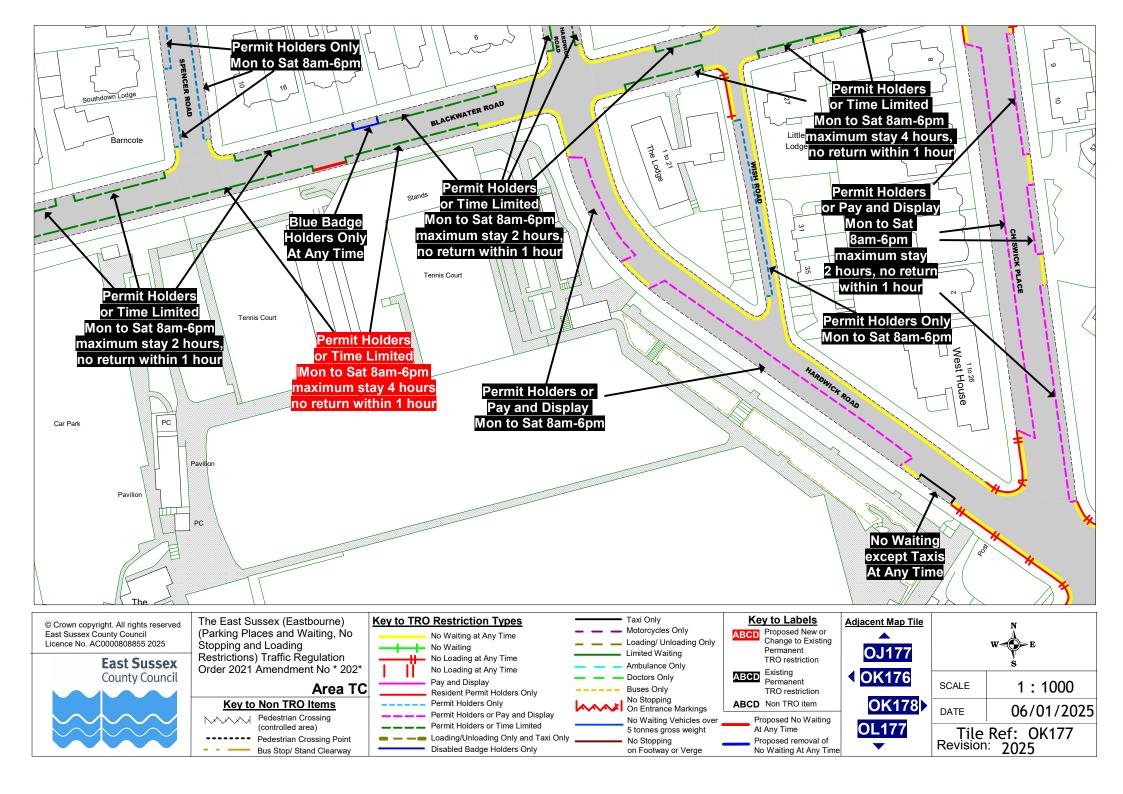


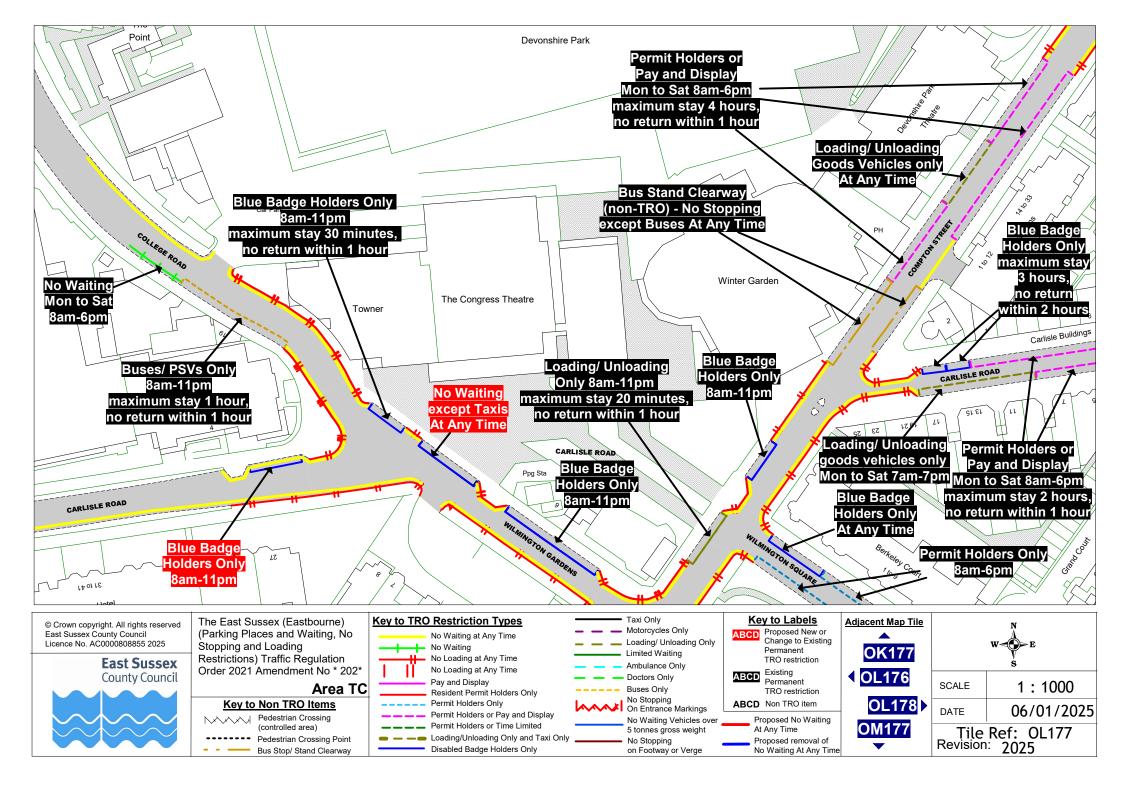


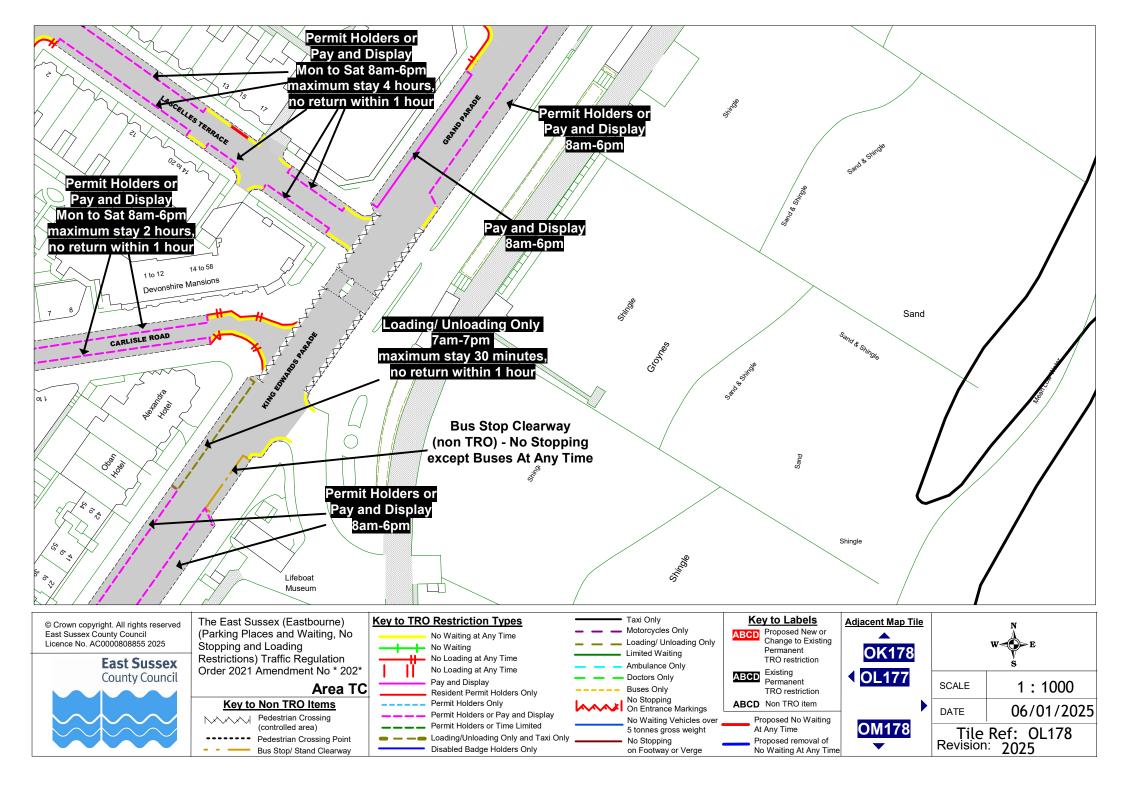


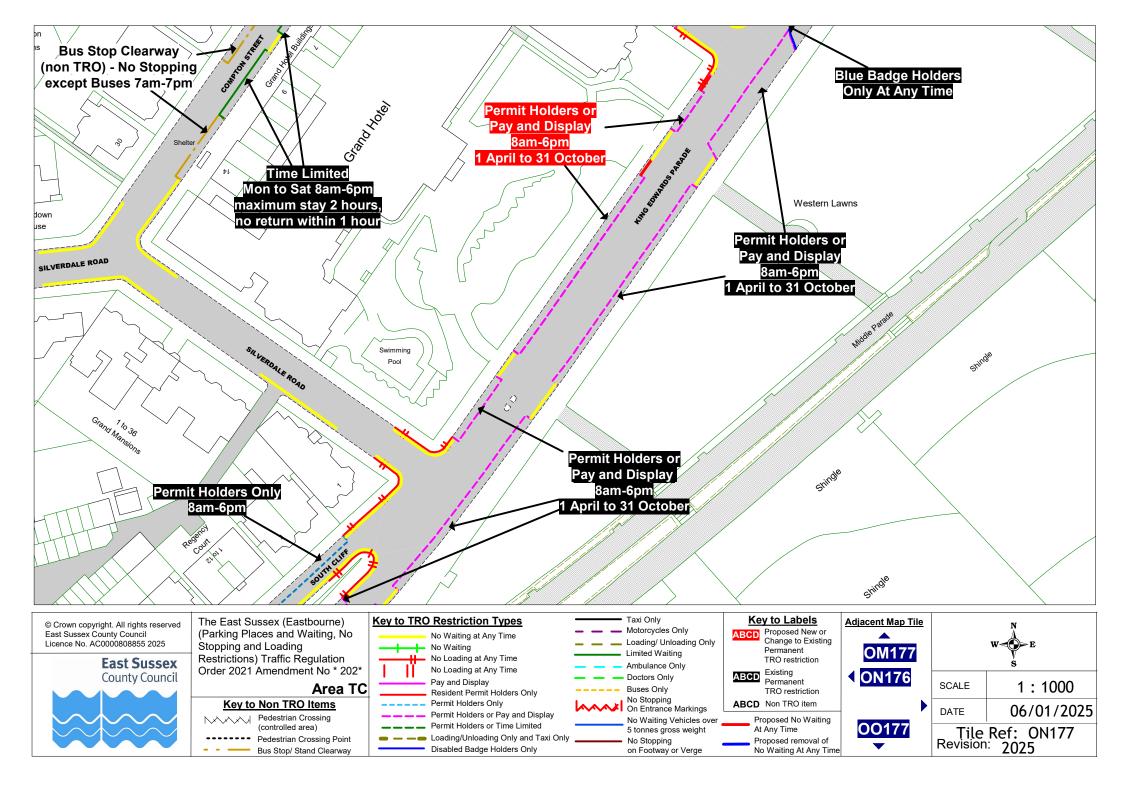


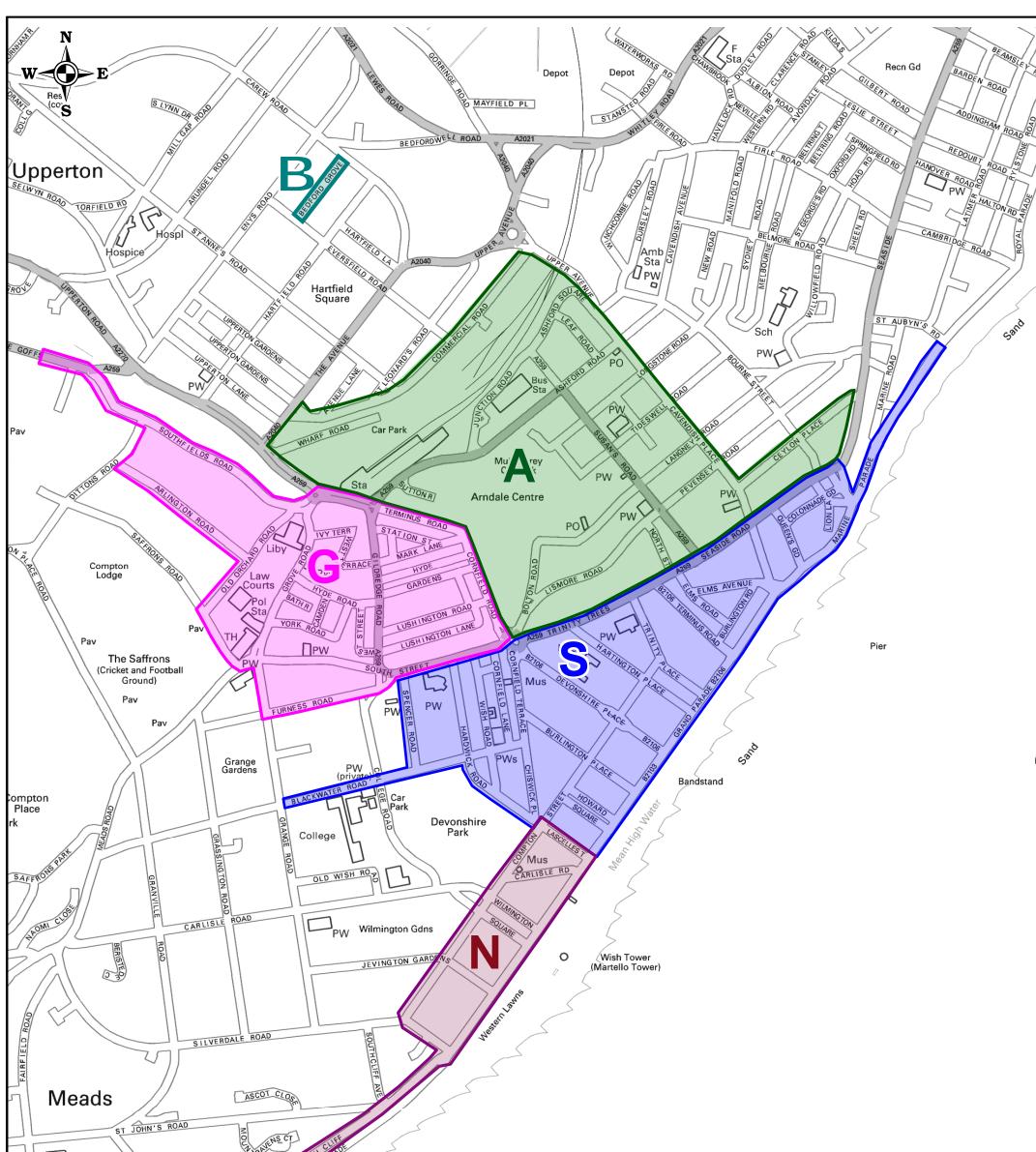












	The Pound
© Crown Copyright. All rights reserved Licence No: 100019601 2025	

Amendment No * 202*

Eastbourne Centre Permit Zones