The East Sussex (Eastbourne) (Parking Places, Waiting, No Stopping and Loading Restrictions) Traffic Regulation Order 2023 Amendment No.* Order 202*

Statement of Reasons

The County Council has a duty under section 122 of the Road Traffic Regulation Act 1984 when making TROs to consider the expeditious, convenient and safe movement of traffic and other traffic (including pedestrians) and the provision of suitable and adequate parking facilities on and off the highway. The East Sussex County Council as traffic authority propose to make the above-named order:

a) For safety reasons in order to prohibit waiting at all times at certain junctions to preserve sight lines facilitate turning movements.

b) To improve the air quality by improving traffic flow and reducing congestion.

c)To ensure and facilitate free flow of traffic and access/egress

d)To improve levels of available parking and manage parking demands.

e) For preserving or improving the amenities of the area through which the road runs:

as indicated in the documents and map deposited.

These proposals are being promoted under the provisions of the Road Traffic Regulation Act 1984 which allows the Council to take measures under Section 1.

- In order to maintain access, to prevent obstruction to through traffic and to maintain visibility at junctions, it is necessary to propose new or to make changes to existing No Waiting and No Waiting At Any Time and adjacent restrictions in the following roads: Alverstone Close, Belmore Road, Gore Park Road, Langney Rise, Lindfield Road, Marine Road, Milfoil Drive, Milton Road, New Road, Parkfield Avenue, Pevensey Road, Seaside, St Aubyn's Road, The Vineries
- In order to introduce new disabled bays, make changes to existing bays and remove bays no longer needed, changes to Disabled Persons Parking Places and adjacent restrictions are proposed in the following roads: Bourne Street, King Edwards Parade, Hawkhurst Close, Langney Road, Longstone Road, Old Orchard Road, St Aubyn's Road, Tideswell Road
- In order to improve access and better utilise existing road space, it is necessary to propose new or to make changes to existing Loading bays and adjacent restrictions in the following roads: Seaside Road, South Street
- Following the relocation of a doctors surgery it is proposed to remove the existing Doctors Permit Holders Only bays in order to better utilise existing road space in the following road: **Green Street**
- In order to increase parking provision for permit holders, it is proposed to change Time Limited bays to Shared Parking (Permit Holders or Pay and Display) in the following roads: **Old Orchard Road**
- In order to increase parking provision for permit holders, it is proposed to change No Waiting Except Taxis bays to Shared Parking (Permit Holders or Pay and Display) in the following roads: Old Orchard Road
- Following the relocation of the entrance to a police station it is proposed to replace a section of Pay and Display bays with Police Only At Any Time bays in the following road: **Grove Road**

- Following requests from residents it is proposed to introduce Time Limited bays to improve access to public facilities in the following road: **King Edwards Parade**
- Following requests from residents it is proposed to remove underutilised Permit Holders Only bays in the following road: **Westfield Road**
- In order to increase parking provision for permit holders, it is proposed to change Shared Parking (Permit Holders or Time Limited) bays to Permit Holders Only in the following road: **Ceylon Place**
- Following requests from residents and to ease pressure on parking it is proposed introduce Permit Holders Only bays in the following roads: Bourne Street, Pevensey Road, Marine Road, St Aubyn's Road
- Following requests from residents and to ease pressure on parking it is proposed introduce Shared Parking (Permit Holders or Time Limited) bays in the following roads: **Seaside**
- Following requests from residents and to ease pressure on parking it is proposed introduce Shared Parking (Permit Holders or Pay and Display) bays in the following roads: **Marine Road**

Some of the changes have been proposed to ratify some of the provisions in the Traffic Regulation Order and will have no physical change on site.

EAST SUSSEX COUNTY COUNCIL ROAD TRAFFIC REGULATION ACT 1984

The East Sussex (Eastbourne)(Parking Places and Waiting, No Stopping and Loading Restrictions) Traffic Regulation Order 2023 Amendment No * 202*

Notice is hereby given that East Sussex County Council propose to make the above Order under the relevant sections of the Road Traffic Regulation Act 1984, as amended, and of all other enabling powers, which will introduce new, or revise the existing parking, waiting, and loading restrictions along the following lengths of road:-

Changes to **Prohibition of Waiting At Any Time** in the following roads: Belmore Road, Gore Park Road, Grand Parade Service Road, Langney Rise, Marine Road, Milfoil Drive, Milton Road, New Road, Pevensey Road, Seaside, St Aubyn's Road

Changes to **Bus Stop Clearway No Stopping Except Local Busses** in the following road: South Street Changes to **Disabled Persons Parking Maximum stay 3 hours no return within 2 hours** in the following roads: King Edwards Parade, Old Orchard Road

Changes to **Disabled Persons Parking Places** in the following road: Langney Rise, Marine Road, Tideswell Road

Changes to **Permit Holder Parking Places, Mon to Sat 8am-6pm** in the following road: Langney Road Changes to **Permit Holders or Pay and Display Mon to Sat 8am-6pm maximum stay 2 hours, no return within 1 hour** in the following roads: Old Orchard Road, Seaside Road, South Street

Changes to **Pay and Display Mon to Sat 8am-6pm maximum stay 2 hours, no return within 1 hour** in the following road: Grove Road

Changes to **Time Limited Mon - Sat 8am - 6pm, Max Stay 4 hours, No Return within 1 hour, from 1 April to 31 October** in the following road: King Edwards Parade

Changes to Loading/Unloading Only Mon to Sat 7am-7pm in the following road: South Street Introduction of Goods Vehicle Loading/Unloading Only At Any Time in the following road: Seaside Road Introduction of Prohibition of Waiting At Any Time in the following roads: Alverstone Close, Lindfield Road, Parkfield Avenue, The Vineries

Introduction of Police Parking Places in the following road: Grove Road

Introduction of **Disabled Persons Parking** in the following road: Longstone Road

Introduction of **Disabled Persons Parking Maximum stay 3 hours no return within 2 hours** in the following road: Bourne Street

Introduction of **Permit Holders or Pay and Display Mon to Sat 8am-6pm maximum stay 2 hours, no return within 1 hour** in the following road: Marine Road

Introduction of **Permit Holders or Time Limited Mon to Sat 8am-6pm maximum stay 2 hours, no return within 2 hours** in the following road: Seaside

Introduction of **Permit Holders Parking Places Mon to Sat 8am-6pm** in the following roads: Bourne Street, Ceylon Place, Marine Road, Pevensey Road, St Aubyn's Road

Removal of Loading/Unloading Only Mon to Sat 7am-7pm in the following road: Seaside Road

Removal of Doctors Permit Holder Only bays in the following road: Green Street

Removal of **Disabled Persons Parking Places** in the following road: Langney Road, Hawkhurst Close Removal of **Police Parking Places** in the following road: Old Orchard Road Removal of Time Limited Mon - Fri 8am - 6pm, Max Stay 2 hours, No Return within 1 hour in the following

roads: Ceylon Place, Old Orchard Road

Removal of **Permit Holder Parking Places, Mon to Sat 8am-6pm** in the following road: Westfield Road

A copy of the draft Order, plans showing the lengths of road and a statement of the Council's reasons for proposing the Order along with a copy of the Order being amended can be viewed in Reception, East Sussex County Council, County Hall, St. Anne's Crescent, Lewes BN7 1UE on Monday to Friday between 9am and 4pm, Eastbourne Library, Grove Road, Eastbourne, BN21 4TL, during opening hours or online at consultation.eastsussex.gov.uk/economy-transport-environment/eastbourne-formal-2022-23.

Any person wishing to make an objection or other representation concerning this proposal must do so in writing, together with the grounds on which it is made, to Communities Economy & Transport, Parking, B Floor, East Sussex County Council, County Hall, St. Anne's Crescent, Lewes BN7 1UE; email parking.escc@eastsussex.gov.uk or online at consultation.eastsussex.gov.uk/economy-transport-environment/eastbourne-formal-2022-23 quoting reference TRO/483 to arrive no later than 11 August 2023.

If you have any questions, require further information or would like paper copies of the proposals please telephone Parking Services on 01323 466244 or email <u>parking.escc@eastsussex.gov.uk</u>

Philip Baker, Assistant Chief Executive Governance Services Department, County Hall, Lewes, East Sussex BN7 1UE

14 July 2023

EAST SUSSEX COUNTY COUNCIL

BUS STOP CLEARWAY

NOTICE is hereby given that East Sussex County Council propose to reduce the length of a bus stop clearway (as defined in Schedule 7, Part 3 provision 3 of the Traffic Signs Regulation and General Directions 2016), which will change the restriction to:-

NO STOPPING EXCEPT LOCAL BUSES AT ANY TIME

South Street, North side From a point 3 metres west of the boundary of numbers 51 and 53 South Street north-westwards for a distance of 31 metres.

The bus stop clearway conforms to current regulations and will ensure unhindered access for the local scheduled bus services.

July 2023

Parking Services East Sussex County Council County Hall Lewes BN7 1UE parking.escc@eastsussex.gov.uk Telephone Number: 01323 466244

EAST SUSSEX COUNTY COUNCIL

ROAD TRAFFIC REGULATION ACT 1984, ROAD TRAFFIC ACT 1991 & TRAFFIC MANAGEMENT ACT 2004

The East Sussex (Eastbourne)(Parking Places and Waiting, No Stopping and Loading Restrictions)Traffic Regulation Order 2023 Amendment No * Order 202*

East Sussex County Council, in exercise of their powers under Sections 1(1), 2(1) to (4), 3(2), 4(2), 32, 35(1) and (3), 45, 49, 51, 52, 53 of, and Part IV of Schedule 9 to the Road Traffic Regulation Act 1984 ("the Act") as amended, the Road Traffic Act 1991 (as amended), Part 6 of the Traffic Management Act 2004, and of all other enabling powers and after consultation with the Chief Officer of Police in accordance with Part III of Schedule 9 to the Act hereby make the following Order:-

1. Commencement and citation

This Order may be cited as "The East Sussex (Eastbourne)(Parking Places and Waiting, No Stopping and Loading Restrictions)Traffic Regulation Order 2023 Amendment No * Order 202* " and shall come into effect on xxx xxx xxx

- 2. When this Order comes into effect:
 - (a) The East Sussex (Eastbourne)(Parking Places and Waiting, No Stopping and Loading Restrictions)Traffic Regulation Order 2023, as amended, shall have effect except as hereinafter contained.

The map tiles below shall be revoked	The map tiles below shall be inserted
Overview Area A	Overview Area A Revision *
NL172	NL172 Revision *
Overview Area B	Overview Area B Revision *
NC179	NC179 Revision *
ND179	ND179 Revision *
NJ182	NJ182 Revision *
NK183	NK183 Revision *
NK184	NK184 Revision *
Overview Area C	Overview Area C Revision *
NV172	NV172 Revision *
OB170	OB170 Revision *
OC171	OC171 Revision *
OC172	OC172 Revision *
Overview Area TC	Overview Area TC Revision *
OD179	OD179 Revision *
OE179	OE179 Revision *
OE180	OE180 Revision *
OF179	OF179 Revision *
OF180	OF180 Revision *
OG178	OF178 Revision *

(i) The Order Plans shall be amended as follows:

OG179	OG179 Revision *
OG180	OG180 Revision *
OH176	OH176 Revision *
OH179	OH179 Revision *
OI176	OI176 Revision *
OI177	OI177 Revision *
OI178	OI178 Revision *
OI179	OI179 Revision *
OJ178	OJ178 Revision *
OJ179	OJ179 Revision *
Overview Area E	Overview Area E Revision *
OS174	OS174 Revision *

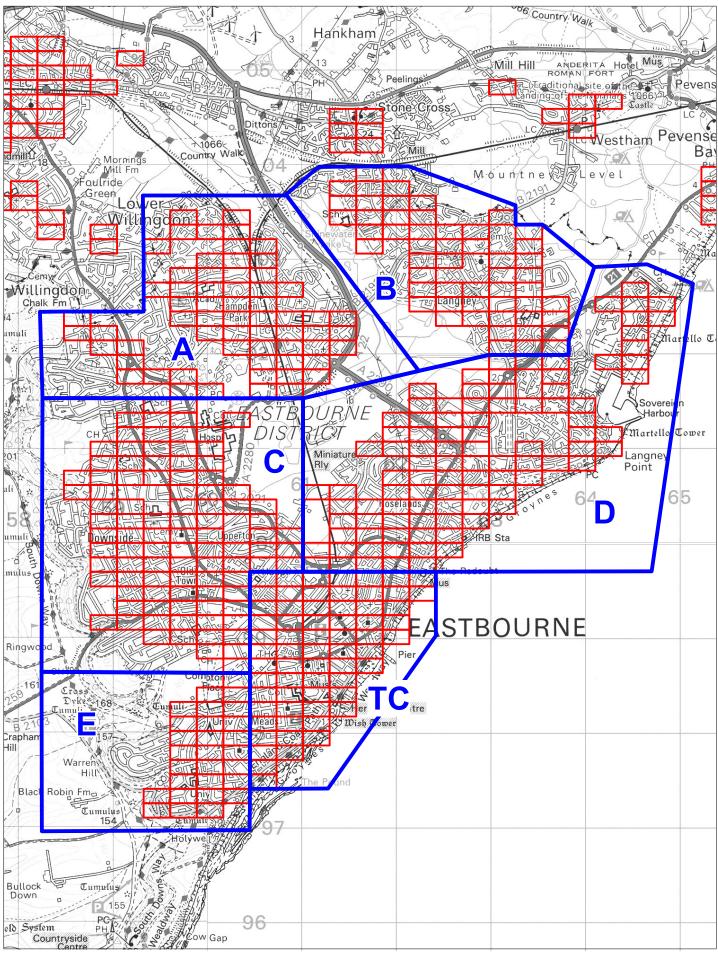
THE COMMON SEAL of EAST SUSSEX) COUNTY COUNCIL was affixed) hereto on the day of two) thousand and in the presence of:-)

Authorised Signatory

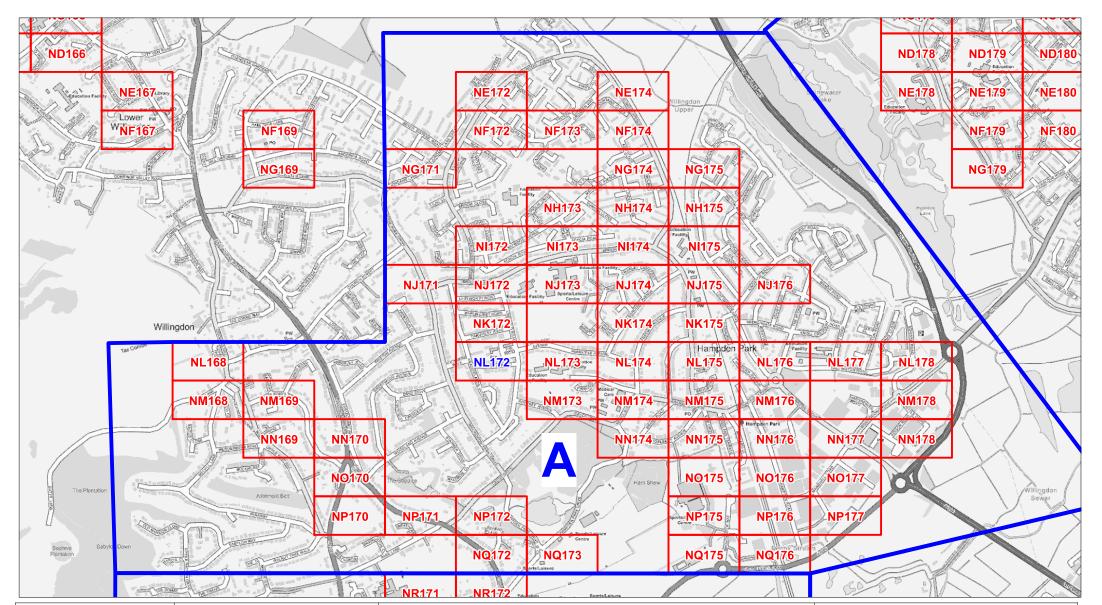
The East Sussex (Eastbourne) (Parking Places and Waiting, No Stopping and Loading Restrictions) Traffic Regulation Order 2021 Amendment No * Order 202*

The Order Plans

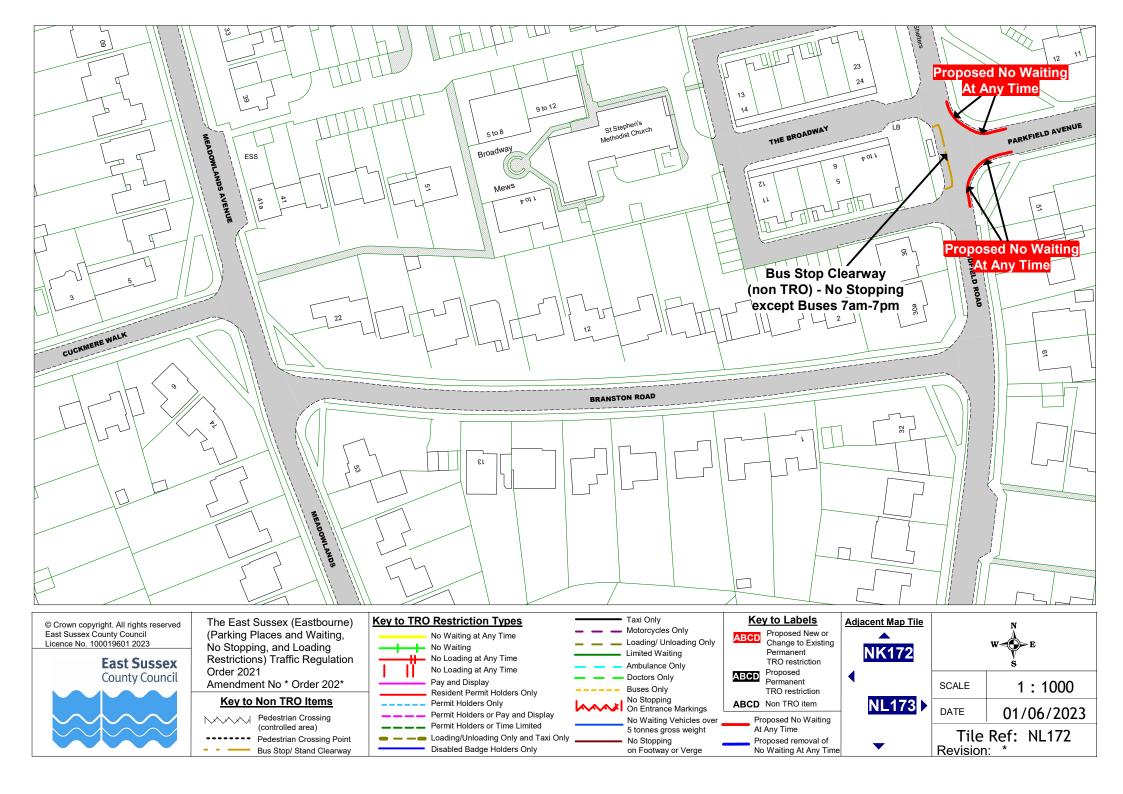
Amendments

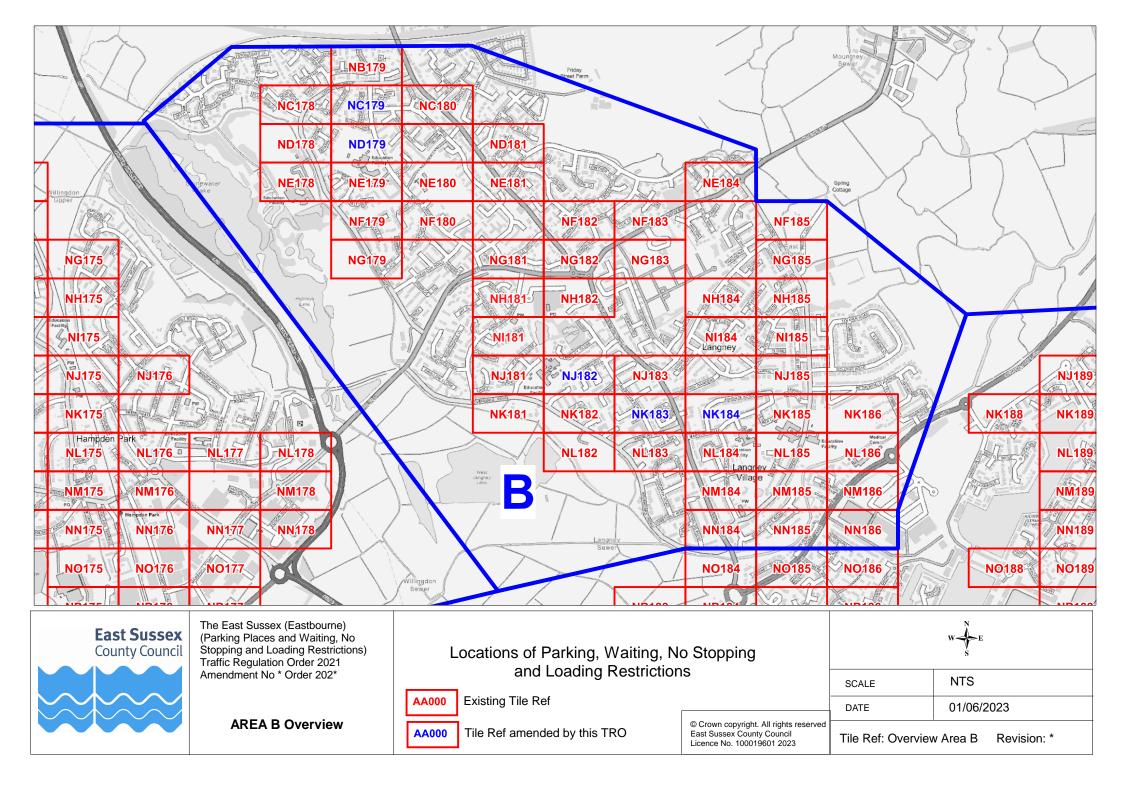


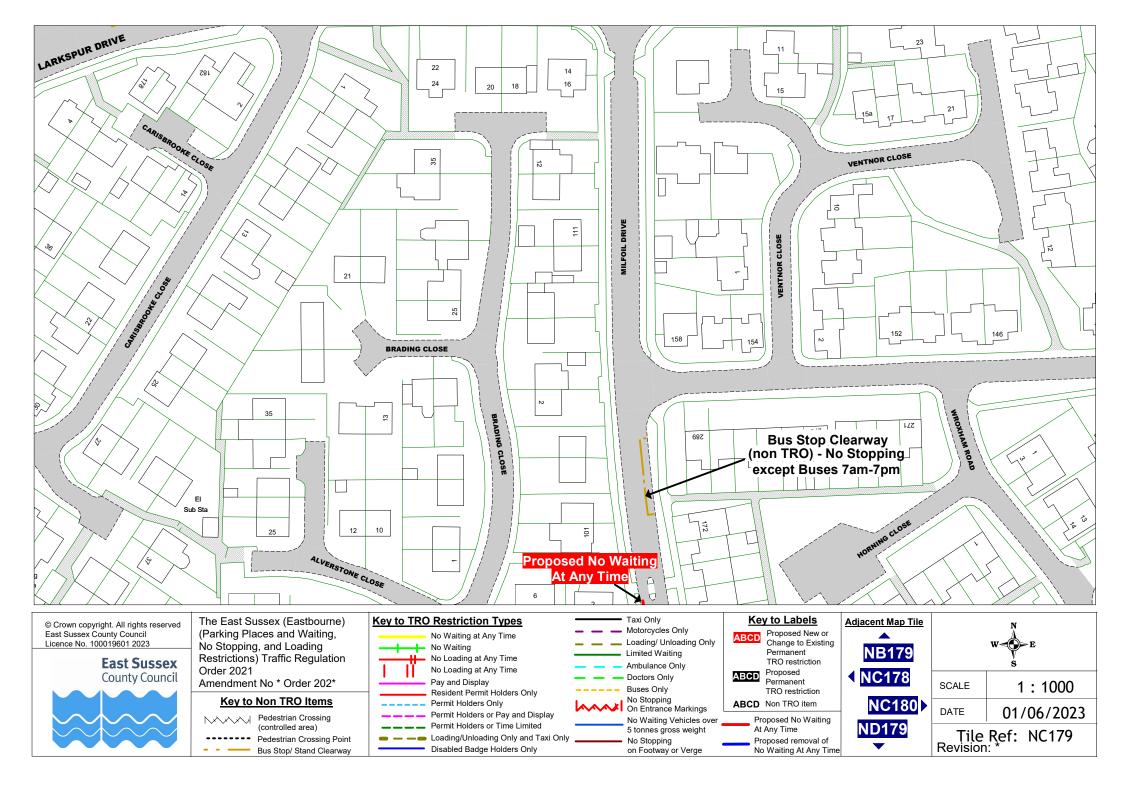
East Sussex County Council	The East Sussex (Eastbourne) (Parking Places and Waiting, No Stopping and Loading Restrictions) Traffic	Locations of P Waiting Res	0	W E S			
	Regulation Order 2021 Amendment No * Order 202*			SCALE	NTS		
$\widetilde{}$			© Crown copyright. All rights reserved East Sussex County Council	DATE	01/06/2023		
	Map Tile	Licence No. 100019601 2023	Tile Ref: Area C	Overview Revision: *			

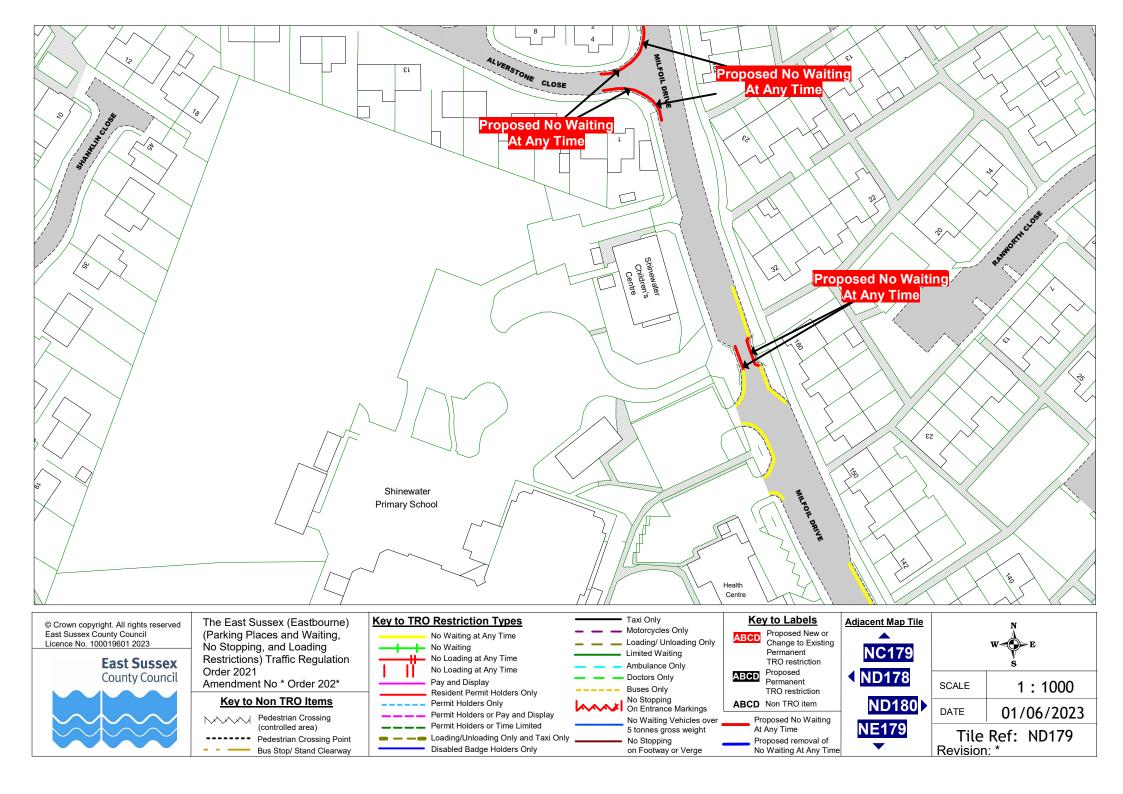


East Sussex County Council	Traffic Regulation Order 2021	Locations of Parking, Waiting, N				
	Amendment No * Order 202*	and Loading Restrictio	SCALE	NTS		
		AA000 Existing Tile Ref	© Crown copyright. All rights reserved	DATE	01/06/2023	
	AREA A Overview	AA000 Tile Ref amended by this TRO	Tile Ref: Overviev	v Area A Revision: *		











© Crown copyright. All rights reserved East Sussex County Council Licence No. 100019601 2023

East Sussex County Council The East Sussex (Eastbourne) (Parking Places and Waiting, No Stopping, and Loading Restrictions) Traffic Regulation Order 2021 Amendment No * Order 202*

Key to Non TRO Items Pedestrian Crossing (controlled area) Pedestrian Crossing Point - - -Bus Stop/ Stand Clearway

Key to TRO Restriction Types



	Taxi Only Motorcycles Only	
	Loading/ Unloading Only Limited Waiting	
	Ambulance Only Doctors Only	
s N	Buses Only No Stopping On Entrance Markings	
	No Waiting Vehicles over	
	5 tonnes gross weight No Stopping on Footway or Verge	
	on a coma, or vorgo	

6

Key to Labels Proposed New or Change to Existing Permanent TRO restriction	Adjacent Map Tile		W S
ABCD Existing Permanent TRO restriction	▲ NJ181	SCALE	1:1000
ABCD Non TRO item Proposed No Waiting	NJ183	DATE	01/06/2023
At Any Time Proposed removal of No Waiting At Any Time	NK182	Tile Revision	Ref: NJ182 : *



© Crown copyright. All rights reserved East Sussex County Council Licence No. 100019601 2023

> East Sussex County Council

The East Sussex (Eastbourne) (Parking Places and Waiting, No Stopping, and Loading Restrictions) Traffic Regulation Order 2021 Amendment No * Order 202* Key to Non TRO Items

Pedestrian Crossing (controlled area) Pedestrian Crossing Point

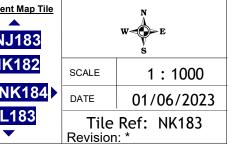
Bus Stop/ Stand Clearway

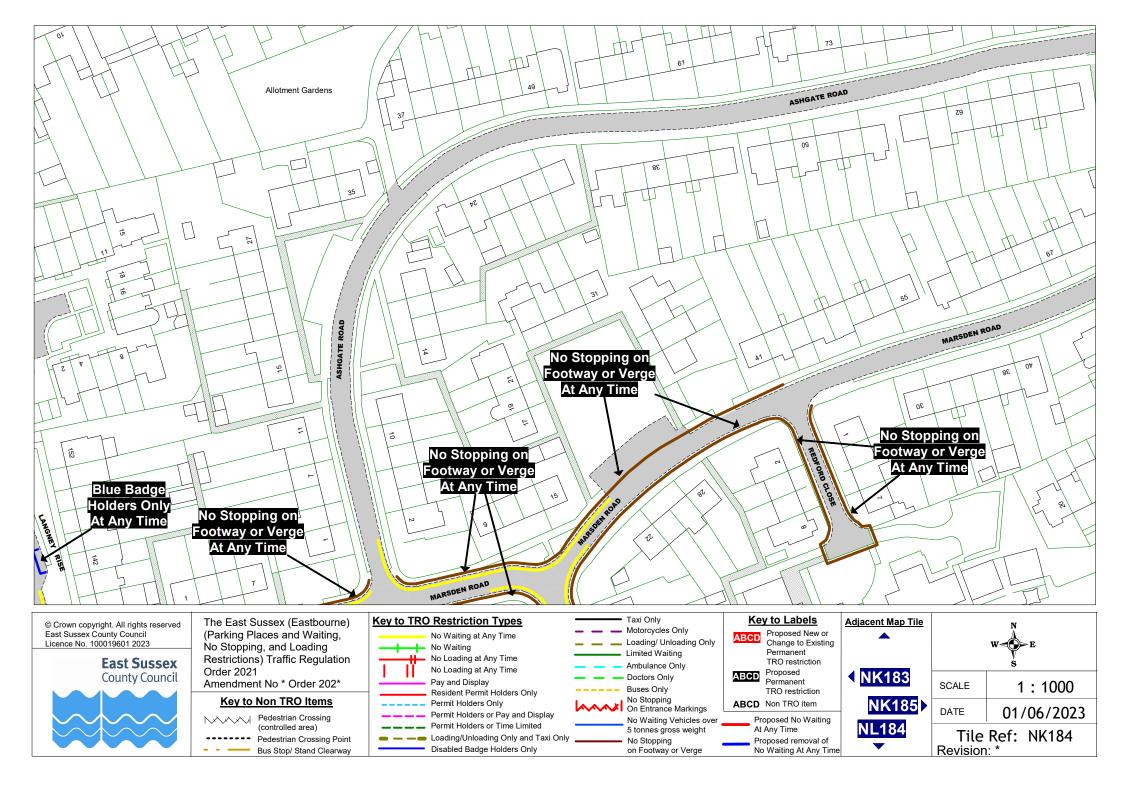
Key to TRO Restriction Types



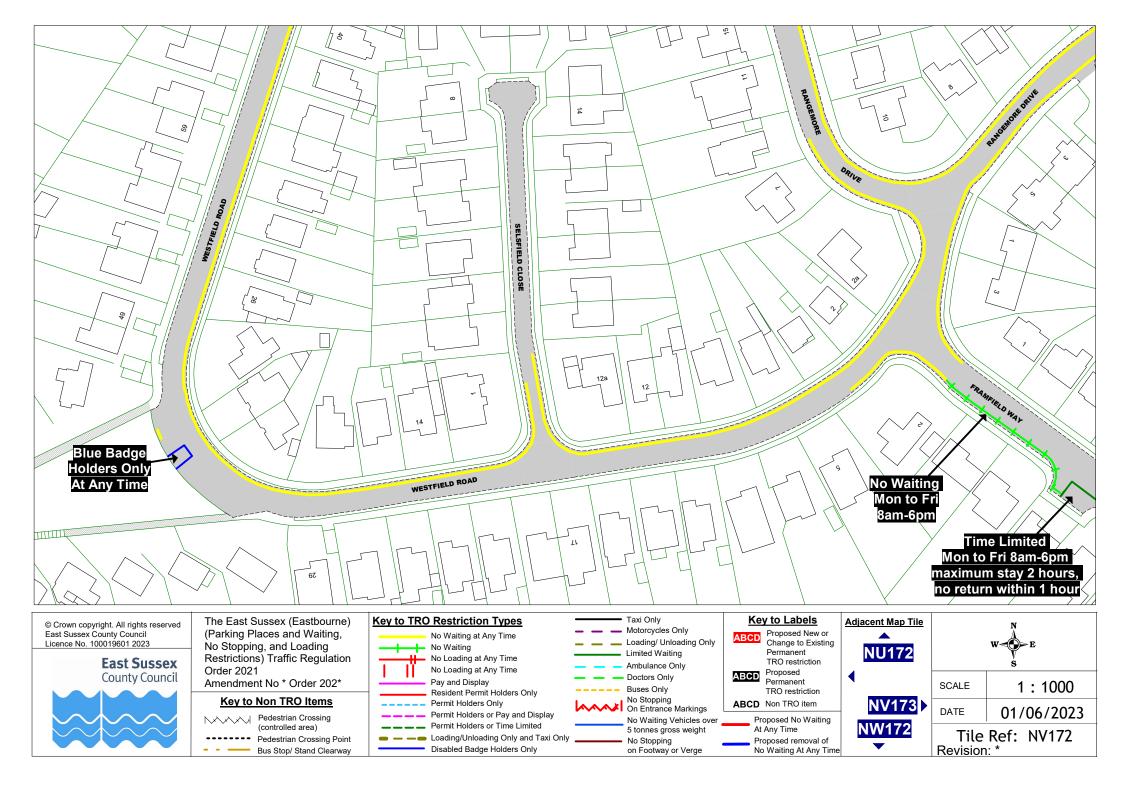


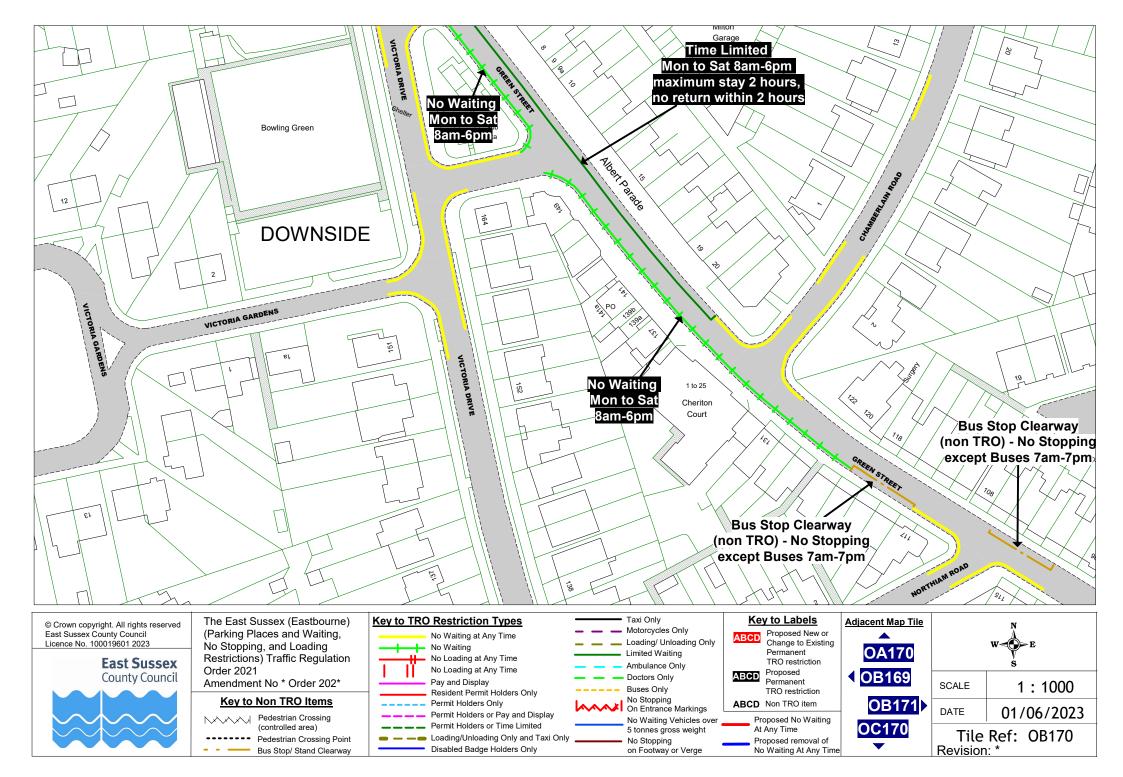
Key to Labels	Adjacent Map Tile
ABCD Proposed New or Change to Existing Permanent TRO restriction	NJ183
ABCD Proposed Permanent TRO restriction	▲ NK182
ABCD Non TRO item	NK184
Proposed No Waiting At Any Time Proposed removal of No Waiting At Any Time	NL183

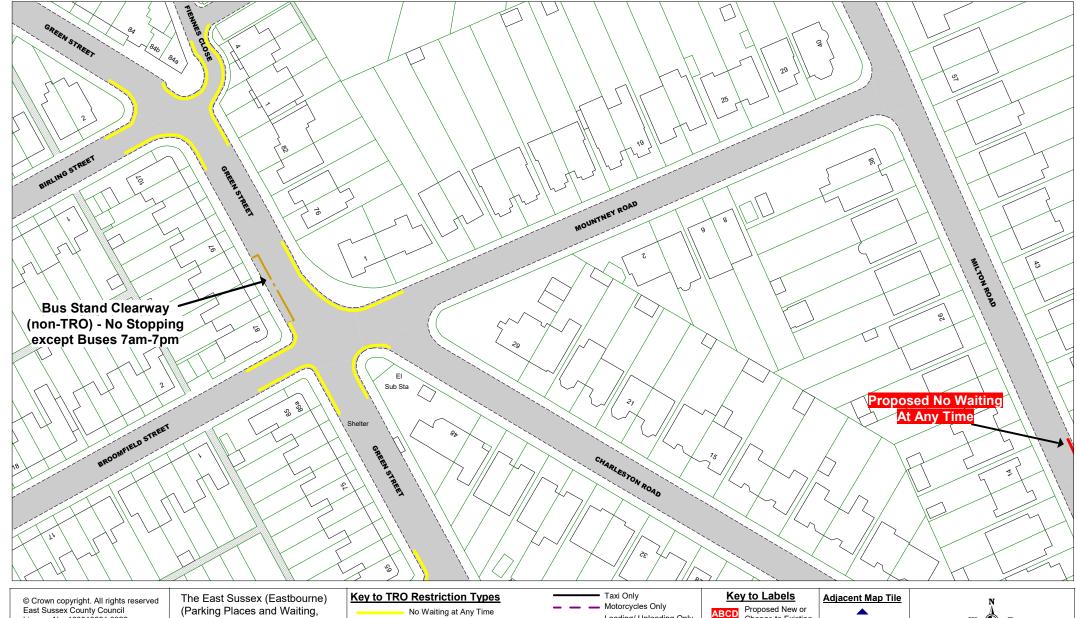




and the second		Planseon		IS TO BE THE TOP OF THE	Nor -	and the second	NQ172	NQ173	~ /	NQ175	NQ176					NQ181
			-Complement	Ì		NR171	NR172	allen Education S>	ertekatsurs Centre o			8 50	i i	\searrow		NR181
		63	Construction of the second sec	F	NS170	NS171	NS172		NS174	\nearrow	-)	1 and a start of the	A	\nearrow	NS180	NS181
				F	NT170	NT171	NT172	NT173	ALL	1	$\langle \zeta \rangle$	Basispure		X	NT180	NT181
		Willingson Mill		NU169	NU170	NU171	NU172	NU173	E P IS		Ry	ottbridge Sawer	\sim	NU179	NU180	NU181
				NV169	NV170		NV172	NV173	#F	T				款()()		NV181
		Funktor Municipal	NW168	NW169	NW170	NW171	NW172	NW173	6X		HTT	e	ducation Facility		NW180	NW181
	n		NX168	NX169	And	Constanting	NX172	NX173	NX174	γ	L	NX177	NX178		NX180	NX181
				NY169	NY170	En	NY172	NY173	NY174	NY175	\frown		NY178	NY179	NY180	NY181
				NZ169	NZ170	NZ171	NZ172	NZ173	NELLES CO.	NZ175	* Education Pacifity	\mathcal{N}	NZ178	NZ179	NZ180	NZ181
*				OA169	OA170	OA171	OA172	OA173		OA175	OA176		OA178	OA179	OA180	OA181
			La contraction of the second	OB169	OB170	OB171	OB172	OB173	OB174	OB175	OB176	OB177	OB178	OB179	OB180	OB181
	Etops, (ostar		OC169	OC170	OC171	OC172	OC173	OC174	OC175	OC176	OC177	OC178	OC179	OC180	000181
		►		OD169	OD170	OD171	OD172	OD173	OD174	OD175	OD176	OD177	OD178	OD179	OD180	OD181
					OE170	OE171	OE172	OE173	OE174	OE175	OE176	OE177	OE178	OE179	OE180	OÉ181
		J.			OF170	OF171	OF172	OF173	OF174	OF175	OF176	OF177	OF178	OF179	OF180	
Chapman' Bottom		1.		OG169	OG170	OG171	OG172	OG173	OG174	OG175	OG176	0G177	OG178	OG179	OG180	
	Pos Dawn			N	V A	OH171	OH172	OH173	OH174	OH175	OH176	OH177	OH178	OH179	ОН180	
		Ningwood		Januar	U.S.	6		OI173	OI174	OI175	OI176	OI177	OI178	OI179	/	
						f f			OJ174	OJ175	OJ176	OJ177	OJ178	OJ179		
	East Sussex County Council	bourne) aiting, No Restrictions) er 2021		Locations of Parking, Waiting, No Stopping,									w As P	5		
		Amendment No * Orde	r 202*		-	and L	oading	Restrict	lions			SCALE		NTS		
		AREA C Ov	erview	AA000	Existing	Tile Ref			© Crow	n copyright. All	rights reserved	DATE		01/06/	/2023	
				AA000	Tile Ref	amended	l by this TI	20	East St	ussex County C No. 10001960	ouncil	Tile Ref: Overview Area C Revision: *			on: *	







East Sussex County Council Licence No. 100019601 2023

East Sussex **County Council** (Parking Places and Waiting, No Stopping, and Loading Restrictions) Traffic Regulation Order 2021 Amendment No * Order 202*

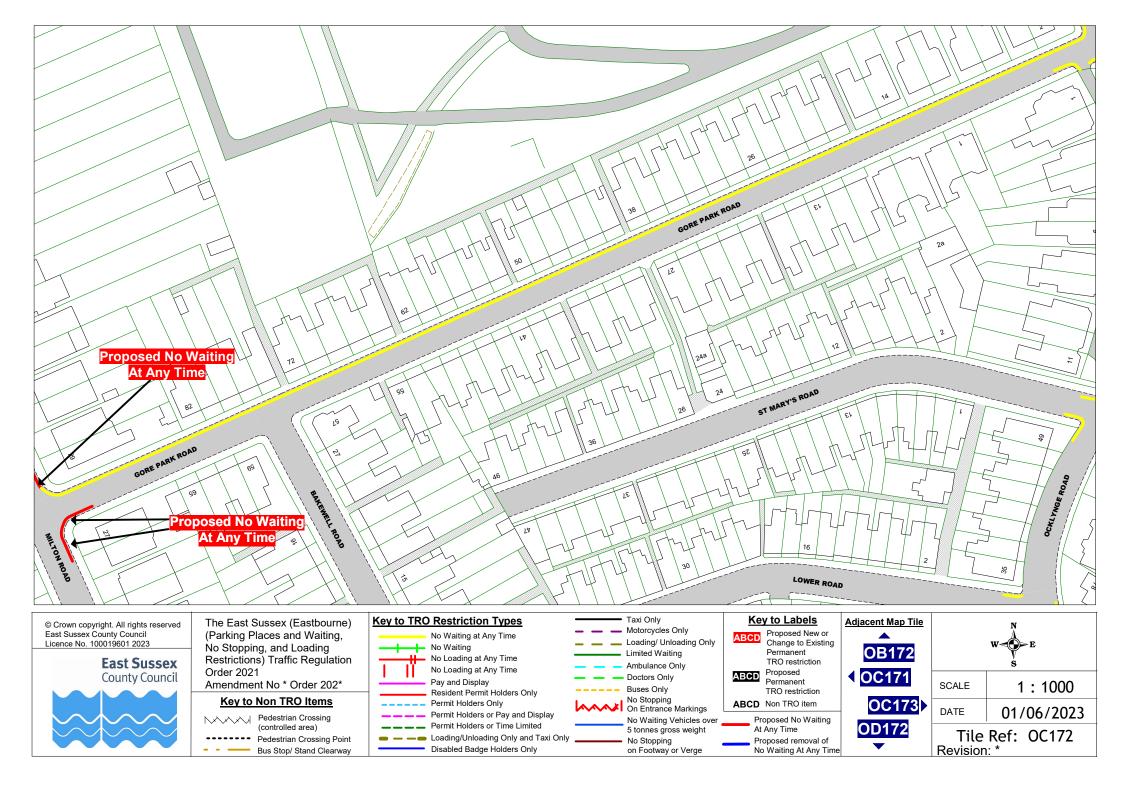
Key to Non TRO Items

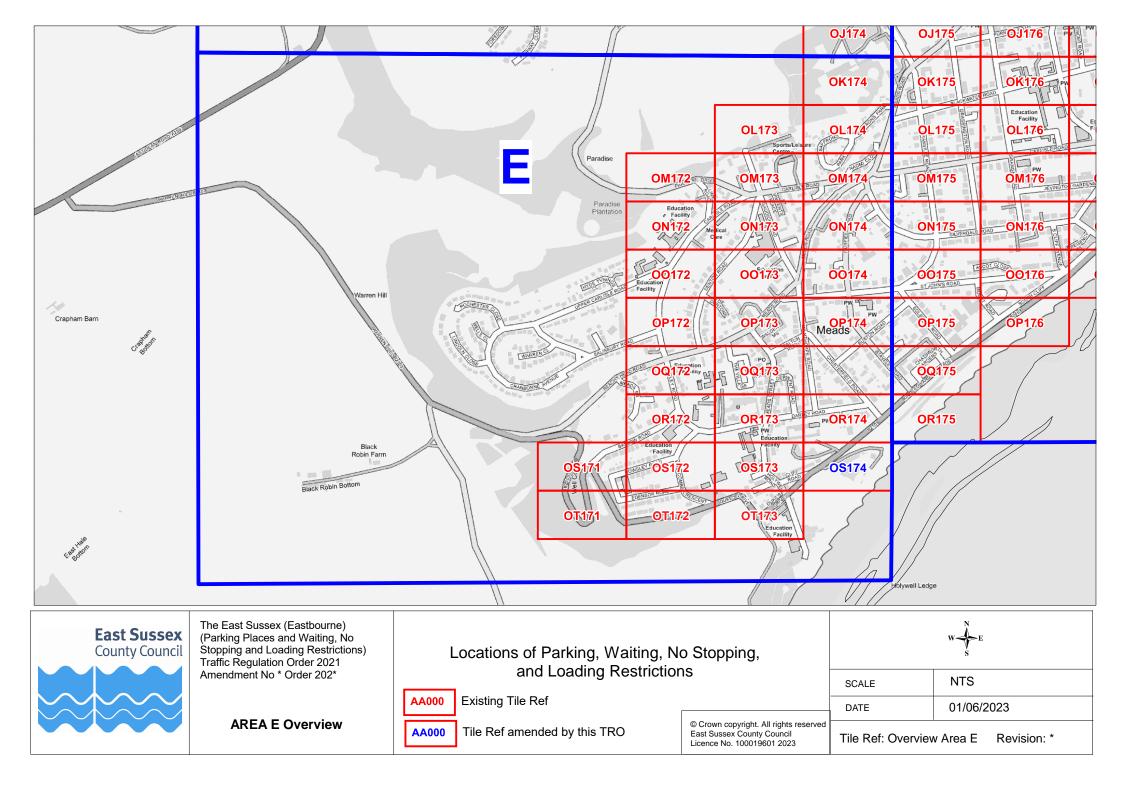
Pedestrian Crossing (controlled area) -- Pedestrian Crossing Point - -Bus Stop/ Stand Clearway

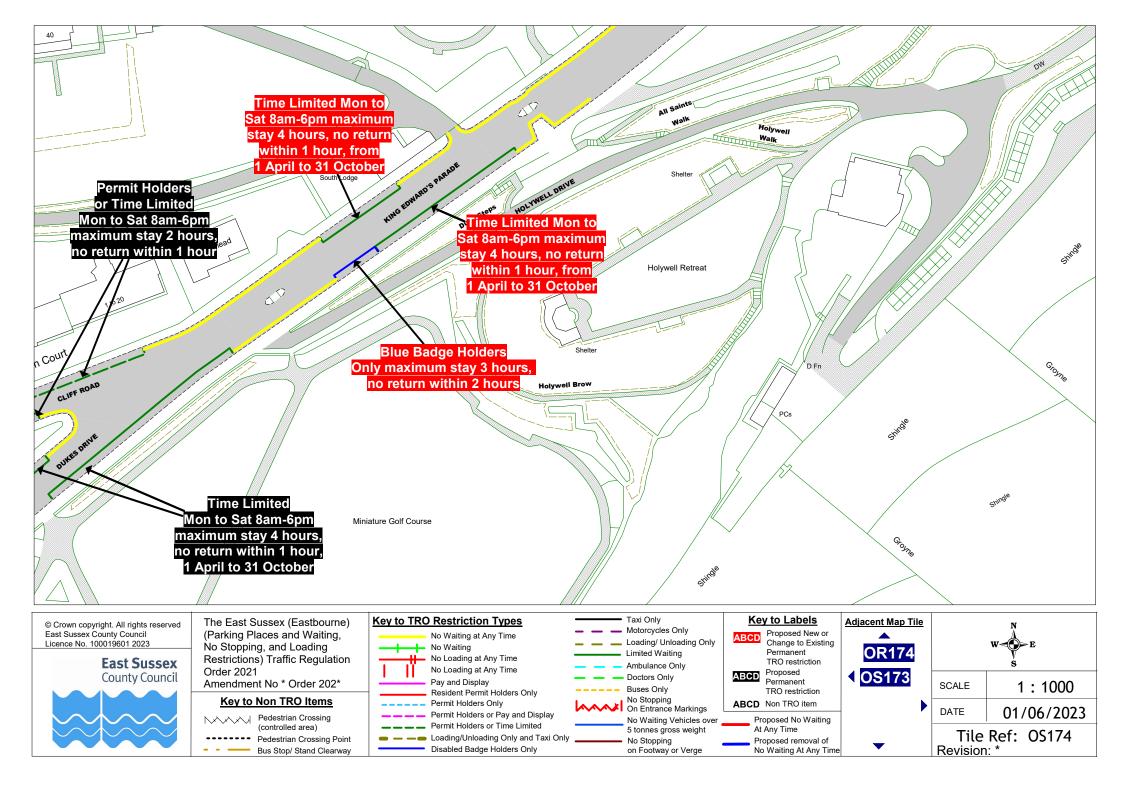


 Loading/ Unloading Only Limited Waiting Ambulance Only Doctors Only Buses Only No Stopping On Entrance Markings No Waiting Vehicles over 5 tonnes gross weight No Stopping on Footway or Verge

Key to Labels	Adjacent Map Tile		N
ABCD Proposed New or Change to Existing Permanent TRO restriction	OB171		W - E S
ABCD Proposed Permanent TRO restriction	 ♦ OC170 	SCALE	1:1000
ABCD Non TRO item Proposed No Waiting	OC172	DATE	01/06/2023
At Any Time Proposed removal of No Waiting At Any Time	OD171	Tile Revision	Ref: 0C171







OC170	OC171	OC172	OC173	0C174	OC175	OC176	OC177	OC178	OC179	OC180	OC181	
OD170	OD171	OD172	OD173	OD174	OD175	OD176	OD177	OD178	OD179	OD180	OD181	
OE170	OE171	0E172		OE174	OE175	OE176	OE177	OE178	OE179	OE180	OE181	
OF170	OF171	OF172	Tan P	OF174	OF175	OF176	OF177	OF178	OF179	OF180		
OG170	OG171	OG172	OG173	OG174	OG175	OG176	OG177	OG178	OG179	OG180		
Tanks	OH171	*OH172 ^{ing}	OH173	OH174	ОН175	OH176	OH177	OH178	OH179	ОН180		
			OI173 FAST	OI174	OI175	01176	01177	OI178	01179			
				OJ174	OJ175	0J176	OJ177	n Hospital OJ178	OJ179			
				OK174	OK175	OK176	OK177	OK178		_/		
			OL173	OL174	OL175	Education Facility OL.1-76	OL177	OL178		C/		
	Paradise	OM172	OM173	OM174	OM175	OM176_	-OM177	OM17.8				
	Paradise Plantation	Education Padility ON172	ON173	ON174	ON175	ON176	ON177	\sum				
	-76	OO172	00173	00174		00176	00177					
		OP172	OP173	OP174	OP175	OP176	Ŋ					
Elana Alter and Alter and		OQ172	OQ173		0Q175	5						
		OR172		OR174	OR175							
		Education Facility	HILL C	MA	5	//						

East Sussex County Council	(
	,

The East Sussex (Eastbourne) (Parking Places and Waiting, No Stopping and Loading Restrictions) Traffic Regulation Order 2021 Amendment No * Order 202*

AREA TC Overview

AA000 Existing Tile Ref

AA000 Tile Ref amended by this TRO

Locations of Parking, Waiting, No Stopping, and Loading Restrictions

Tile Ref: Overview Area TC Revision: *

SCALE

DATE

NTS

01/06/2023

