


Hastings Parking Review 2 Formal Consultation

Open 8 November 2024 to 29 November 2024

Version 1.0 1 November 2024 Parking Review Team



The parking review process



We are continually reviewing our parking schemes to make sure they meet the changing needs of local communities.

A parking review is carried out in each of our civil parking areas every 16 to 18 months. In each review we consider requests for new controls and requests for changes to existing controls.

To make sure our schemes remain lawful there is a formal, legal process that must be followed when making changes or introducing new restrictions. The review process usually includes two rounds of consultation and normally takes 16 to 18 months to complete.

You can find out more about the parking review process, including how to request new or changes to existing restrictions for consideration in the next review, by visiting our website at

eastsussex.gov.uk/parking/parking-reviews

Providing feedback

Your views are important to us.

Please take the time to look at the proposals carefully and tell us your views by completing the online survey.

In particular we would like to know:

- which road and drawing number you are commenting on,
- whether you support or do not support the proposals and your reasons, and
- any other comments you may have.

If you are unable to complete the online survey, or would like more information about the proposals, then please contact us using the details provided on this page.

Please note that even if you responded to the informal consultation you will need to make a representation if you support or object to the formal proposals included in this consultation.

For your representation to be fully considered you must make it in writing, and it must be received by the closing date of 29 November 2024.

Complete the online survey

• This is the preferred way to provide feedback as it gathers a range of useful information. The survey can be found on the consultation hub at

consultation.eastsussex.gov.uk/economy-transportenvironment/hastings-2-formal

Send us an email

• You can email the Parking Review Team at

parking.escc@eastsussex.gov.uk

Write us a letter

• If you would prefer to write a letter you can send it to

Parking Team East Sussex County Council County Hall St Anne's Crescent Lewes East Sussex BN7 1UE

Call us directly

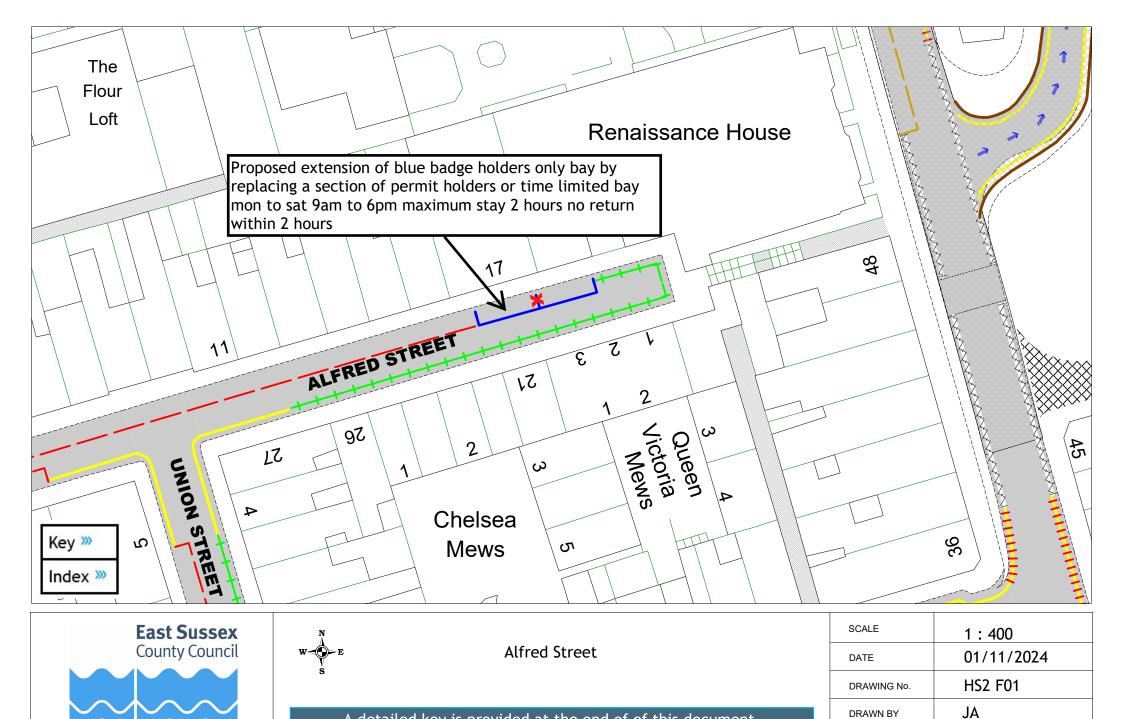
• You can call the team directly on

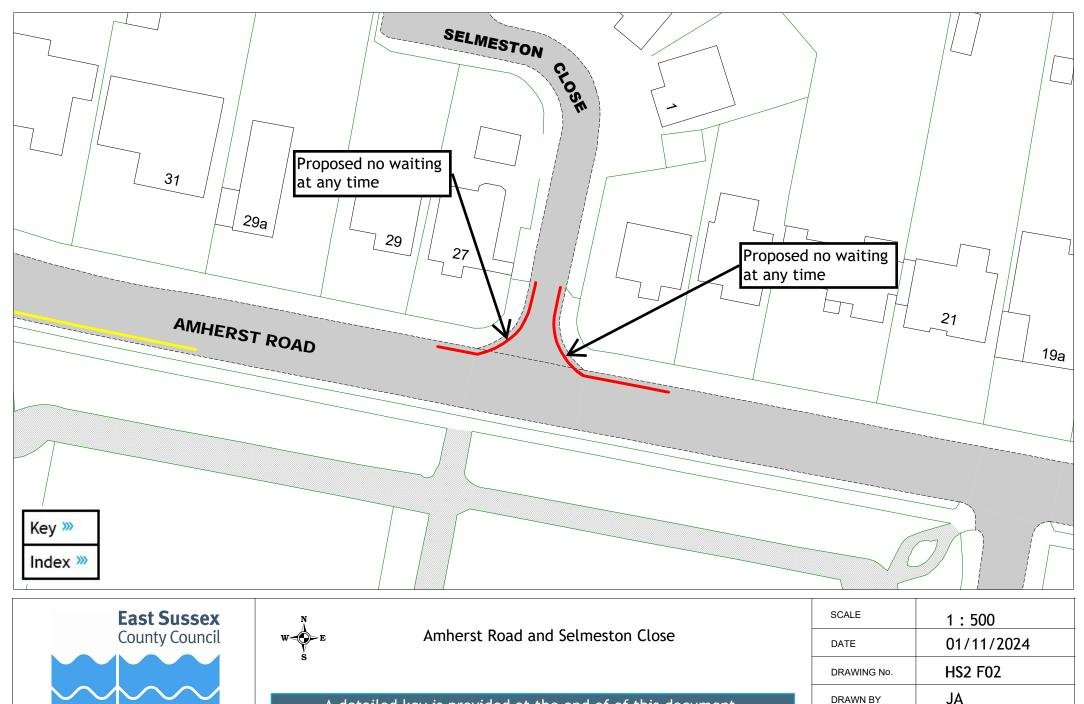
01323 466244

Drawings Index

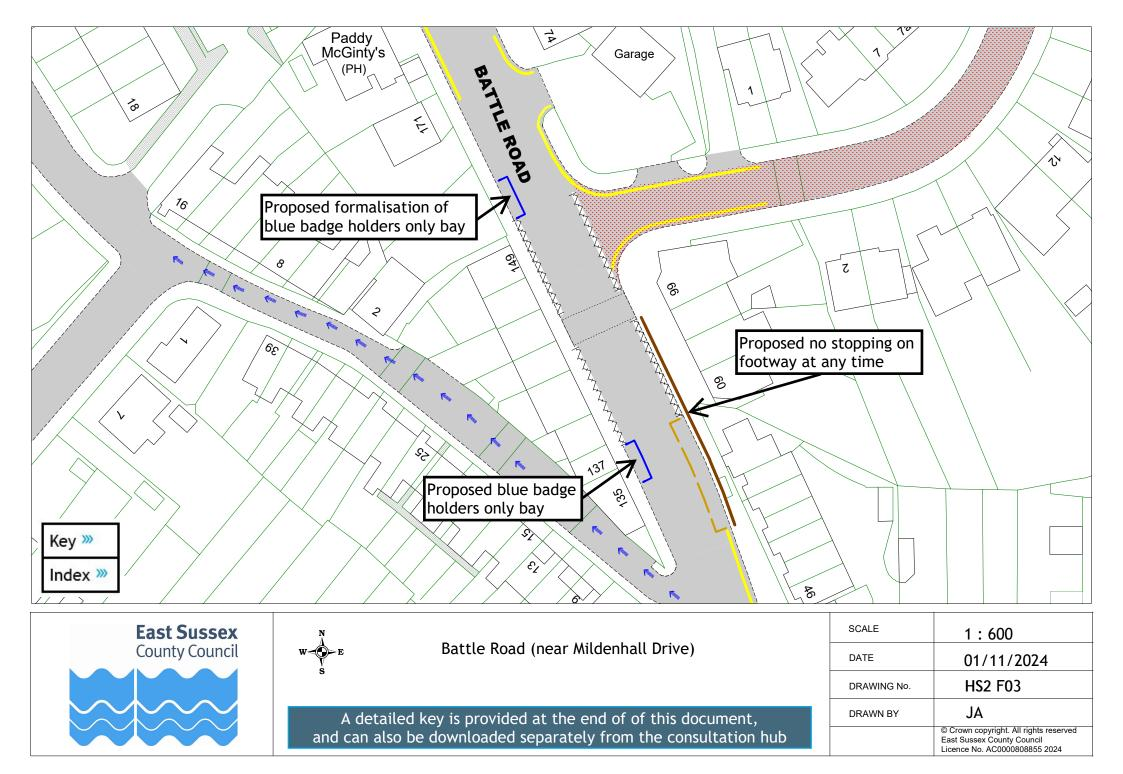
Drawing	Roads with changes
HS2 F01 ≫	Alfred Street
HS2 F02 »>>>	Amherst Road and Selmeston Close
HS2 F03 »	Battle Road (near Mildenhall Drive)
HS2 F04 ≫	Battle Road (opposite Kingsley Close)
HS2 F05 »	Bedford Road
HS2 F06 »	Blackman Avenue
HS2 F07 »	Bohemia Road
HS2 F08 »>>>	Burry Road
HS2 F09 »	Castle Hill Road
HS2 F10 »	Chambers Crescent
HS2 F11 ≫	Chapel Park Road and St John's Road
HS2 F12 »	Cornwallis Gardens and Holmesdale Gardens
HS2 F13 »	Denmark Place
HS2 F14 »»	Duke Road

Drawing	Roads with changes
HS2 F15 »	Frederick Road and Coghurst Road
HS2 F16 ≫	Frederick Road and Farley Bank
HS2 F17 ≫	Fern Road
HS2 F18 ≫	High Street
HS2 F19 »>	Kent Road, Lincoln Close, Norfolk Drive and Northampton Drive
HS2 F20 ≫	Linton Road
HS2 F21 ≫	Newgate Road
HS2 F22 ≫	Rye Road
HS2 F23 ≫	Spring Street
HS2 F24 ≫	Sydney Close
HS2 F25 ≫	The Slides
HS2 F26 »	West Hill Road
HS2 F27 🎬	Western Road (opposite Marlborough House)
HS2 F28 »»	Western Road (opposite Alan Court)

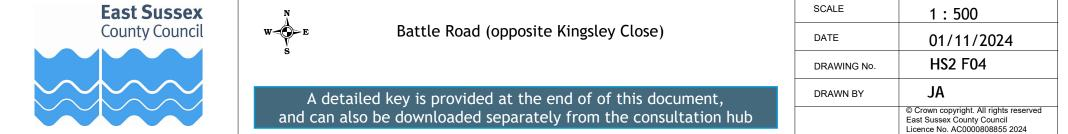


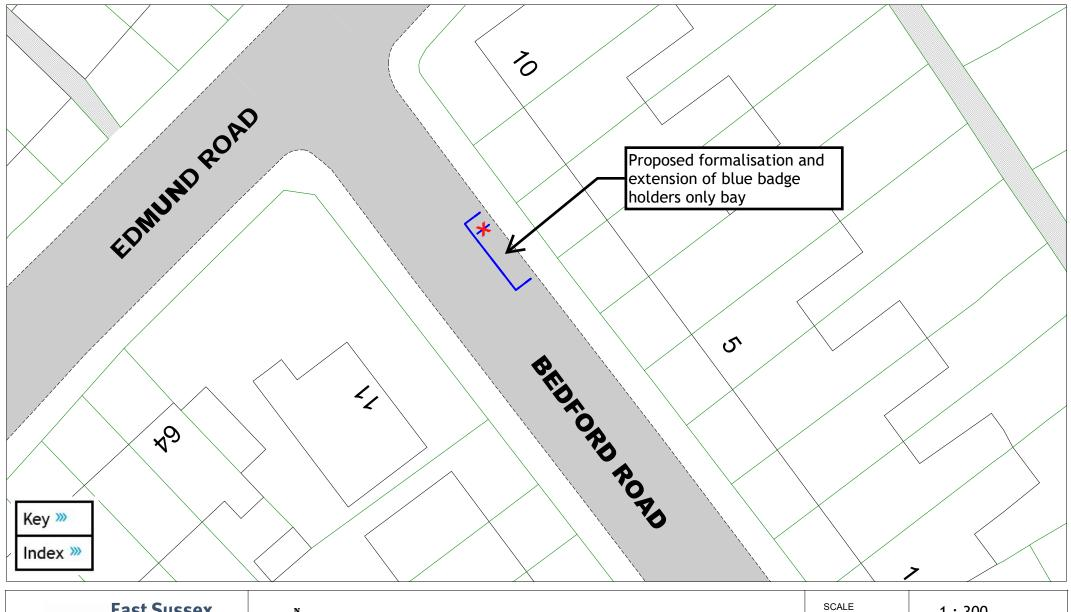


•••
© Crown copyright. All rights reserved
East Sussex County Council
Licence No. AC0000808855 2024

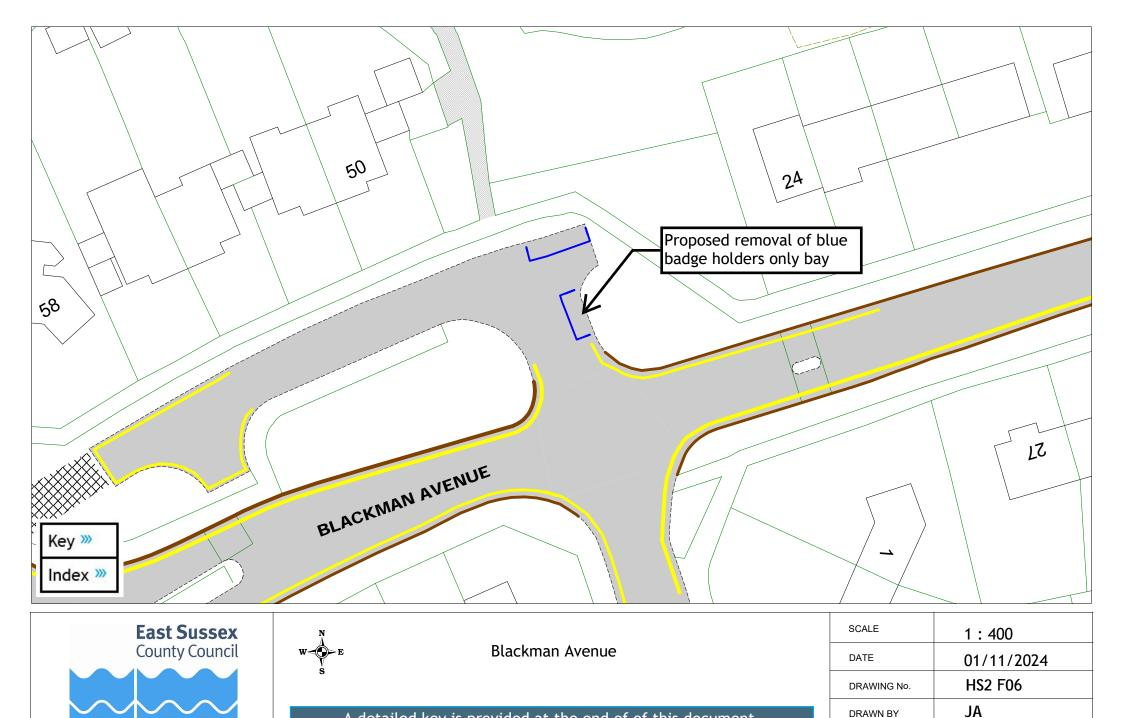


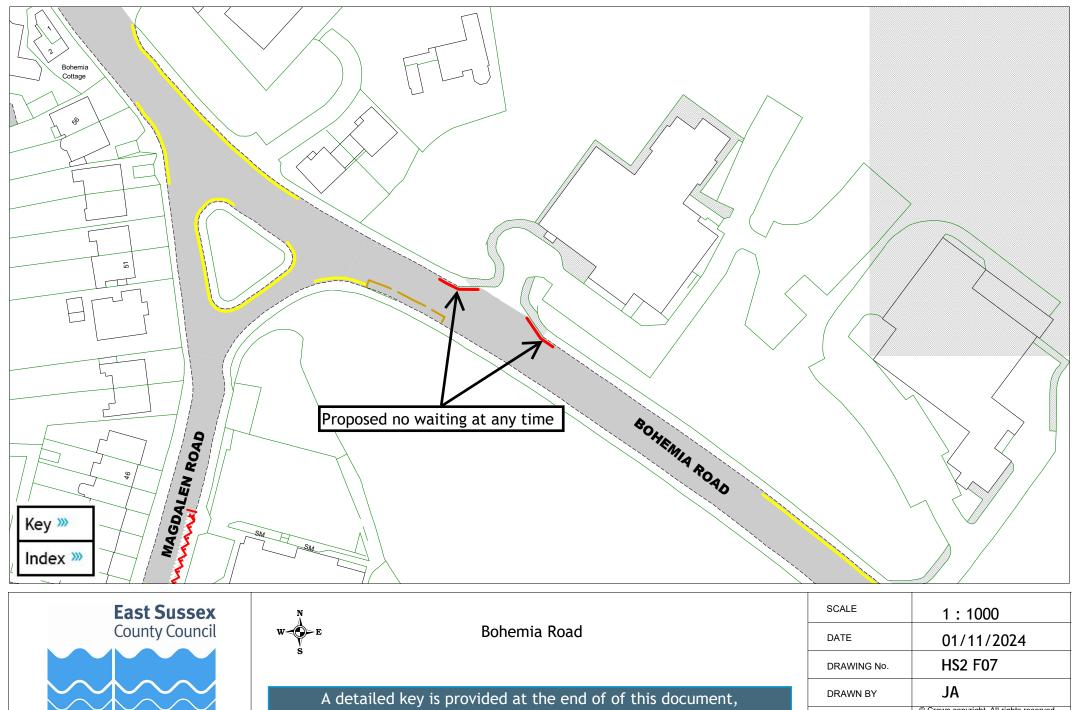




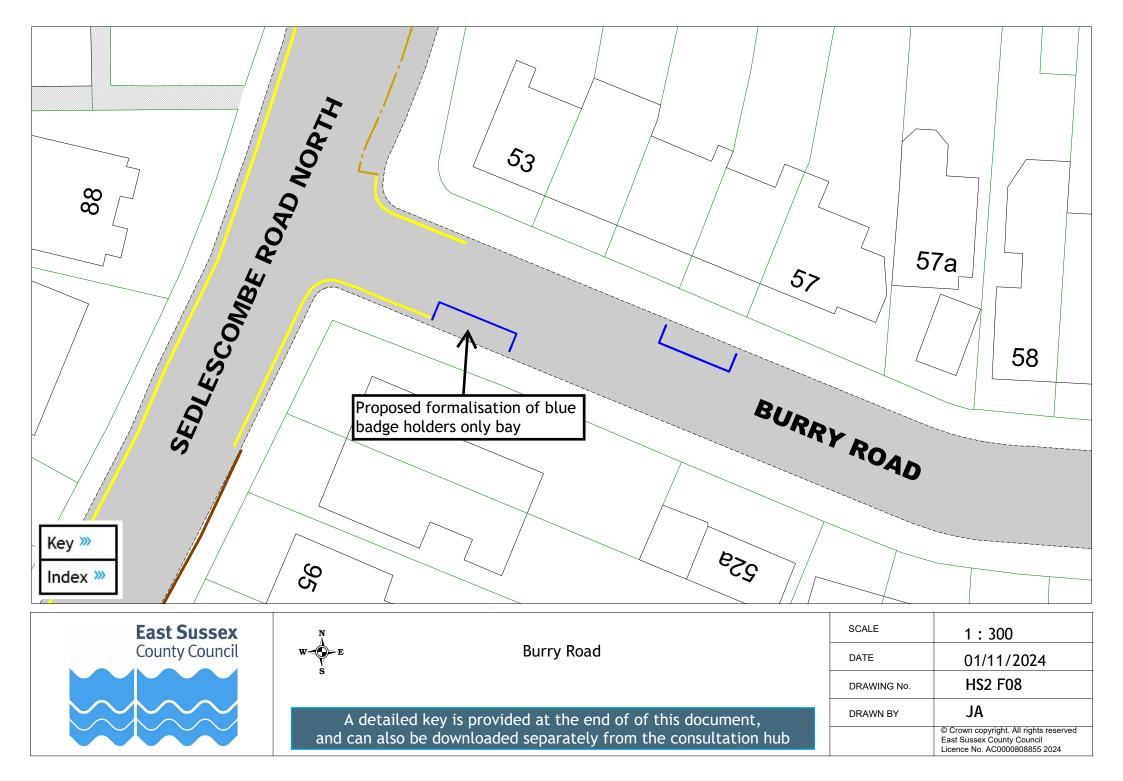


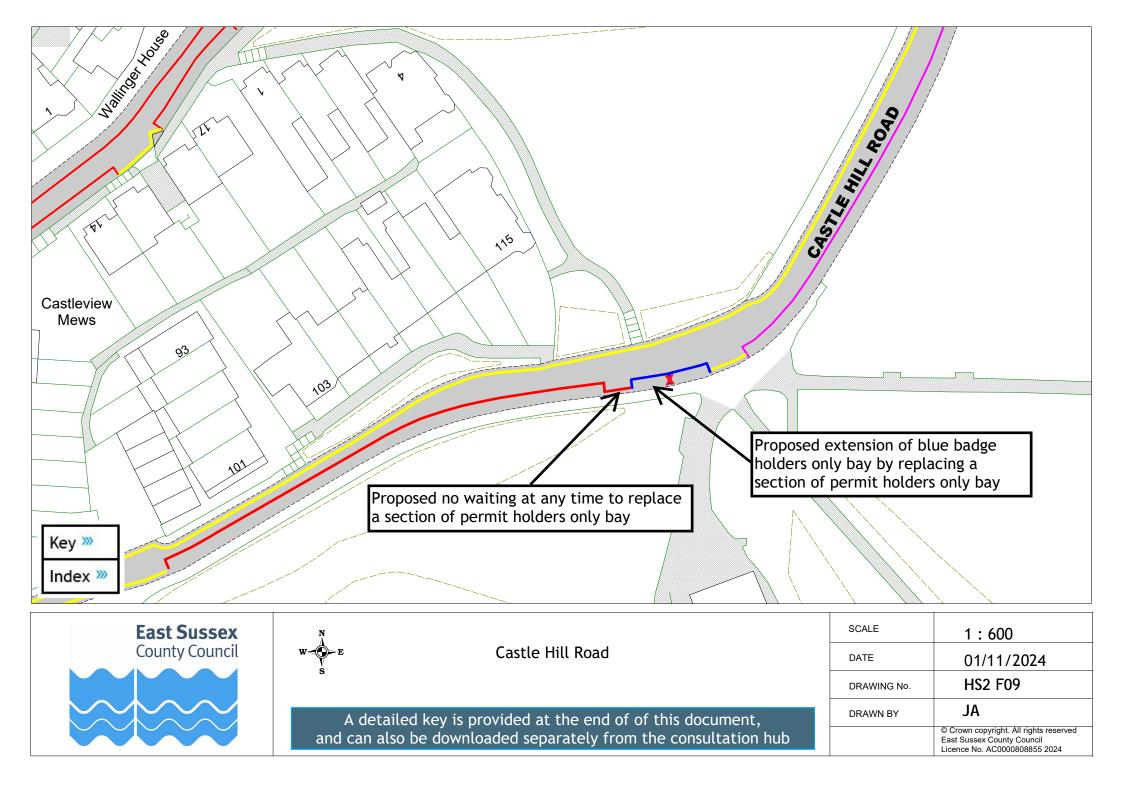
East Sussex County Council	W - E	Bedford Road	SCALE	1:300	
,	W V E		DATE	01/11/2024	
	3		DRAWING No.	HS2 F05	
	A detail	ed key is provided at the end of of this document,	DRAWN BY	JA	
	and can also	b be downloaded separately from the consultation hub		© Crown copyright. All rights reserved East Sussex County Council Licence No. AC0000808855 2024	

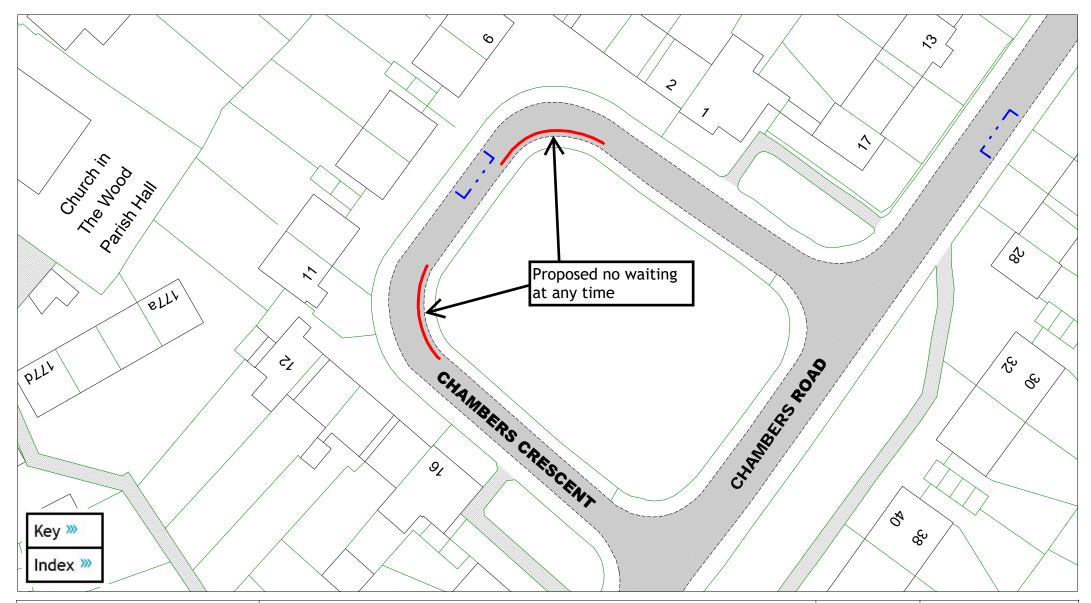




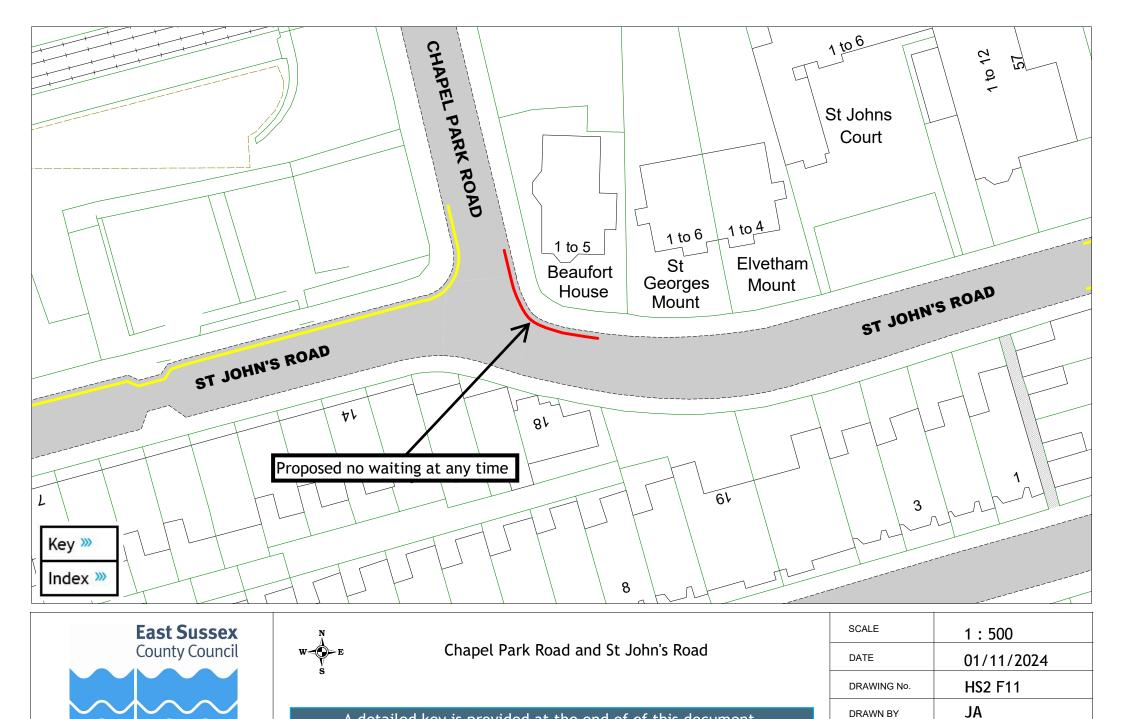
and can also be downloaded separately from the consultation hub

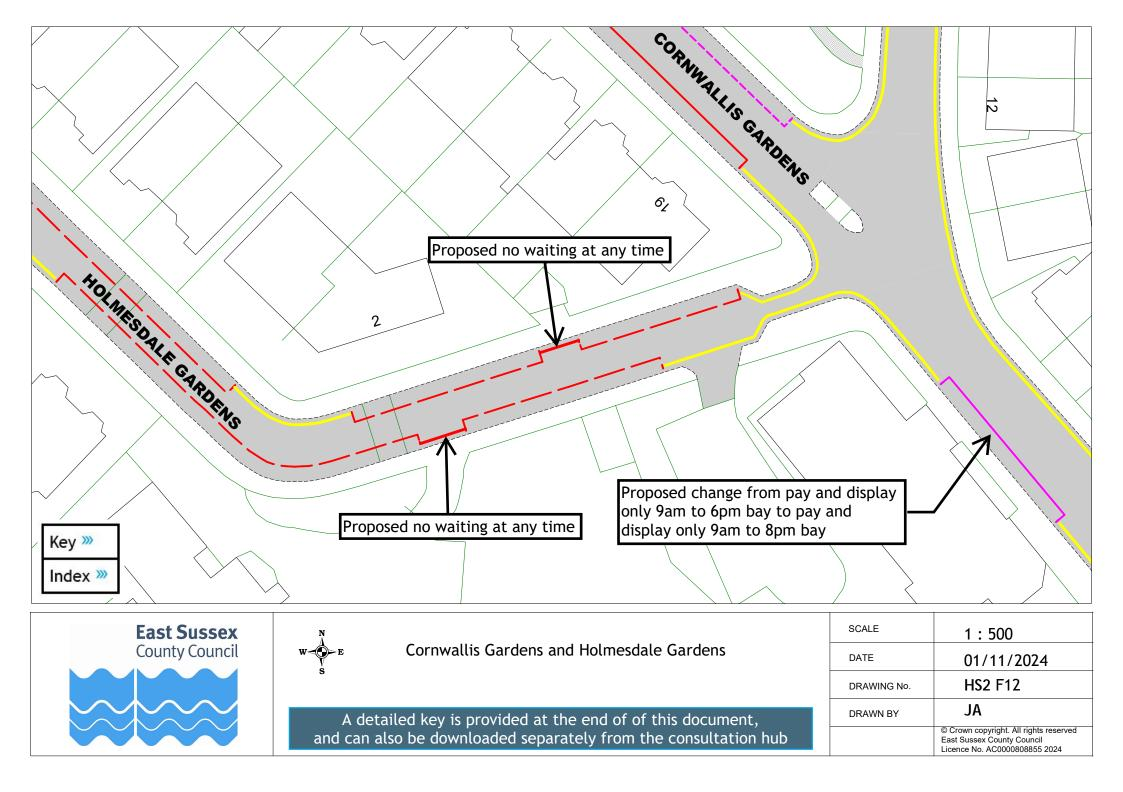


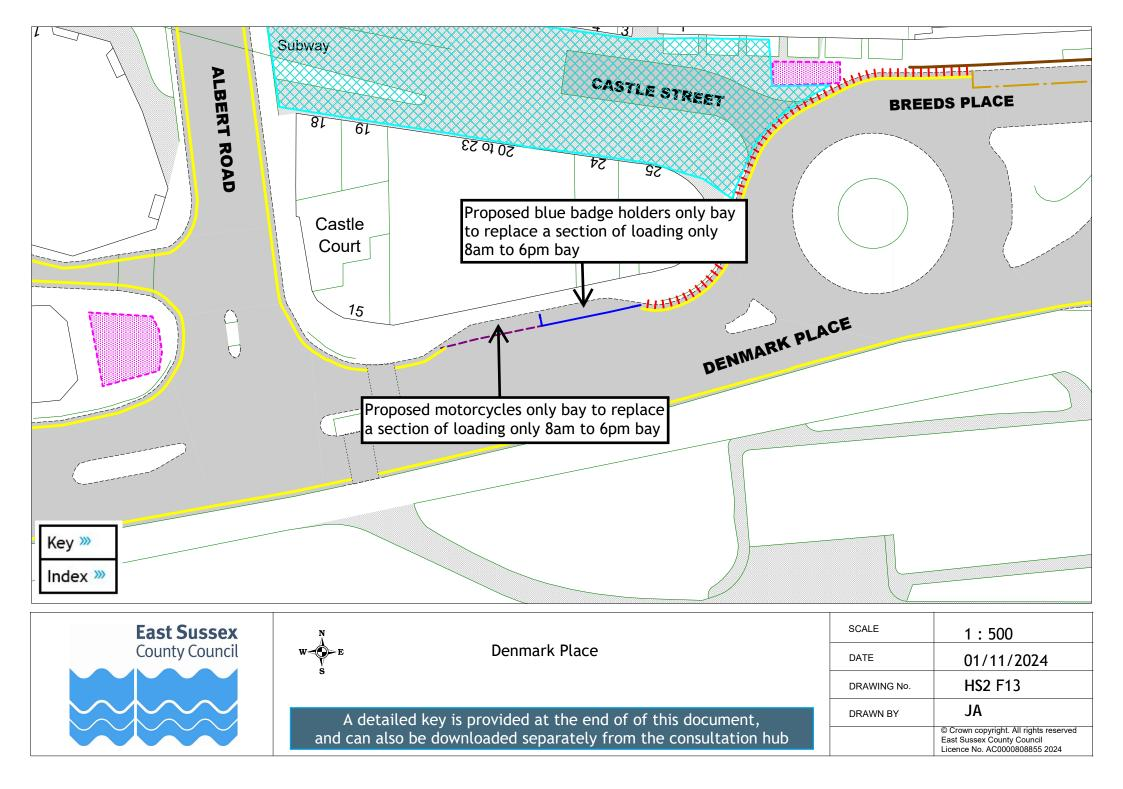


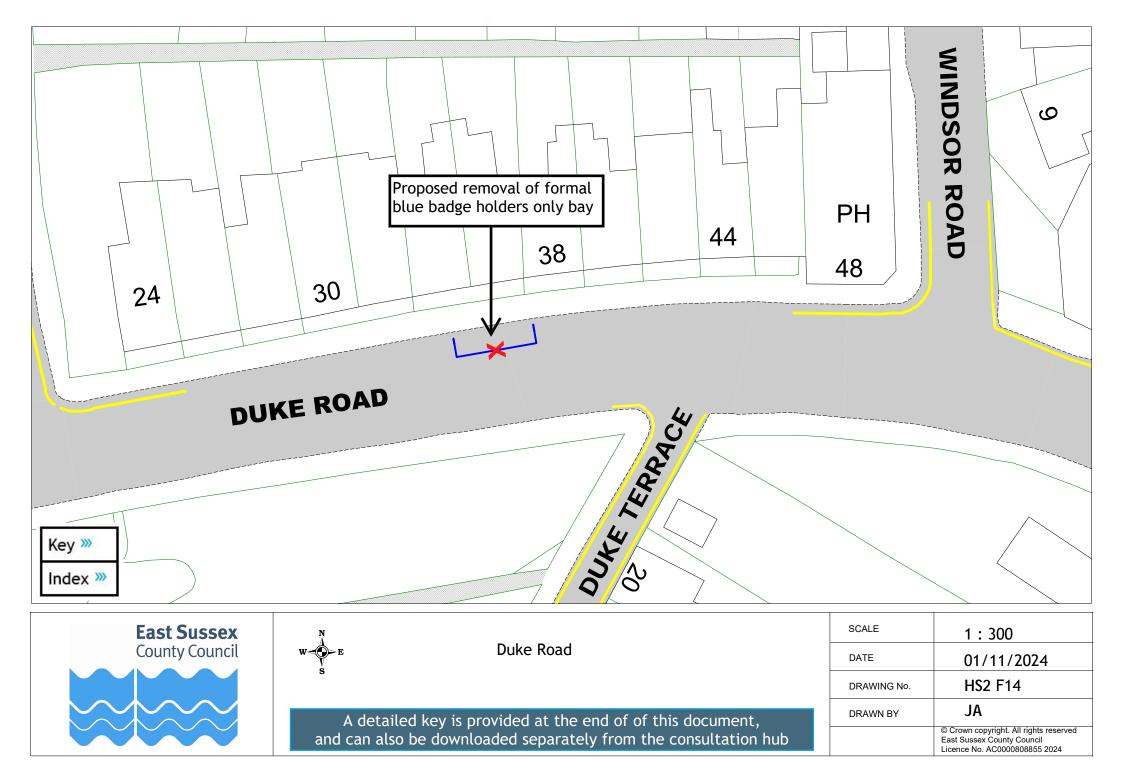


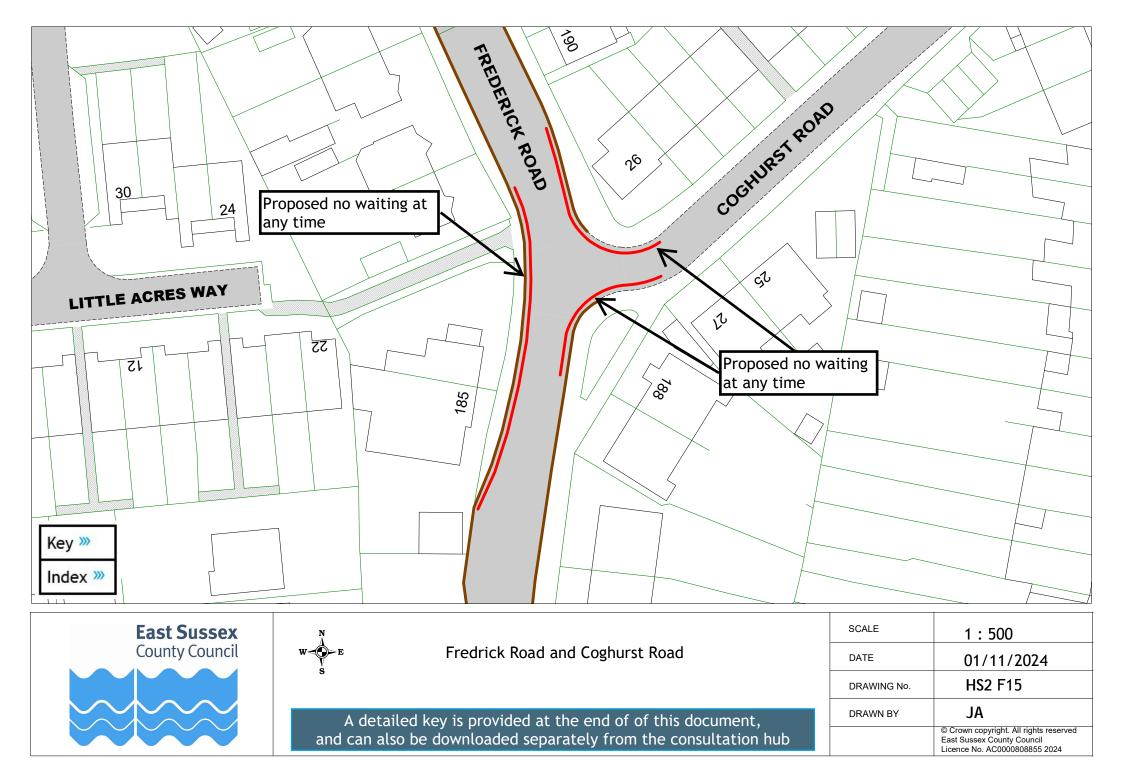
East Sussex	N A	SCALE	1:500
County Council	w-∲>-⊧ Chambers Crescent	DATE	01/11/2024
	5	DRAWING No.	HS2 F10
	A detailed key is provided at the end of of this document,	DRAWN BY	JA
	and can also be downloaded separately from the consultation hub		© Crown copyright. All rights reserved East Sussex County Council Licence No. AC0000808855 2024

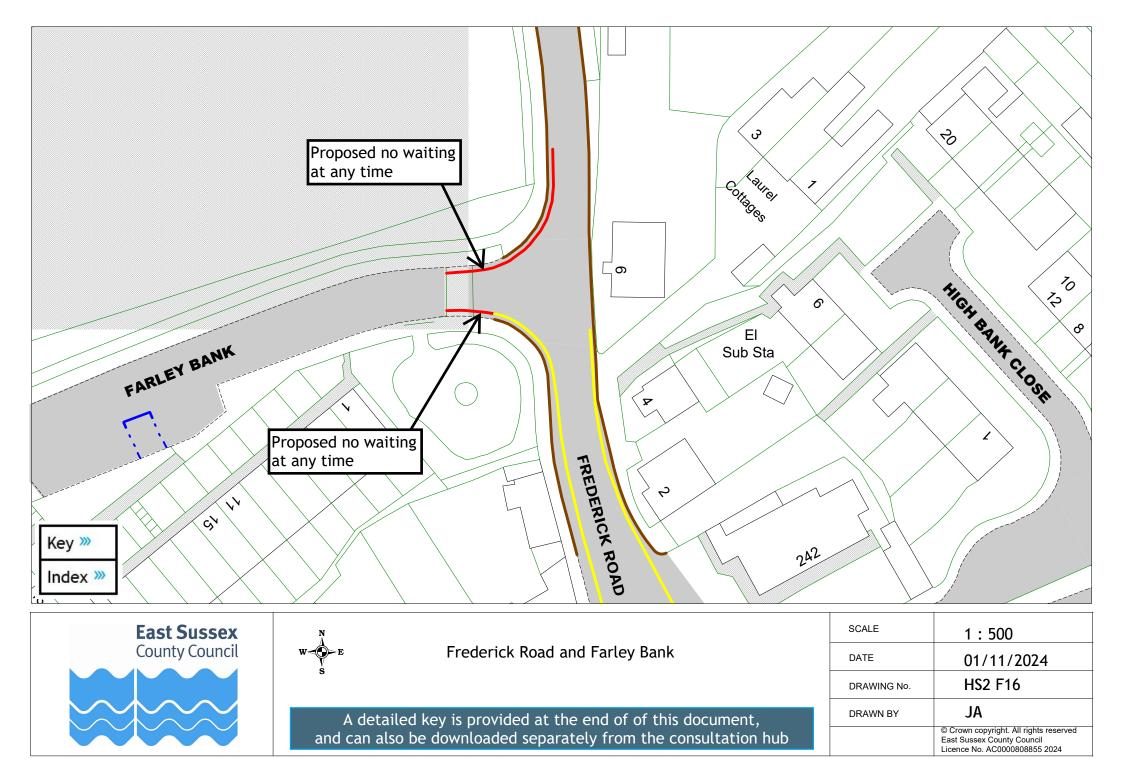


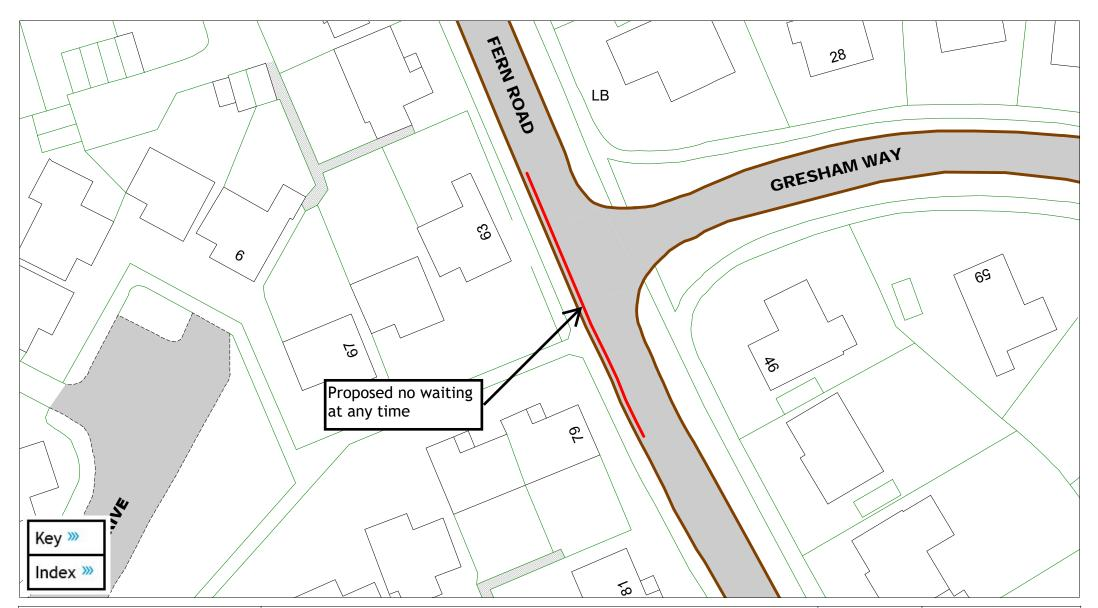




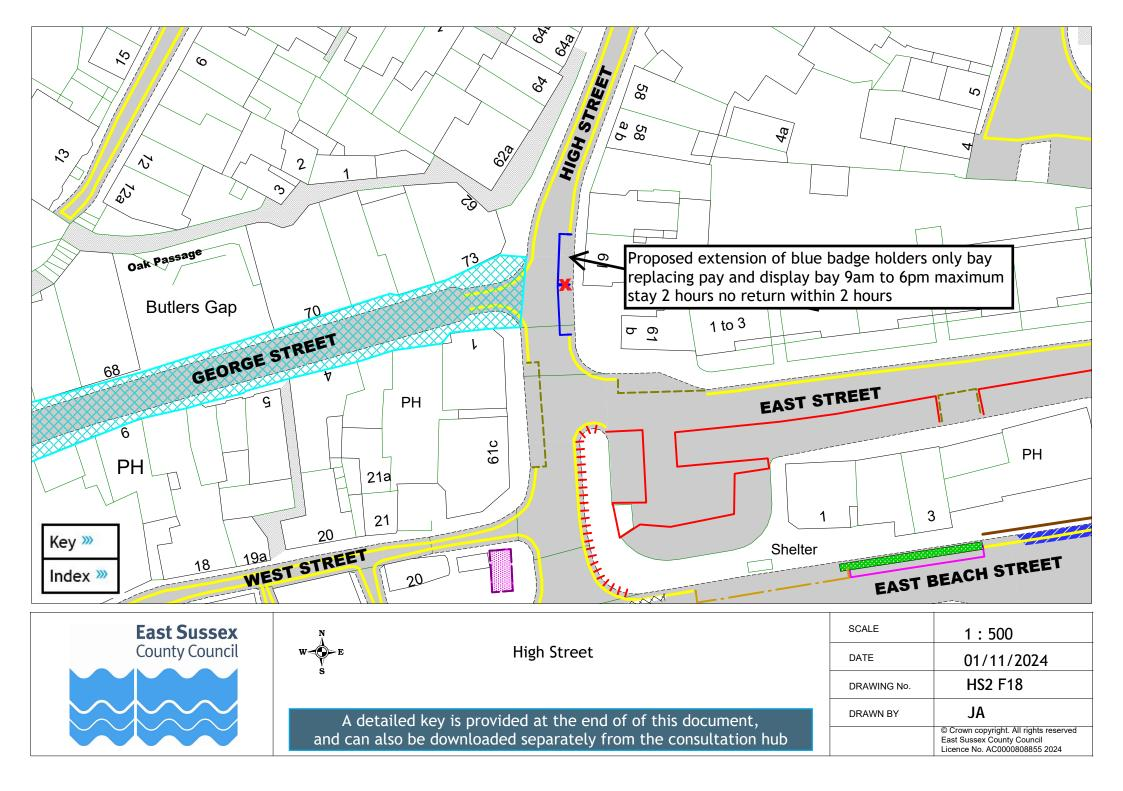


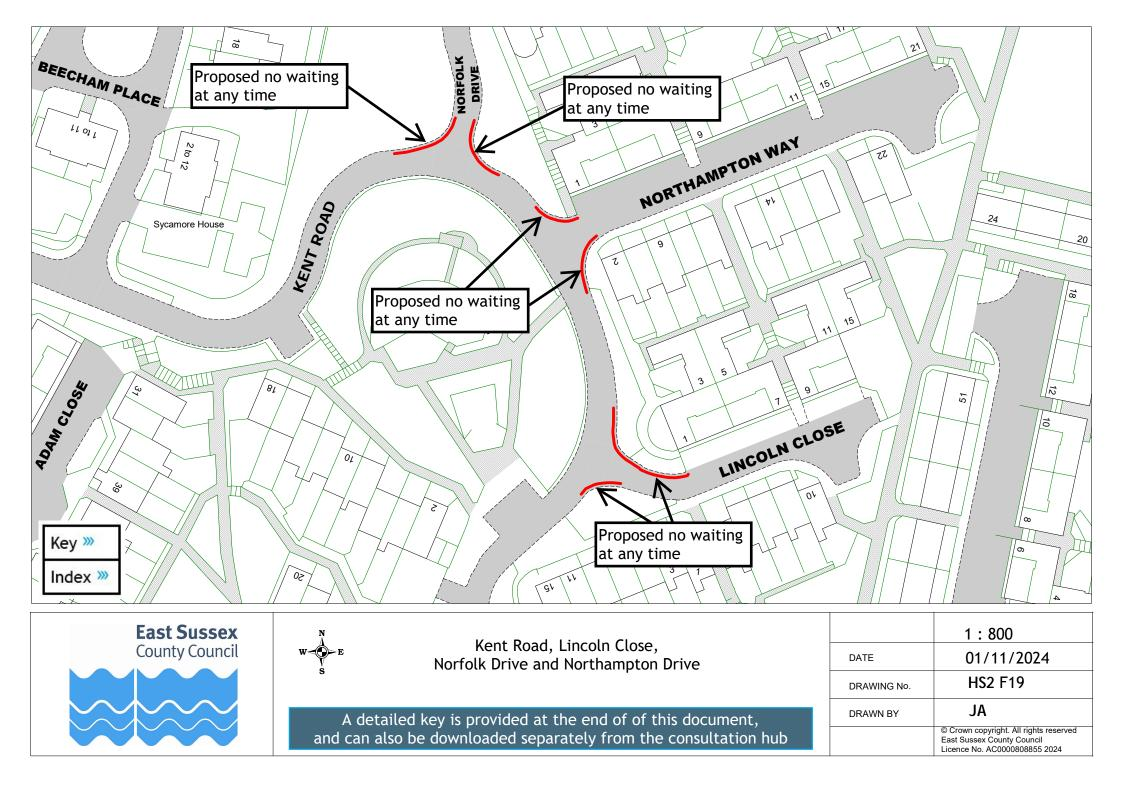


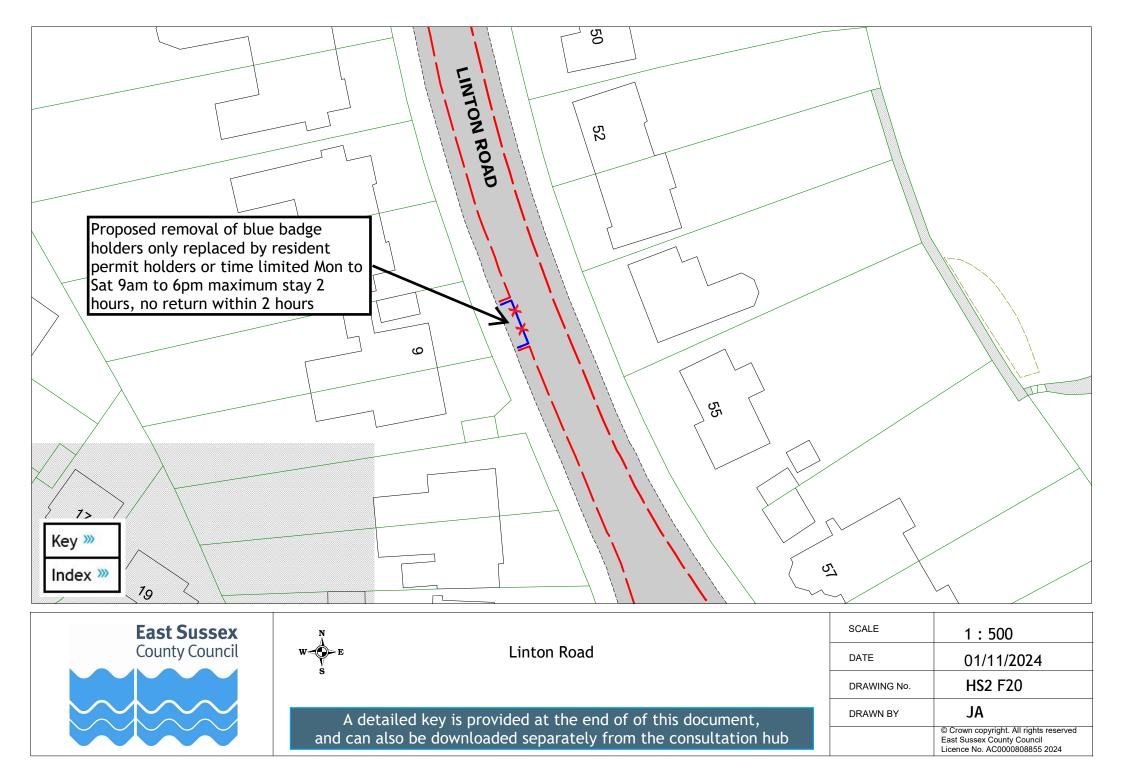


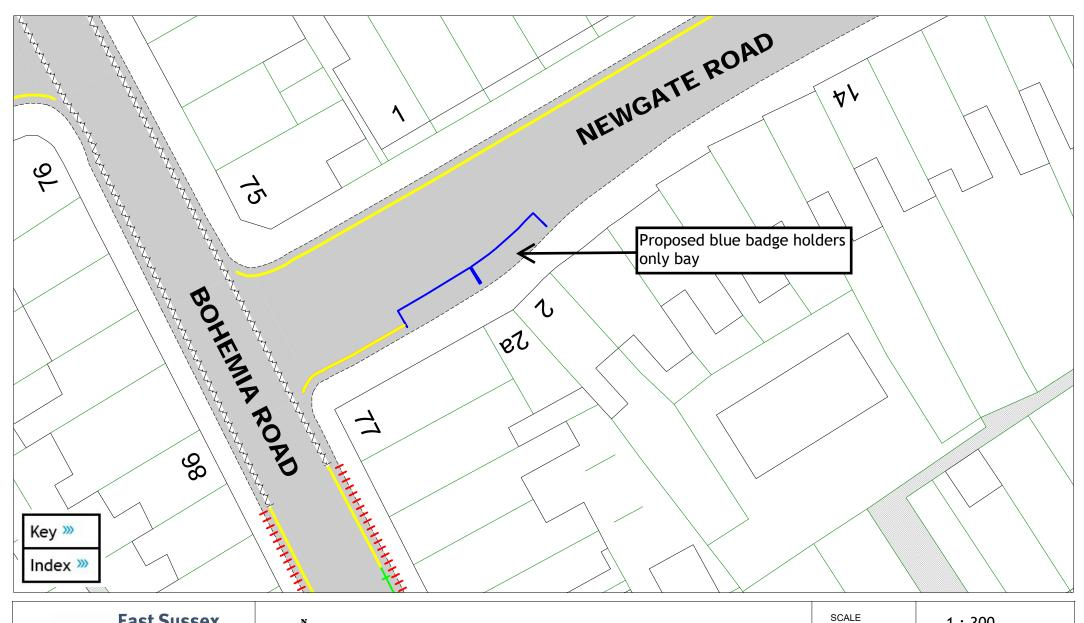


East Sussex	N Å			SCALE	1:500
County Council	W - E	Fern Road		DATE	01/11/2024
	5			DRAWING No.	HS2 F17
	A detail	ed key is provided at the end of of this document	t.	DRAWN BY	JA
		o be downloaded separately from the consultation	,		© Crown copyright. All rights reserved East Sussex County Council Licence No. AC0000808855 2024

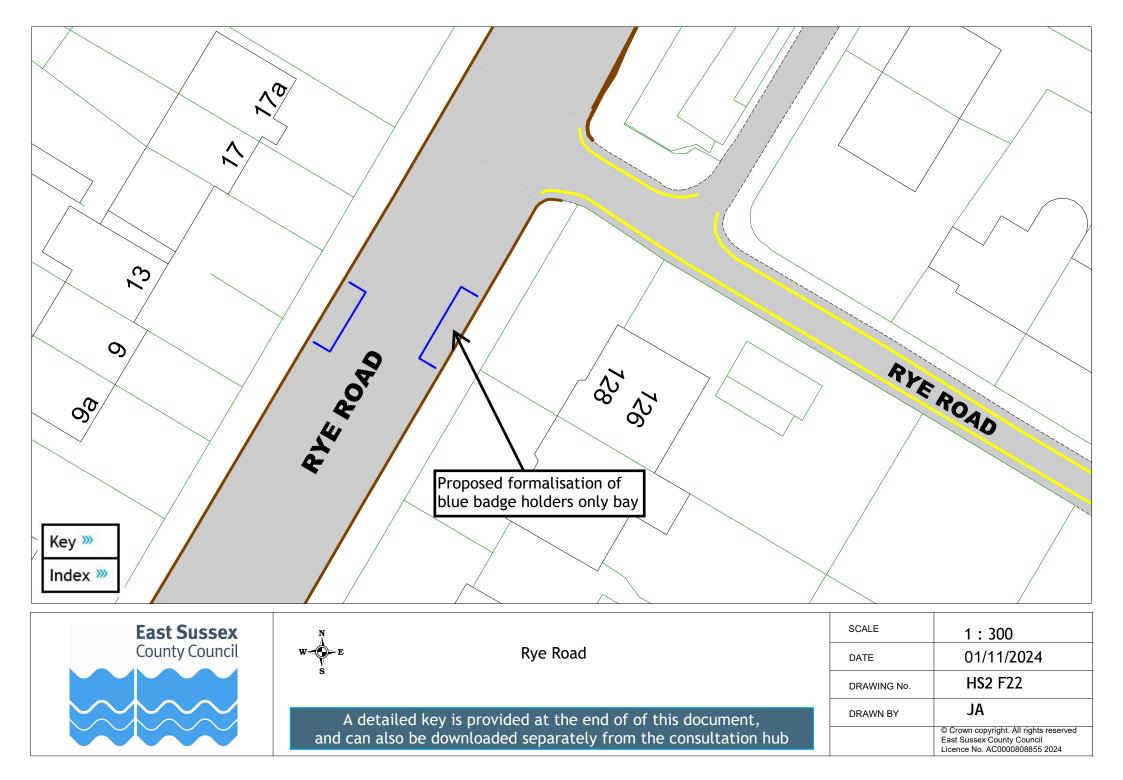


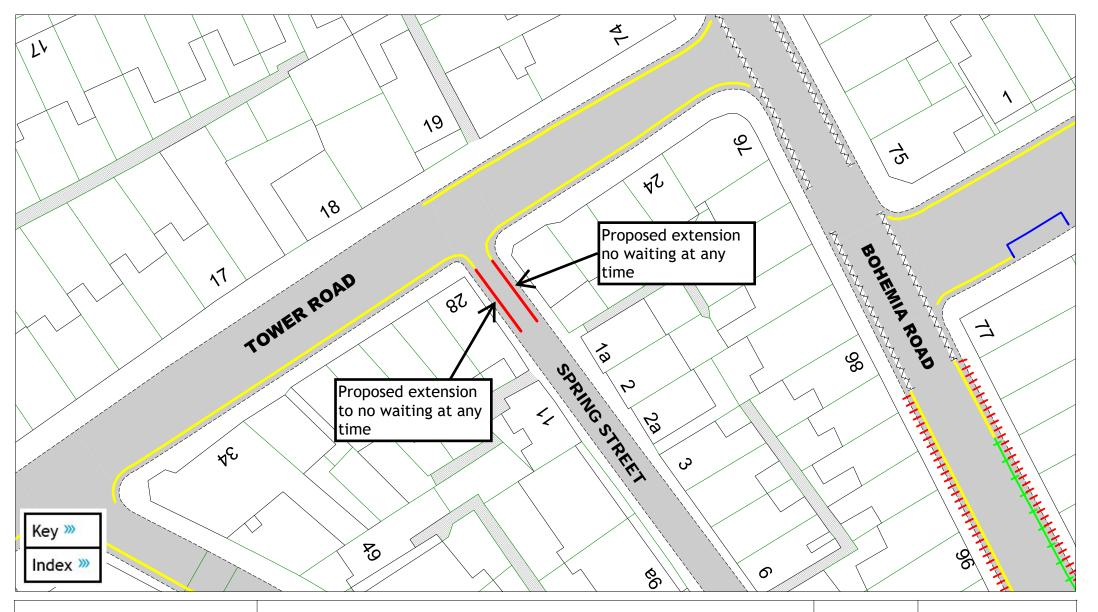




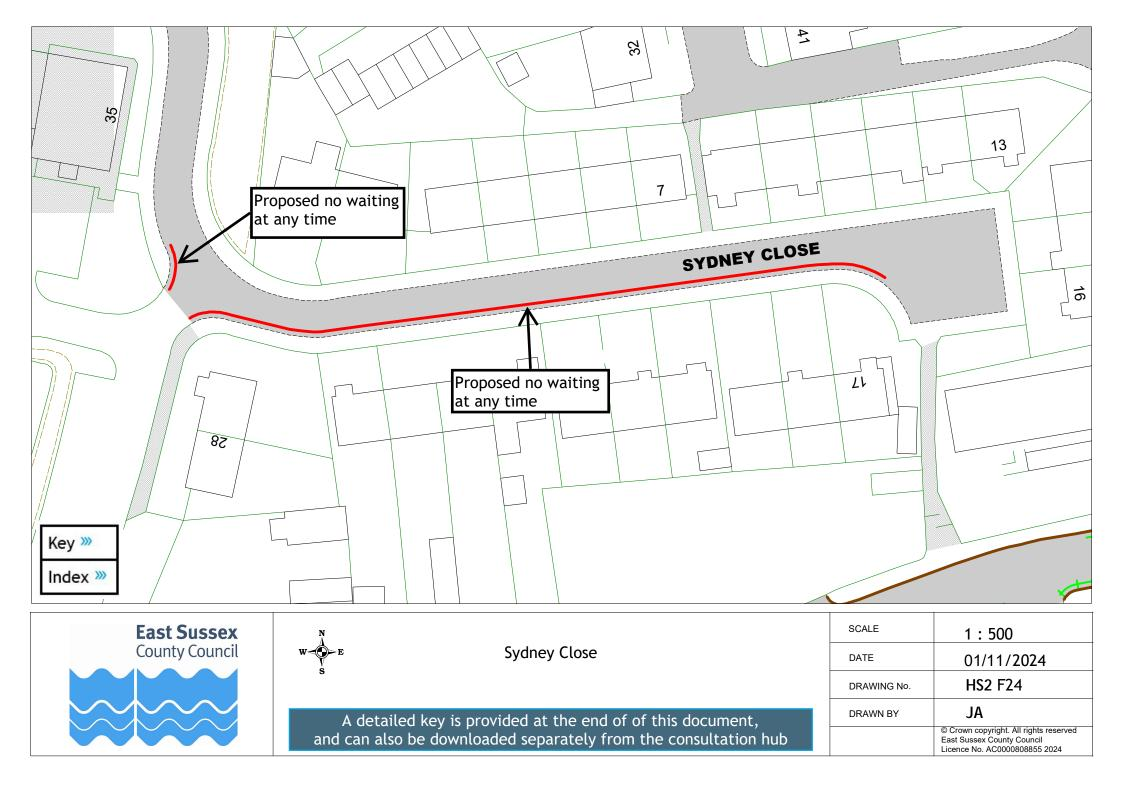


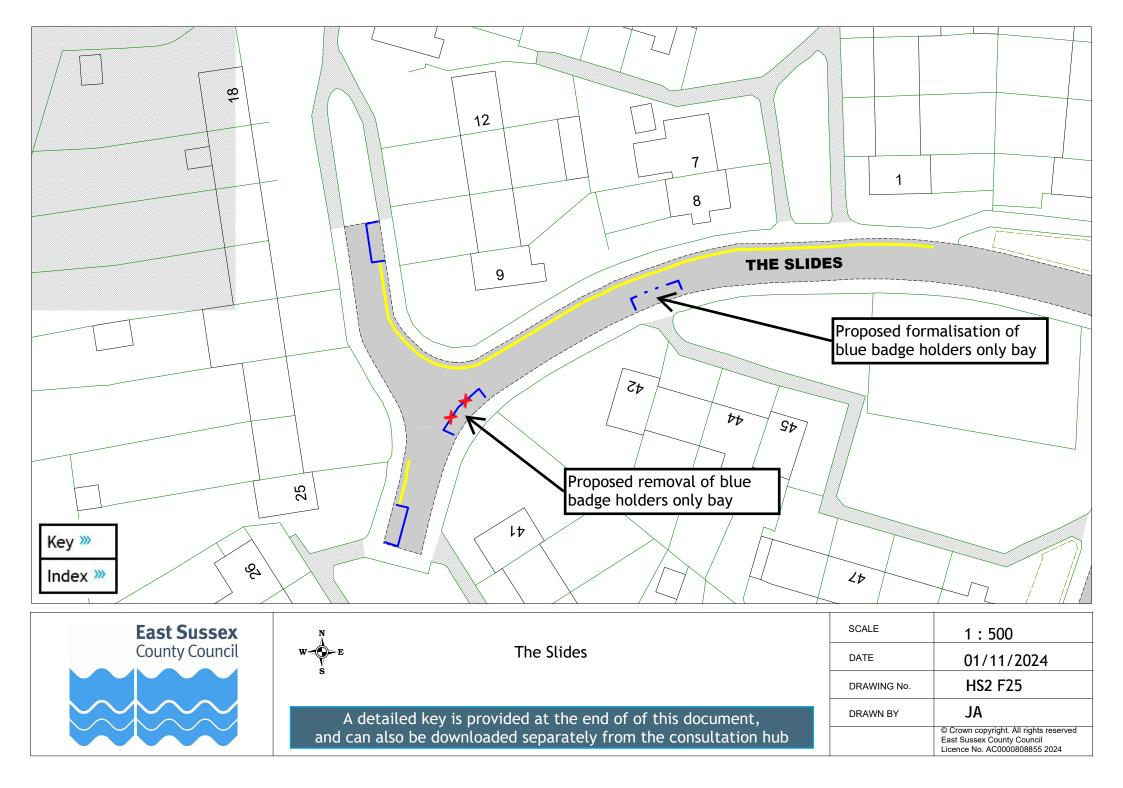
East Sussex	N A	SCALE	1:300
County Council	w Newgate Road	DATE	01/11/2024
	5	DRAWING No.	HS2 F21
	A detailed key is provided at the end of of this docume	ent, DRAWN BY	JA
	and can also be downloaded separately from the consultation		© Crown copyright. All rights reserved East Sussex County Council Licence No. AC0000808855 2024

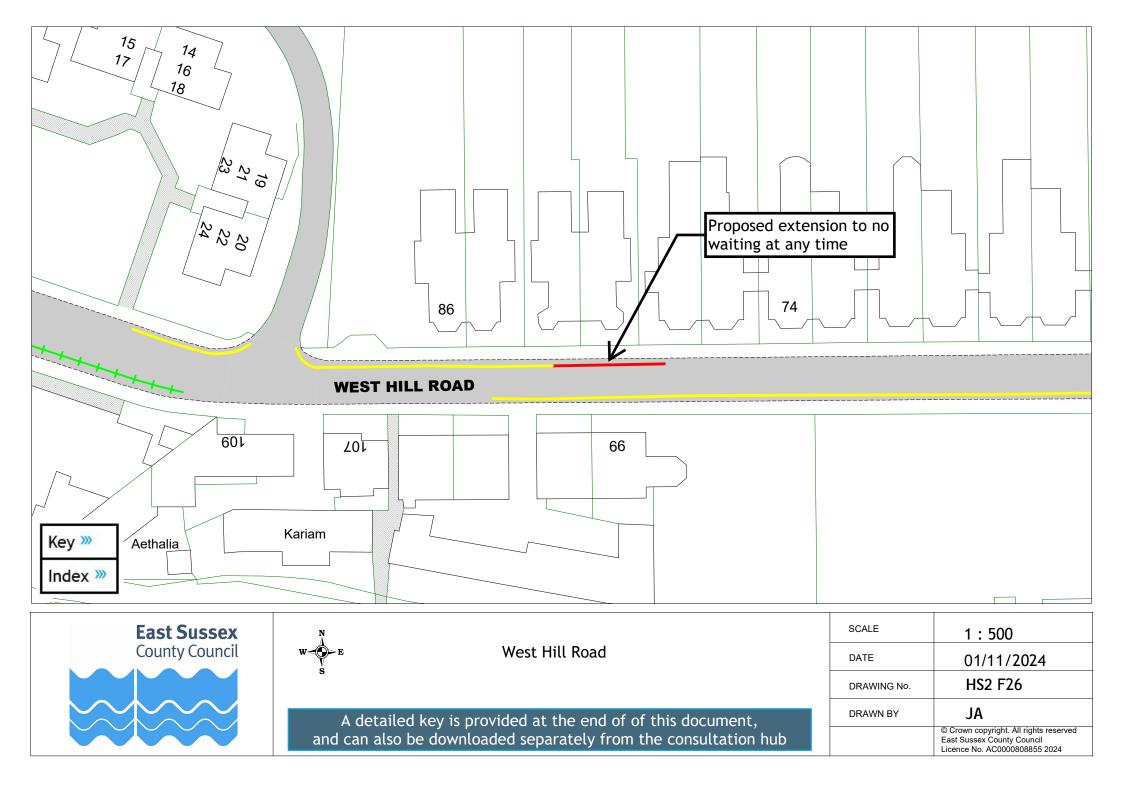


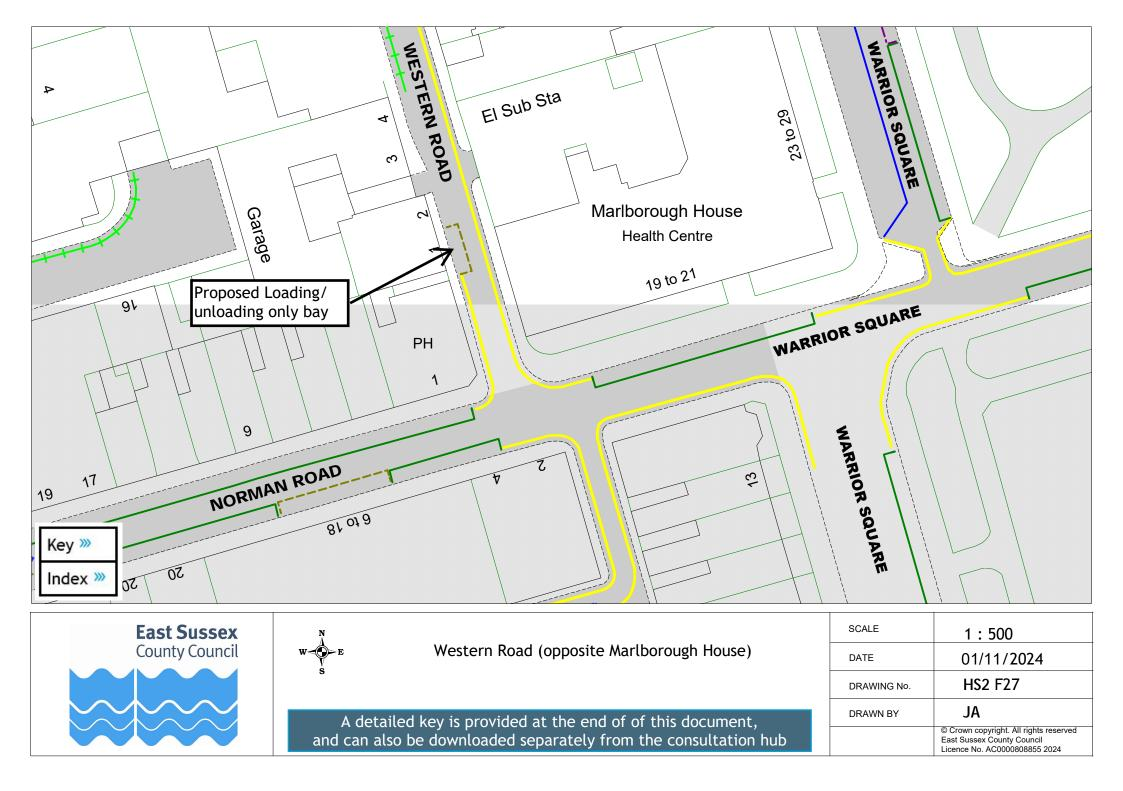


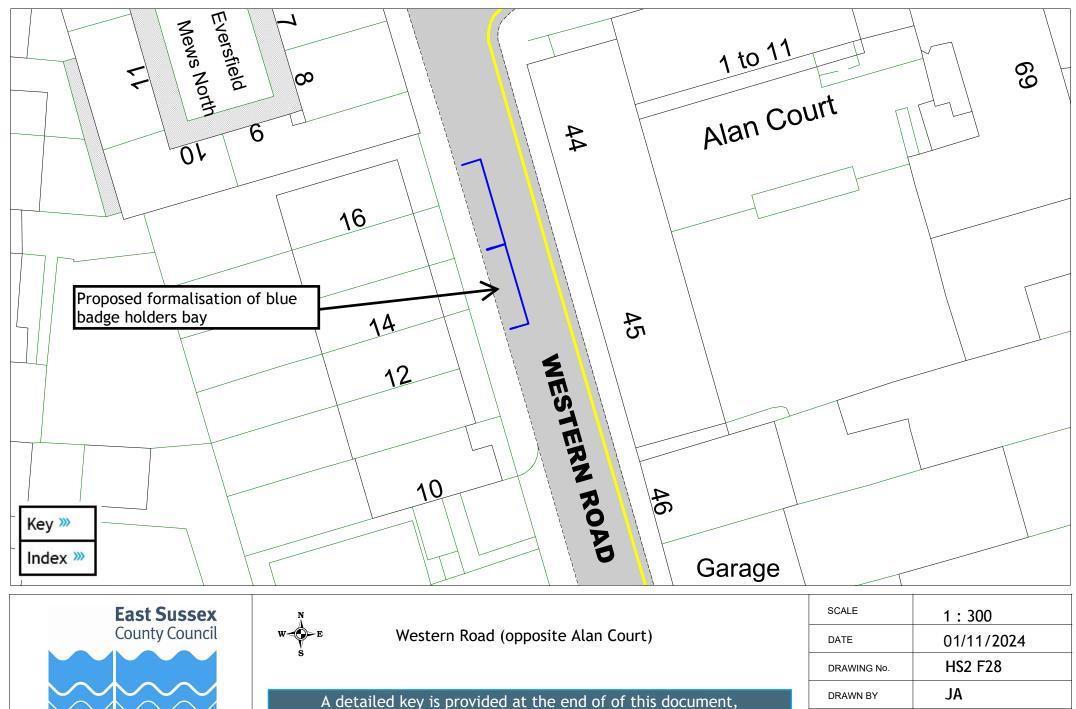
East Sussex	N A		SCALE	1:400	
County Council	W - E	Spring Street		DATE	01/11/2024
	5			DRAWING No.	HS2 F23
	A detaile	ed key is provided at the end of of this document,		DRAWN BY	JA
		be downloaded separately from the consultation h	nub		© Crown copyright. All rights reserved East Sussex County Council Licence No. AC0000808855 2024











and can also be downloaded separately from the consultation hub

	Advisory Blue Badge Holders Only		No Loading / Unloading
	Blue Badge Holders Only		No Loading / Unloading At Any Time
	Ambulances Only		No Stopping On Footway / Verge
	Bus Stop Clearway		No Waiting by motor caravans
	Bus Lanes	+++++++++++++++++++++++++++++++++++++++	No Waiting (single yellow line)
	Buses Only		No Waiting At Any Time (double yellow line)
	Business Permit Holders Only	++	No Waiting At Any Time by buses or HGV's
	Cycle Lanes		No Waiting by buses, PSVs, or HGVs
	Doctor Permit Holders Only		No Waiting except Taxis or
911111m	Echelon street parking spaces	•-•-•	Loading or Unloading Only (time dependent)
	Loading / Unloading Only		Parking Place
	Motorcycles Only (bay)		Pay And Display
	Motorcycles Only (area)		Pedestrian Crossing



Key To Restriction Types Hastings Parking Review

This key can also be downloaded separately from the consultation hub

Page 1 of 2

Index »

	Pedestrian Zone	 Resident Permit Holders Only
	Permit Holders Only	 Resident Permit Holders or Time Limited
	Permit Holders or Time Limited	
	Permit Holders or Pay and Display	Route for Buses, Cycles and Taxis Only
	Police Vehicles Only	 School Keep Clear
***********	Prohibition of Driving	 Taxis Only
	Prohibition of Heavy Commercial Vehicles	 Time Limited
	Prohibition Of Motor Vehicles	
	Prohibition of Traffic except for access	

