Hastings Parking Review 2022-2023

Formal Consultation

Approved Changes

Drawings

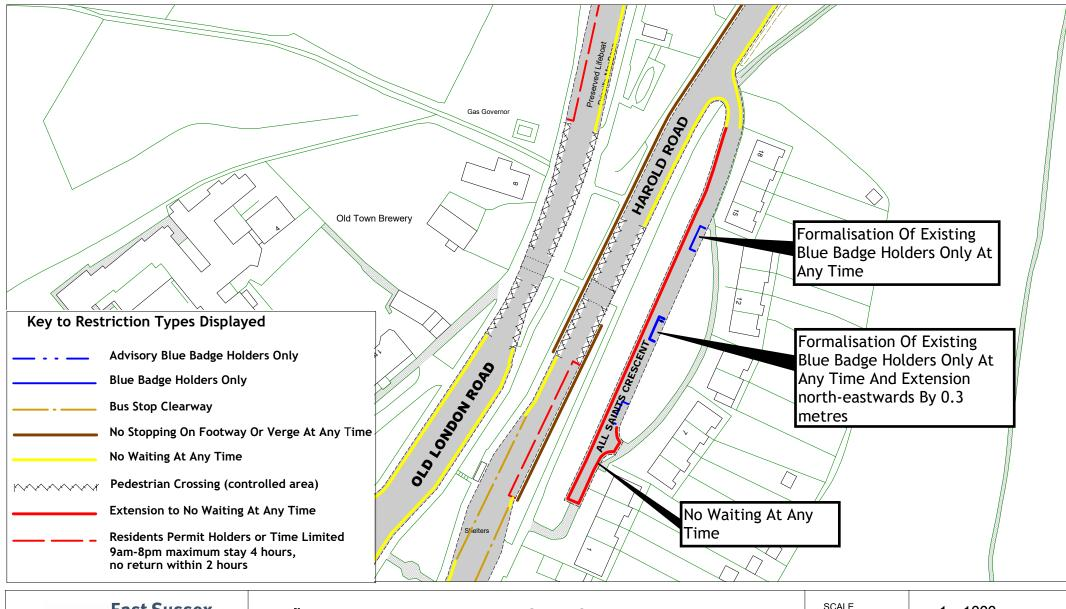


eastsussex.gov.uk

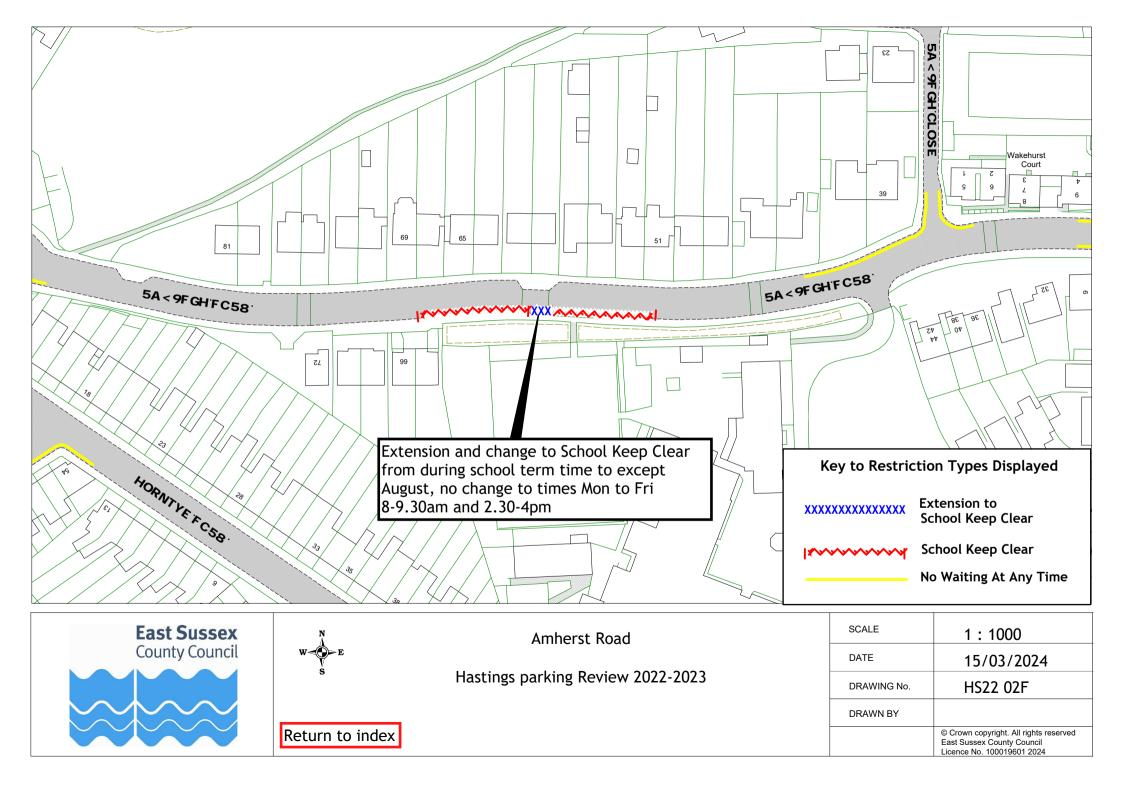
Hastings Parking Review 2022-2023

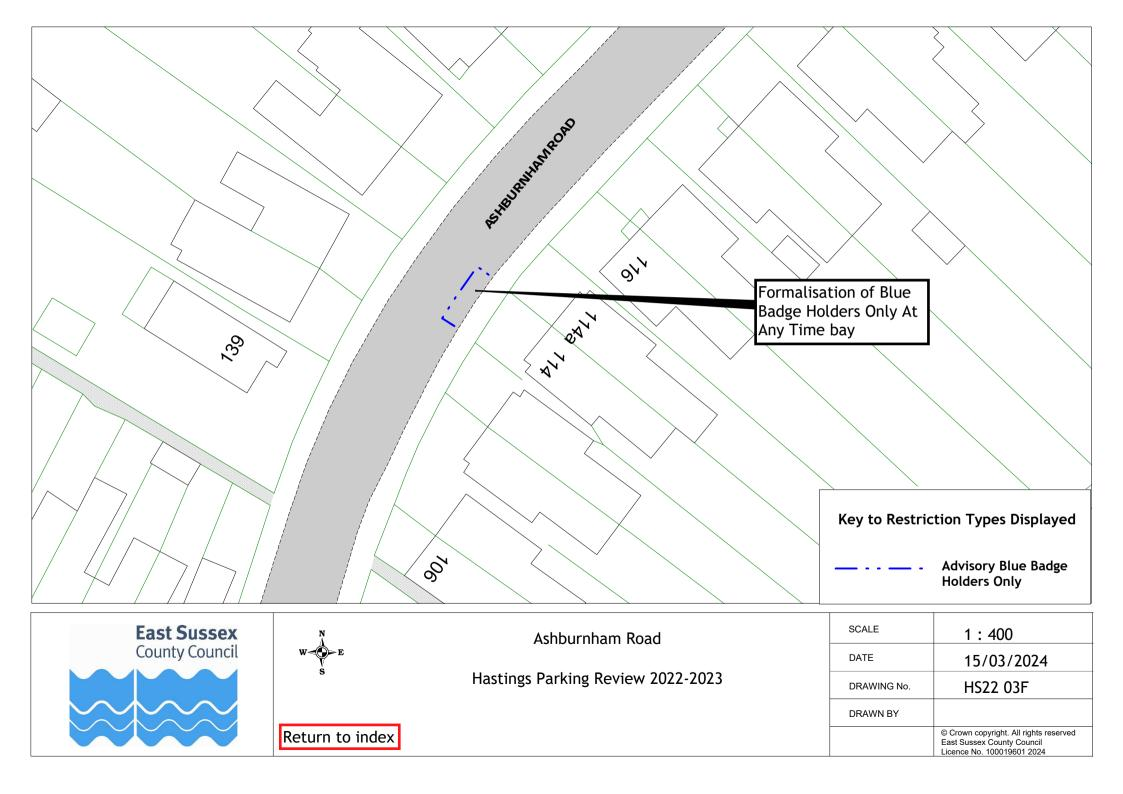
Formal consultation drawings

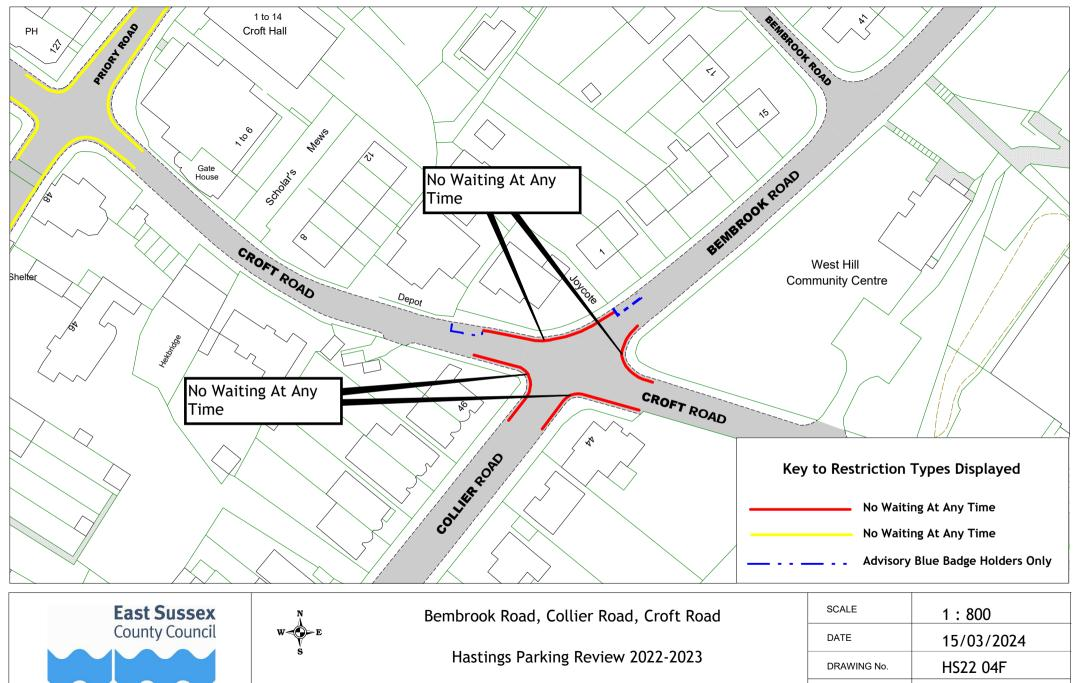
	Format consultation drawings						
	Road Name	Drawing No.	Drawing No.				
1	All Saints Crescent	HS22 01F					
2	Amherst Road	HS22 02F					
3	Ashburnham Road	HS22 03F					
4	Bembrook Road	HS22 04F					
5	Bodiam Drive	HS22 05F					
6	Bohemia Road	HS22 06F					
7	Brightling Road	HS22 07F					
8	Castledown Avenue	HS22 08F					
9	Chapel Park Road	HS22 06F					
10	Church In The Wood Lane	HS22 09F					
11	Collier Road	HS22 04F					
12	Coghurst Road	HS22 10F					
13	Cornfield Terrace	HS22 06F					
14	Cornwallis Gardens	HS22 11F					
15	Croft Road	HS22 04F	HS22 12F				
16	Earl Street	HS22 13F					
17	Edmund Road	HS22 13F					
18	Exmouth Place	HS22 15F					
19	Fairlight Road	HS22 16F					
20	Githa Road	HS22 14F					
21	Godwin Road	HS22 14F					
22	Grand Parade	HS22 17F	HS22 18F				
23	Harley Shute Road	HS22 19F	11022 101				
24	Harold Road	HS22 20F					
25	Horntye Road	HS22 21F					
26	Hughenden Road	HS22 22F					
27	Little Ridge Avenue	HS22 23F					
28	Lower Park Road	HS22 24F					
29	Mann Street	HS22 13F					
30	Middle Road	HS22 07F					
31	Millward Road	HS22 25F					
32	Mount Road	HS22 26F					
33	Oban Road	HS22 27F					
34	Old London Road	HS22 16F					
35	Perth Road	HS22 27F					
36	Priory Road	HS22 28F					
37	Quebec Road	HS22 29F					
38	Queens Road	HS22 30F					
39	Robertson Terrace	HS22 31F					
40	Rymill Road	HS22 32F					
41	St Pauls Road	HS22 06F	HS22 37F				
43	Saxon Street	HS22 33F	IJLL JT				
44	Sea Road	HS22 34F					
45	Sedlescombe Road North	HS22 35F					
46	St Helens Crescent	HS22 36F					
47	Tackleway	HS22 37AF					
48	The Ridge	HS22 10F	HS22 38F				
49	Warrior Square	HS22 18F	1.522 501				
FO	Wallington Dlago	HS22 30F					
50	Whatlington Way	HS22 05F					
52	White Rock Road	HS22 39F					
53	Woodland Vale Road	HS22 40F					
E 4	Vark Cardana						
J-T	TORK Gardens	11522 301					



East Sussex	N A	All Saints Crescent	SCALE	1:1000
County Council	W - D E S	Hastings Parking Review 2022-2023	DATE	15/03/2024
			DRAWING No.	HS22 01F
			DRAWN BY	
	Return to index			© Crown copyright. All rights reserved East Sussex County Council Licence No. 100019601 2024





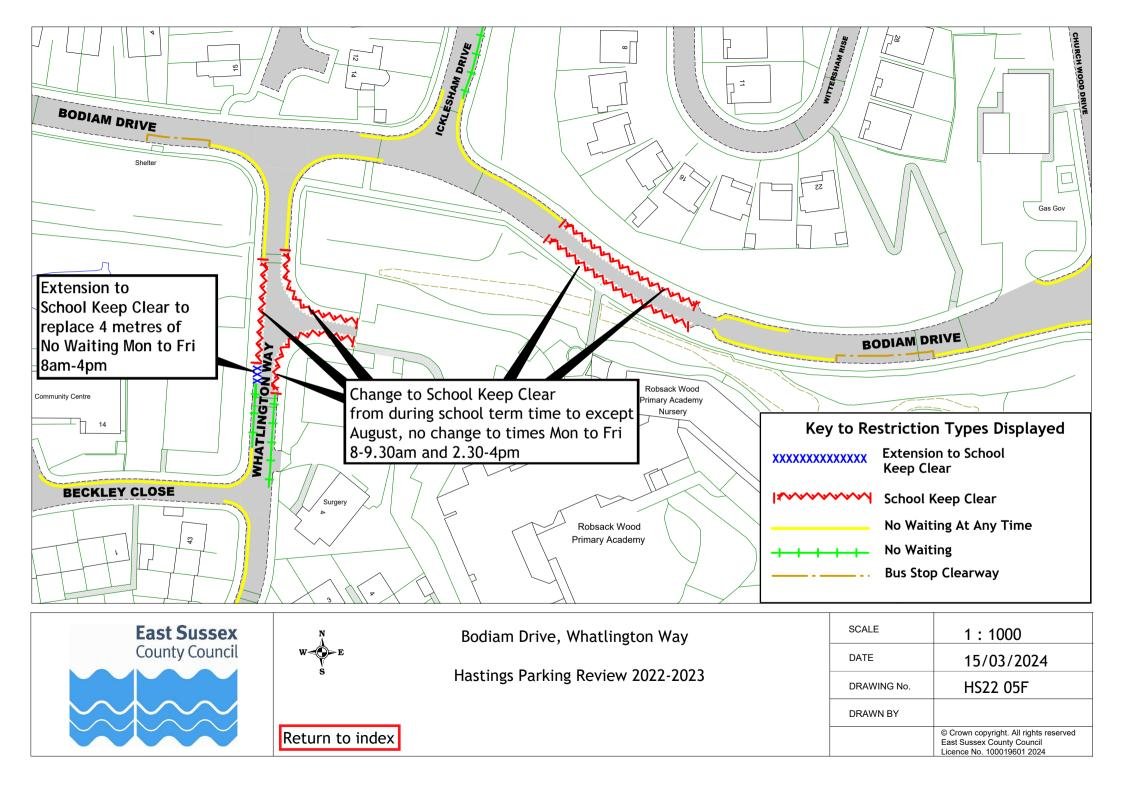


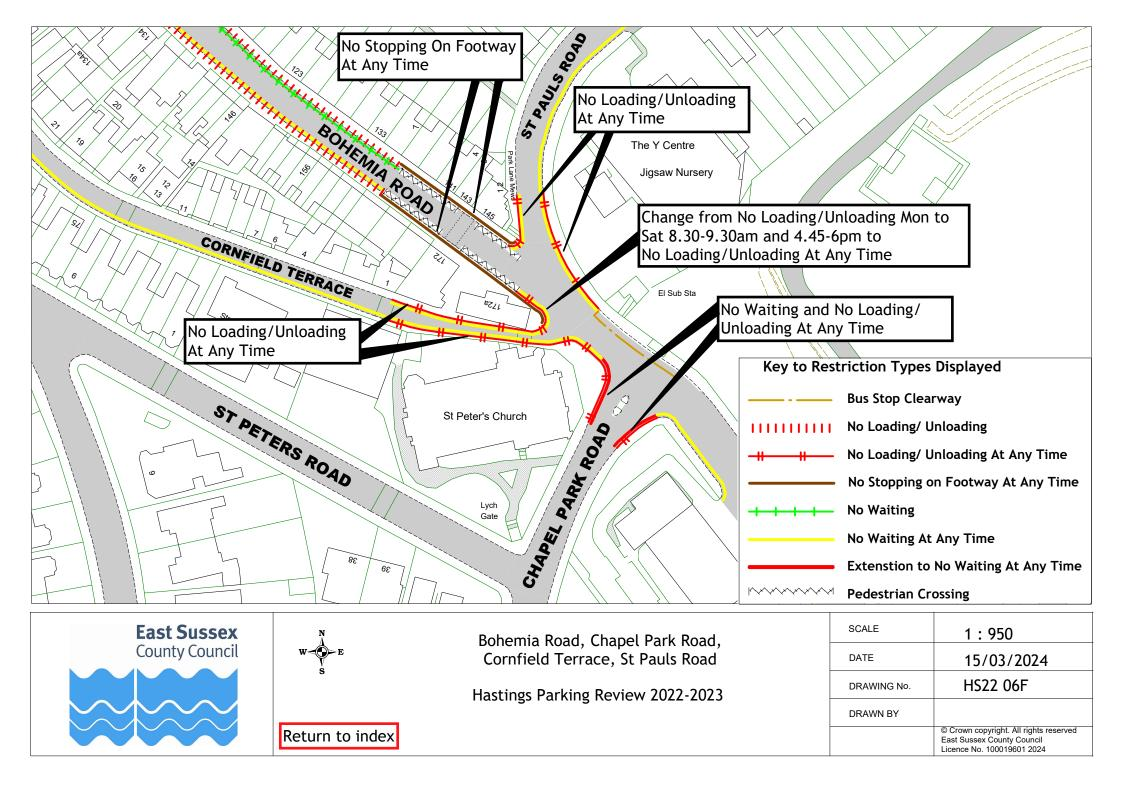
Return to index

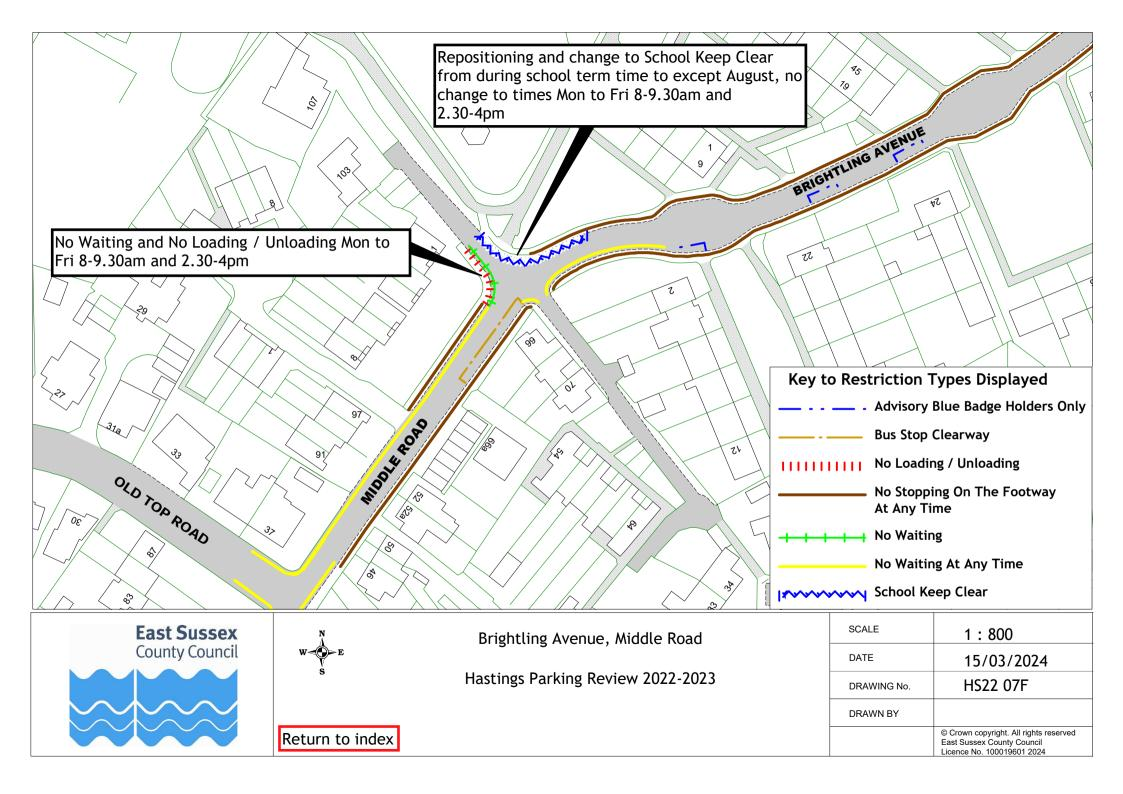
DRAWING No. HS22 04F
DRAWN BY

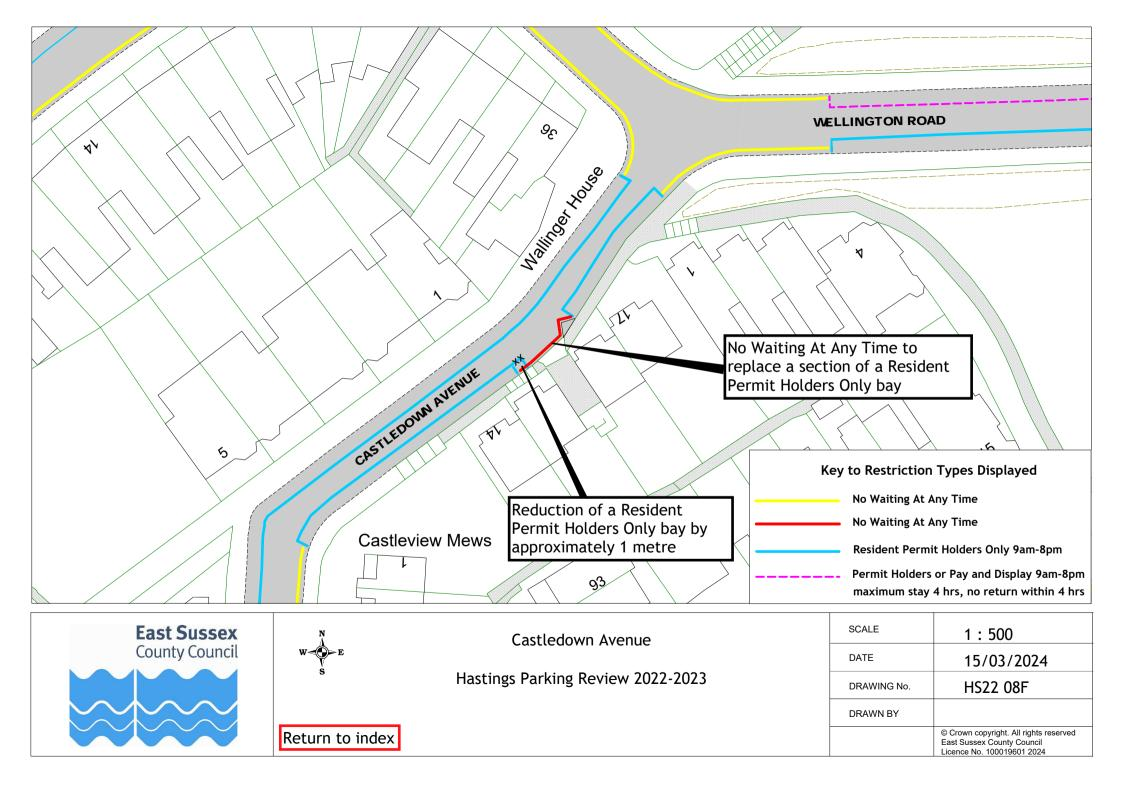
Crown copyright. All rights reserved
Endographic description:

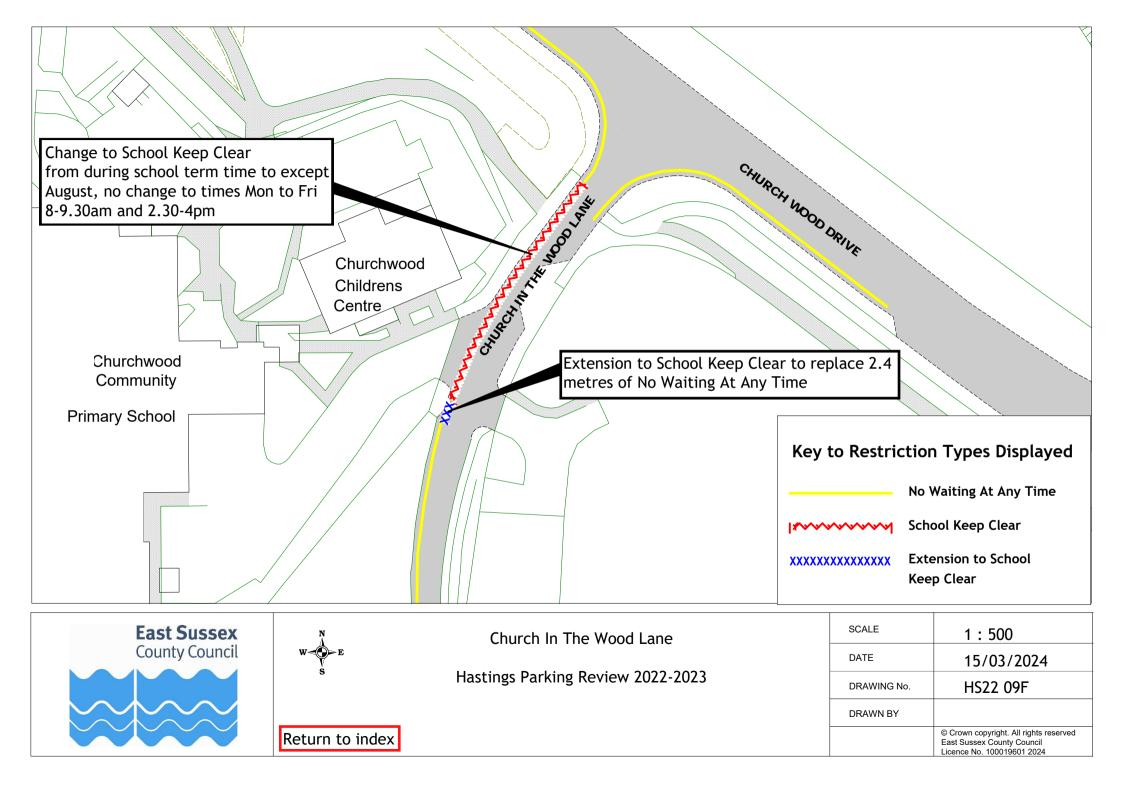
East Sussex County Council Licence No. 100019601 2024

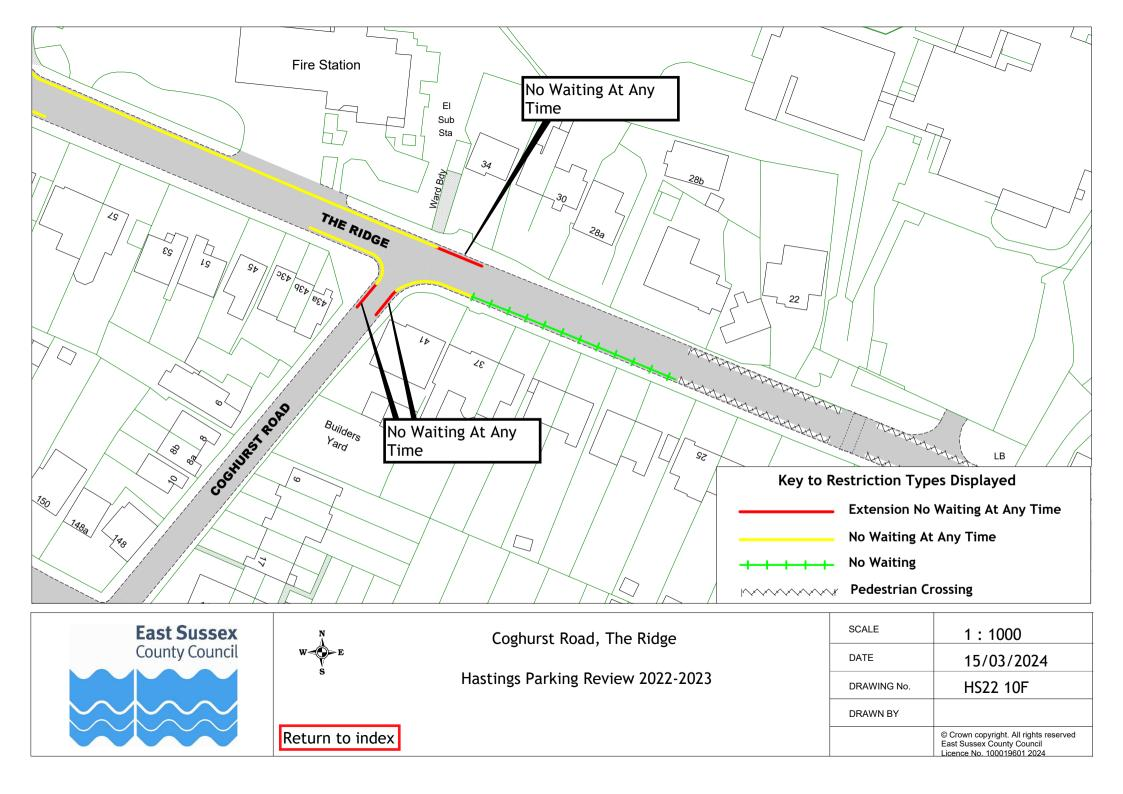


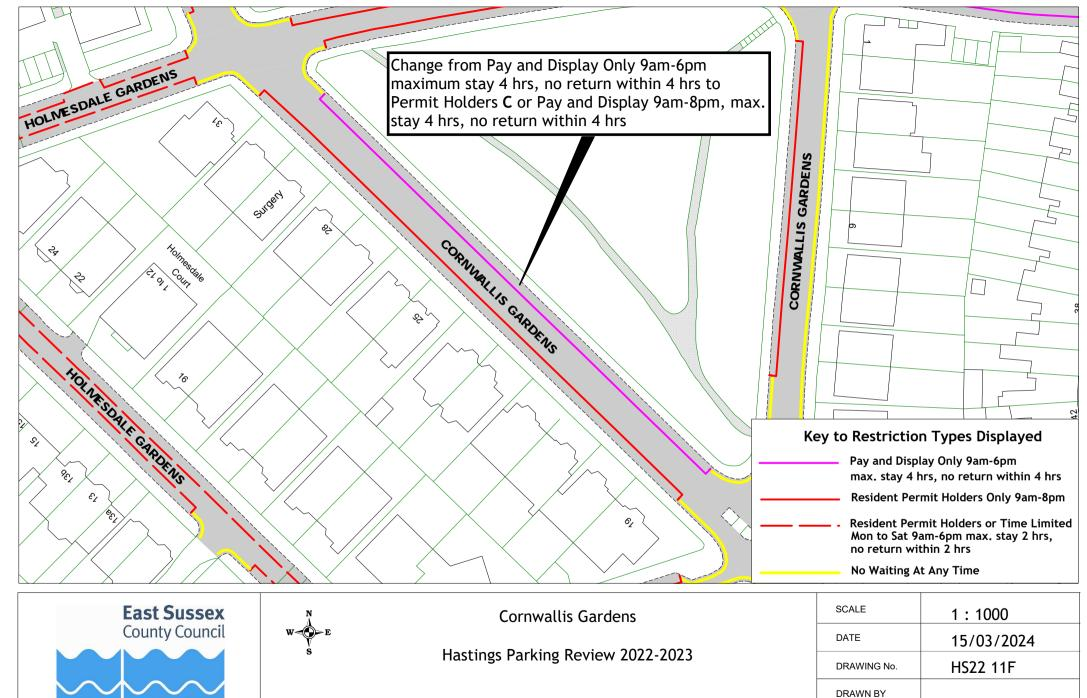






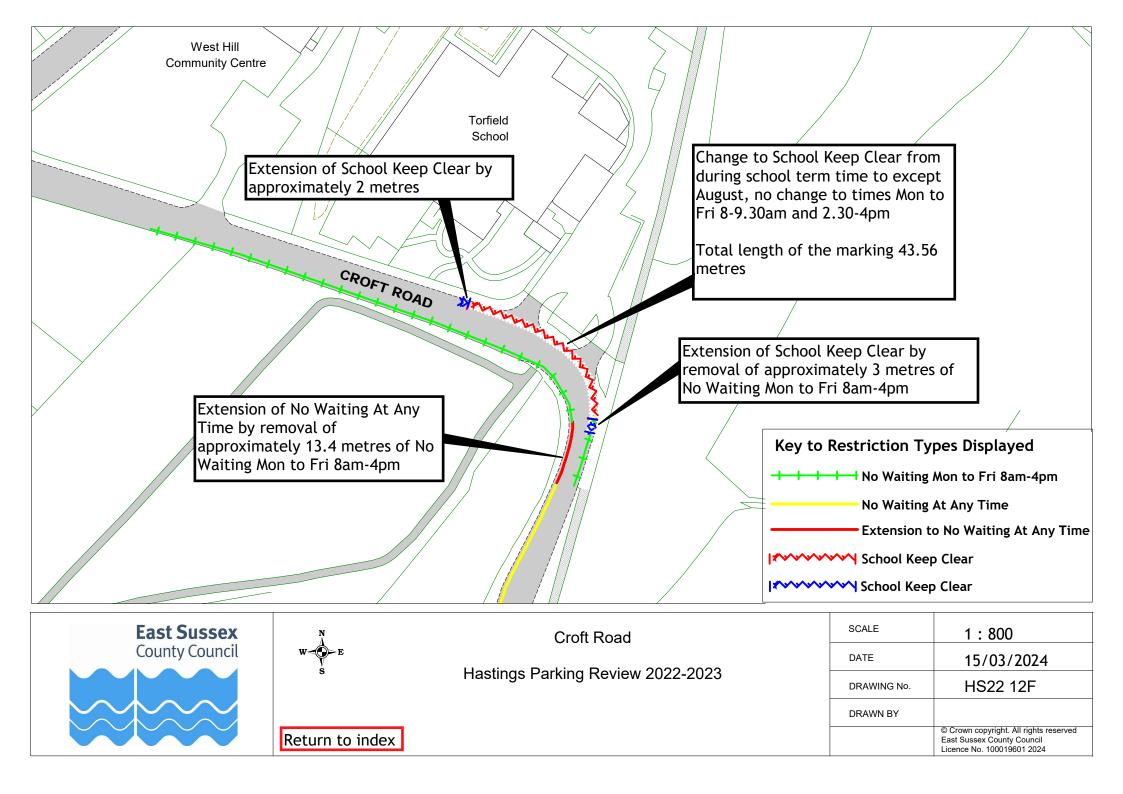


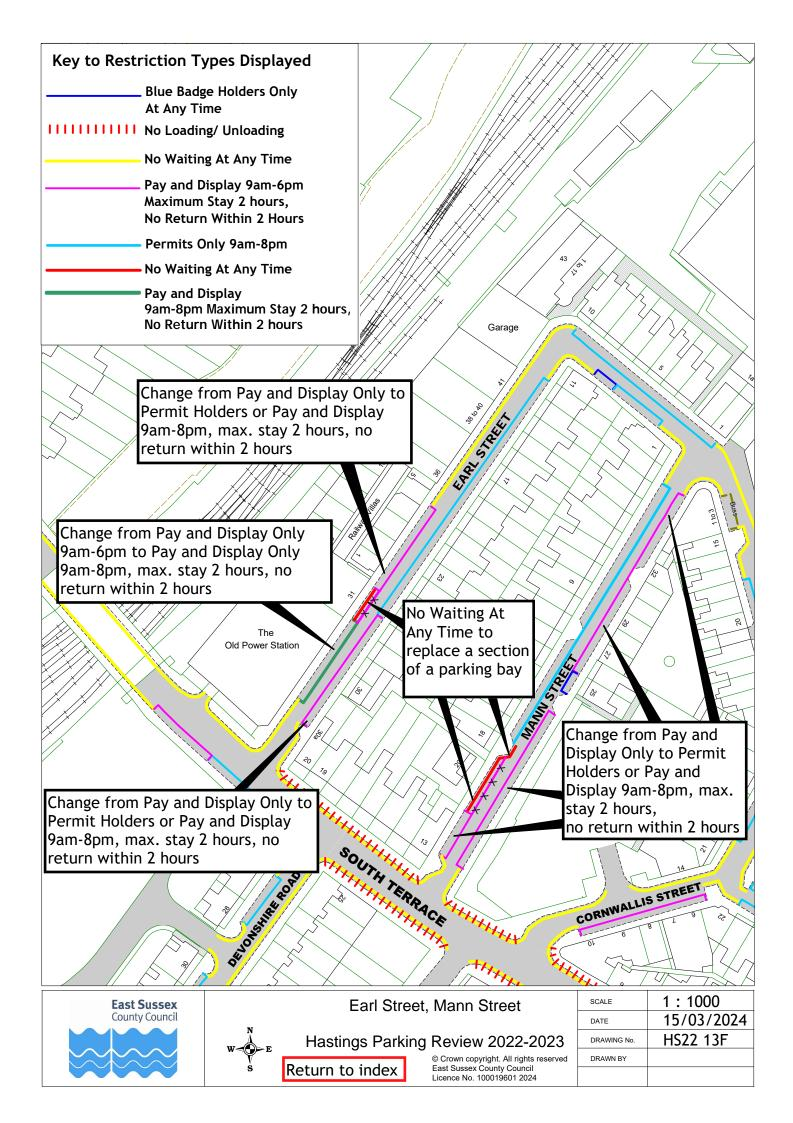


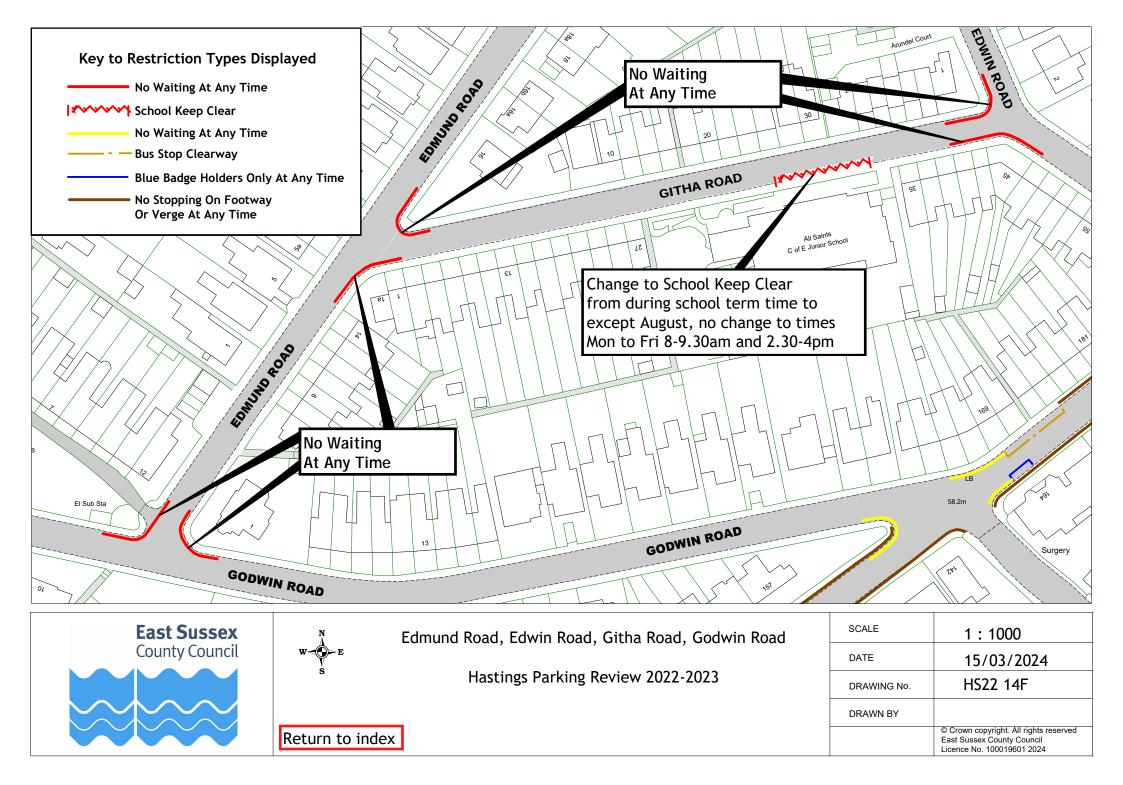


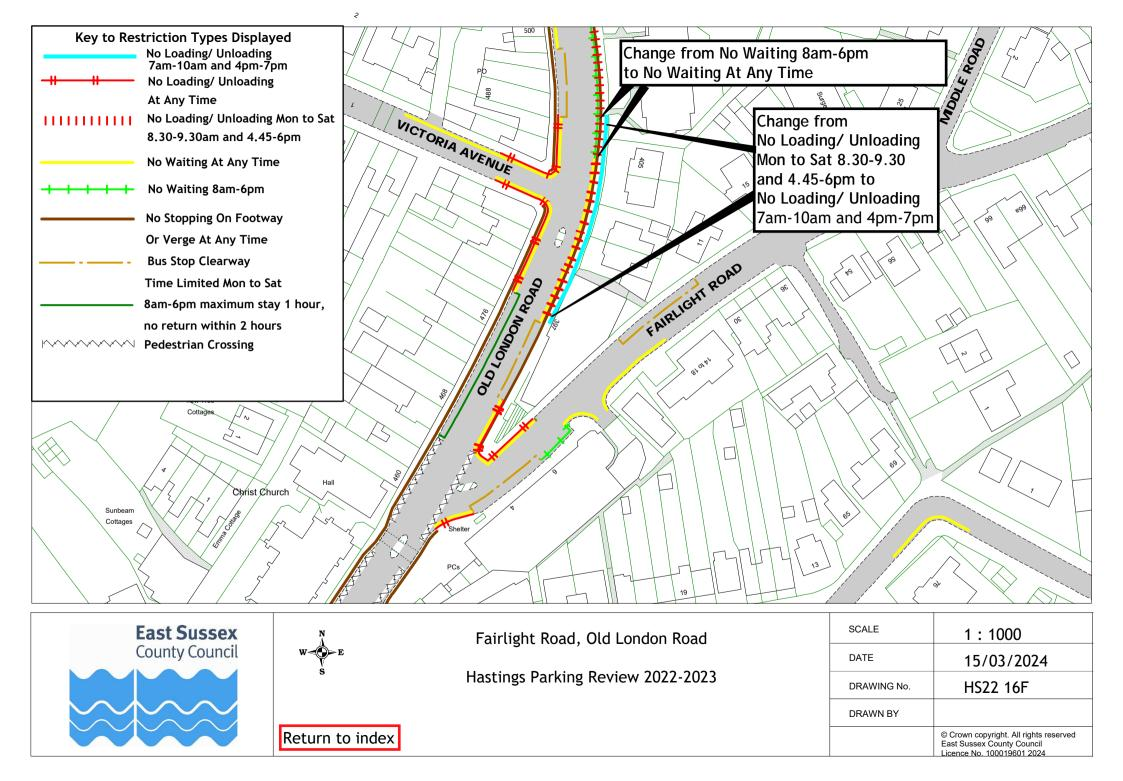
Return to index

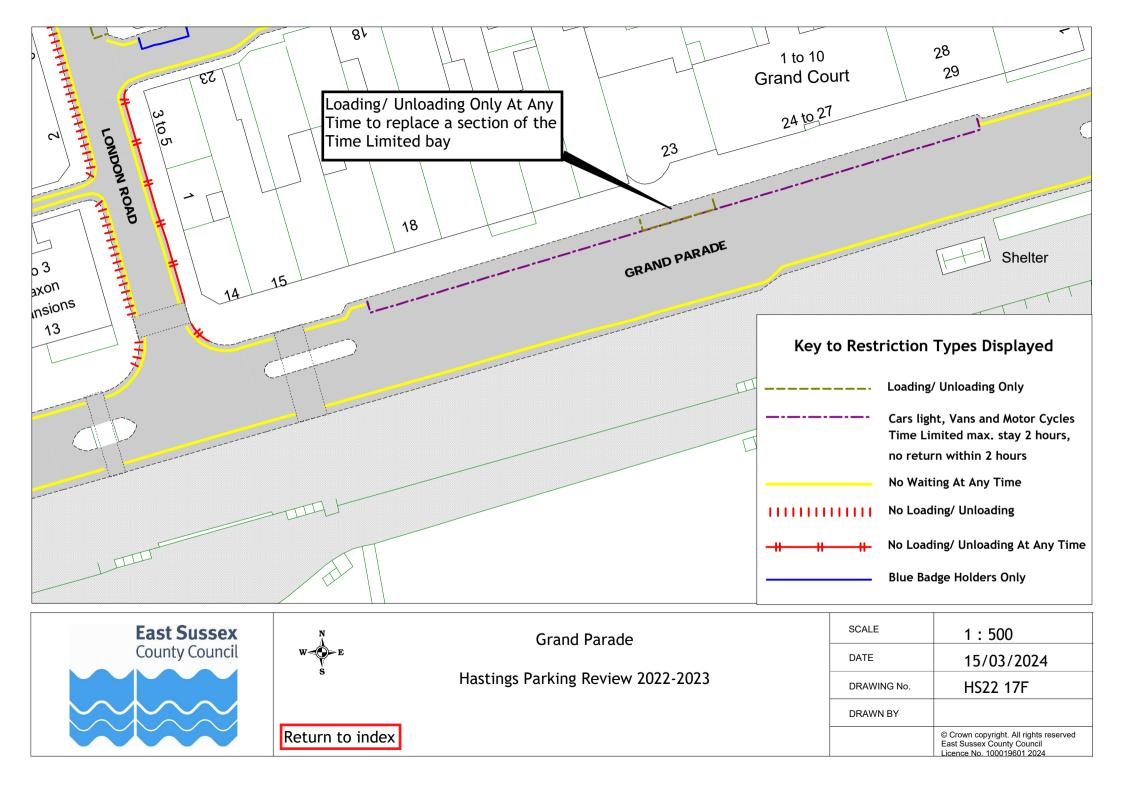
© Crown copyright. All rights reserved East Sussex County Council Licence No. 100019601 2024

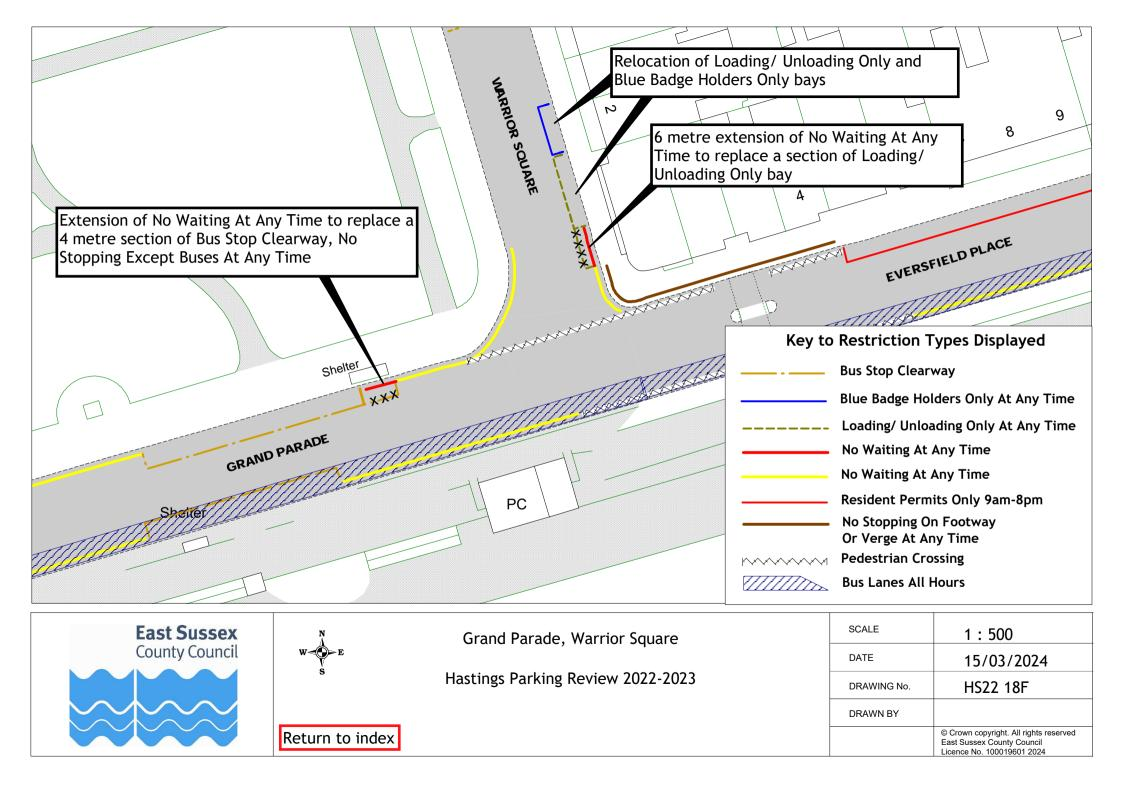


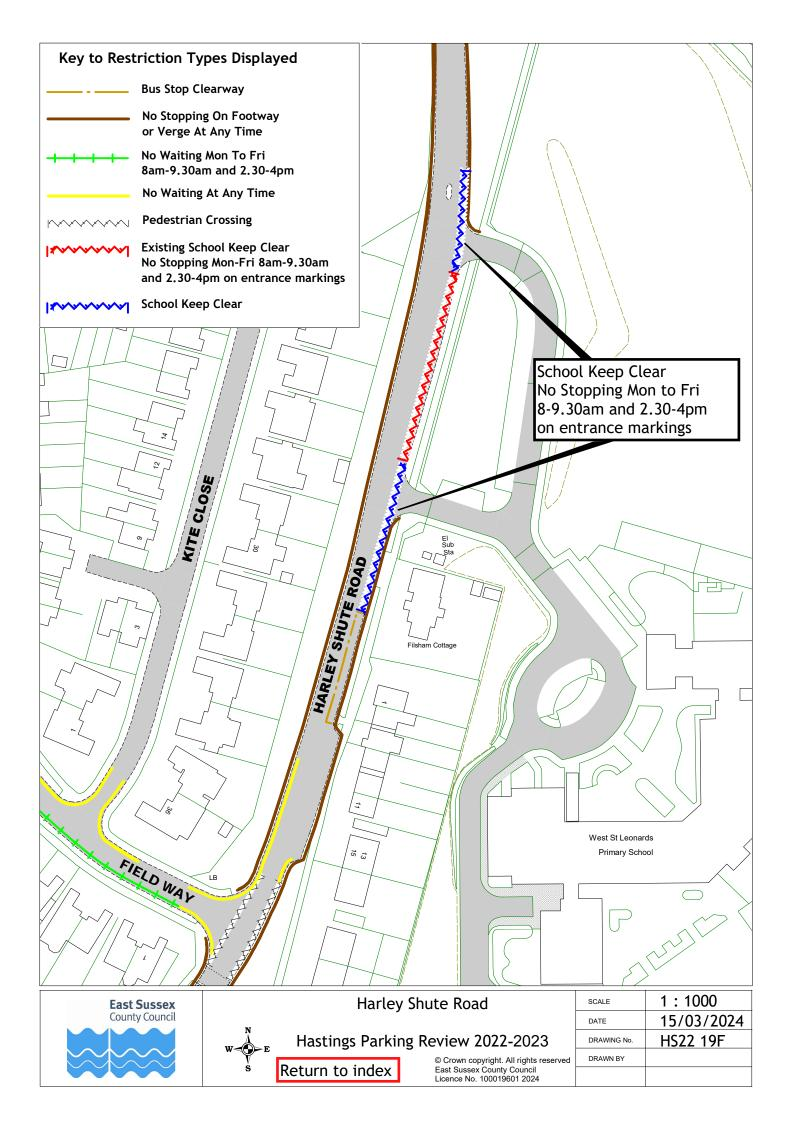


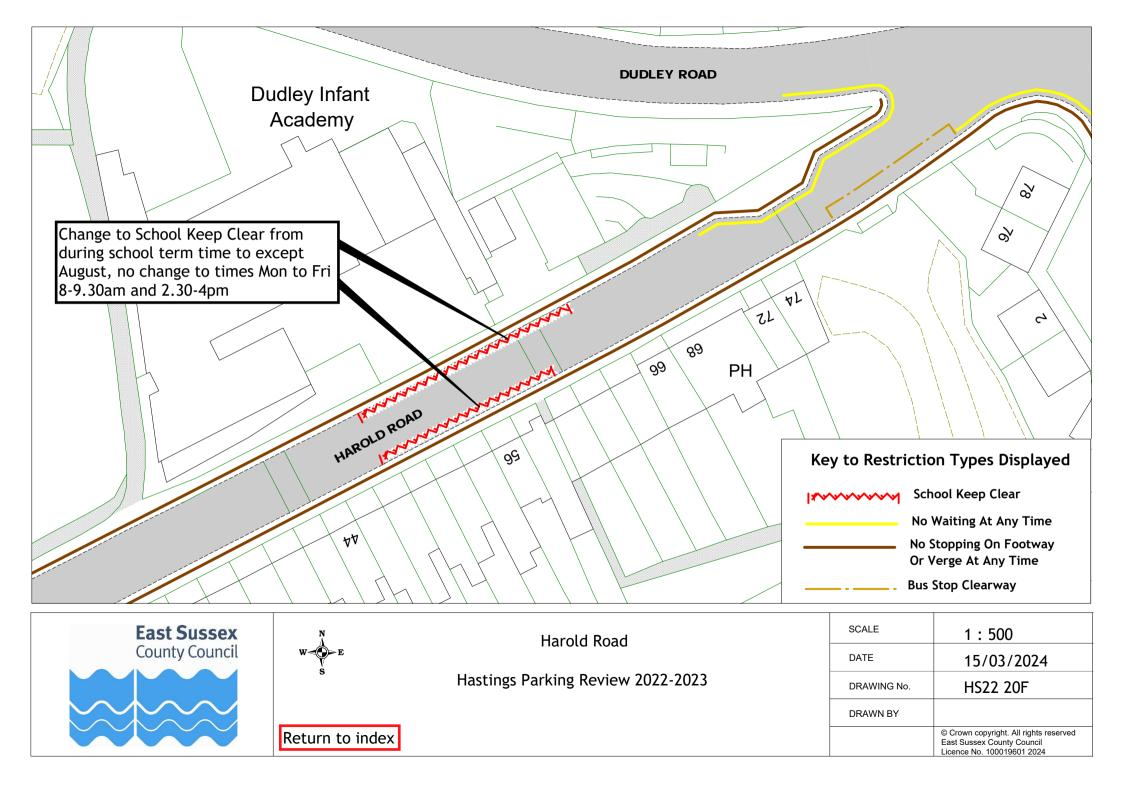


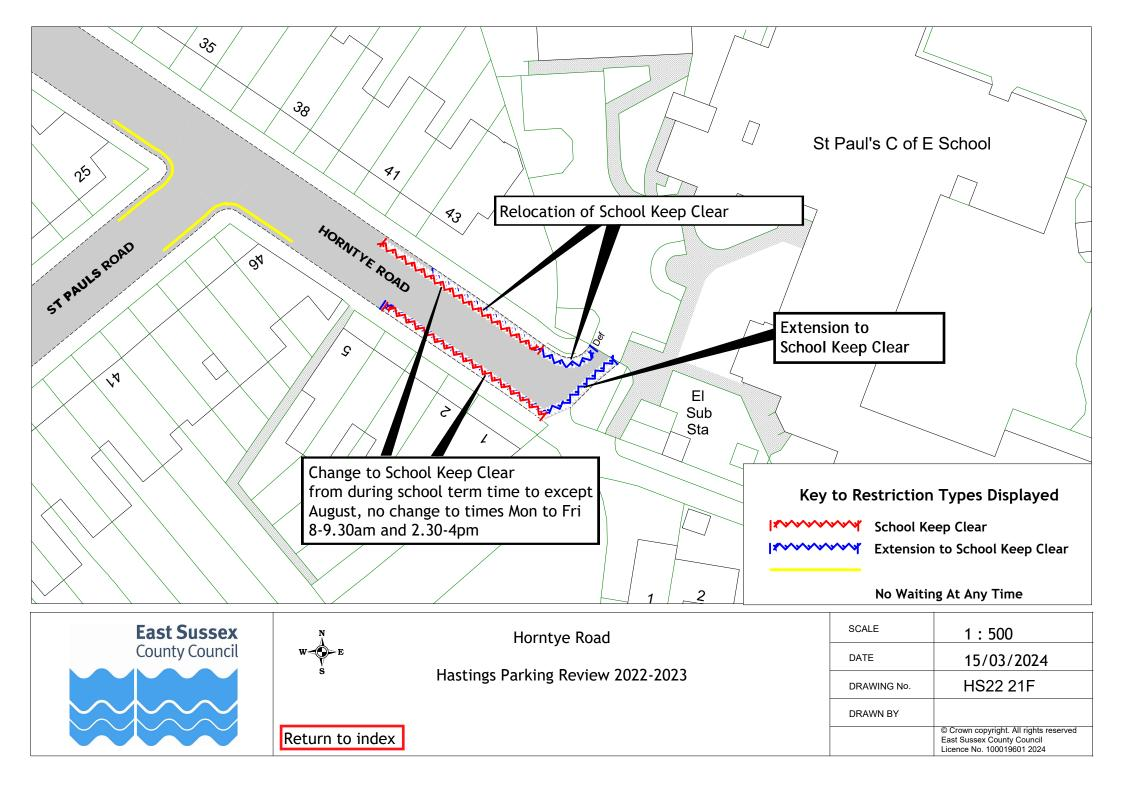


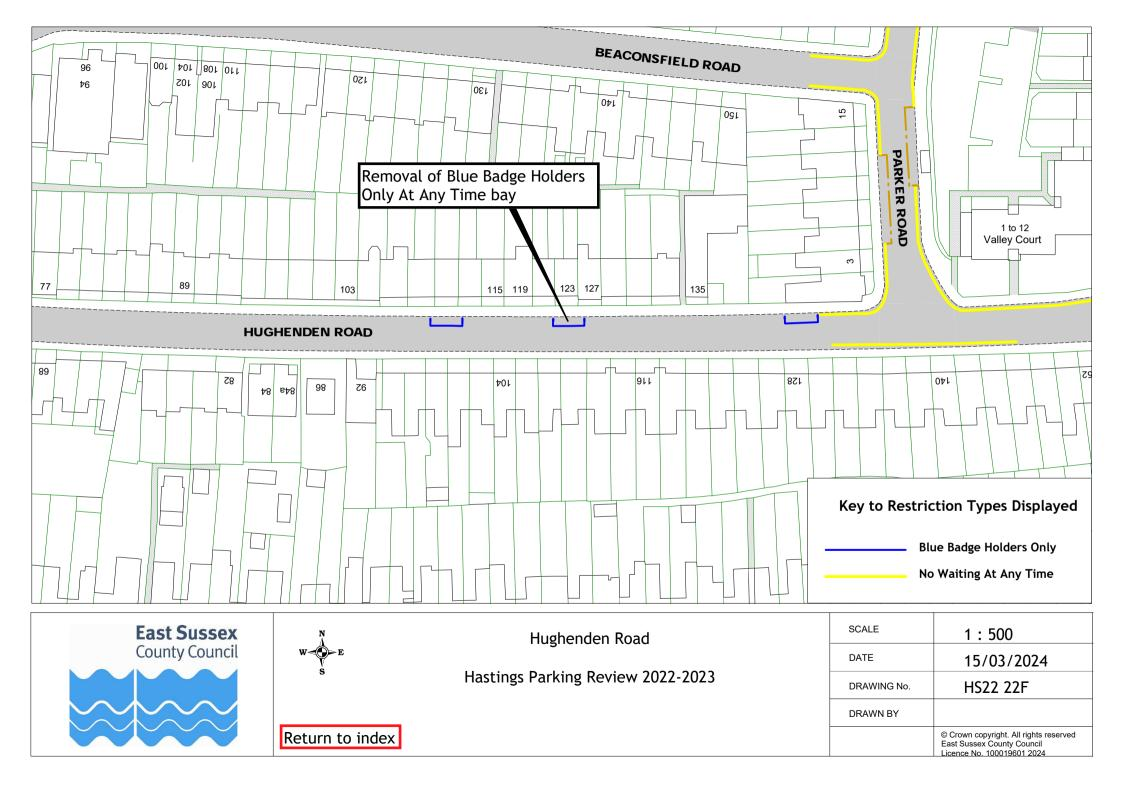


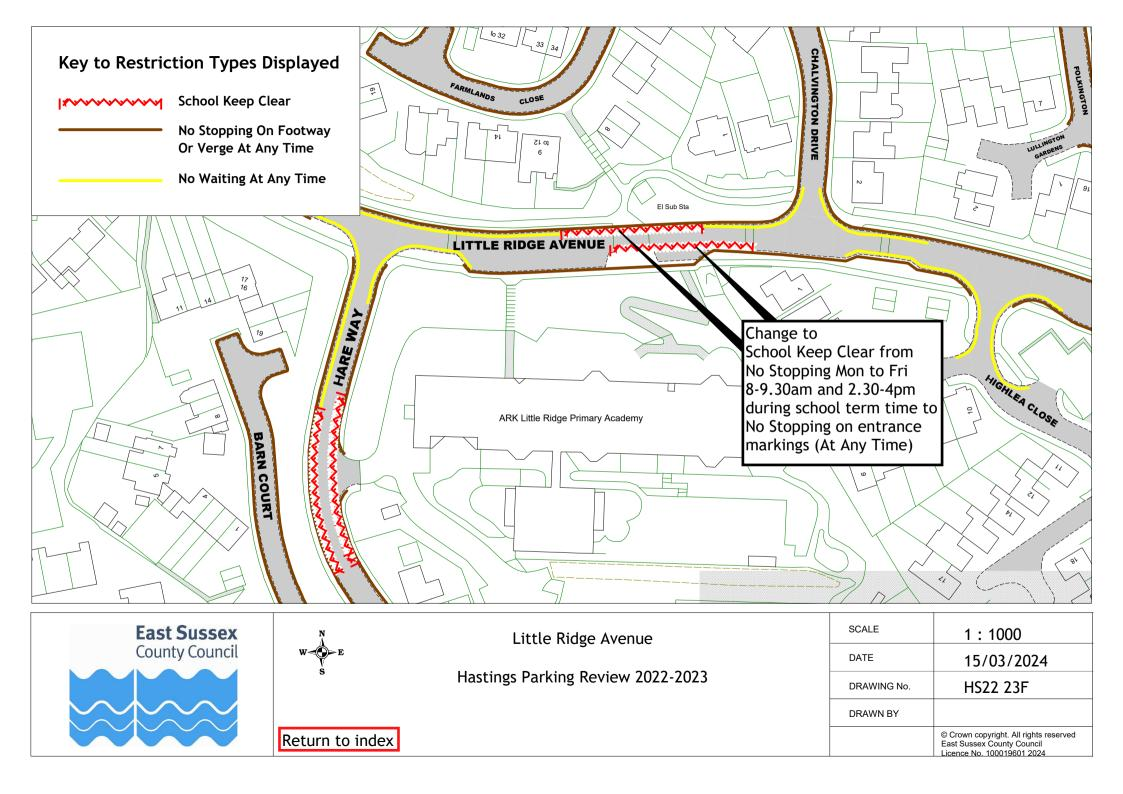


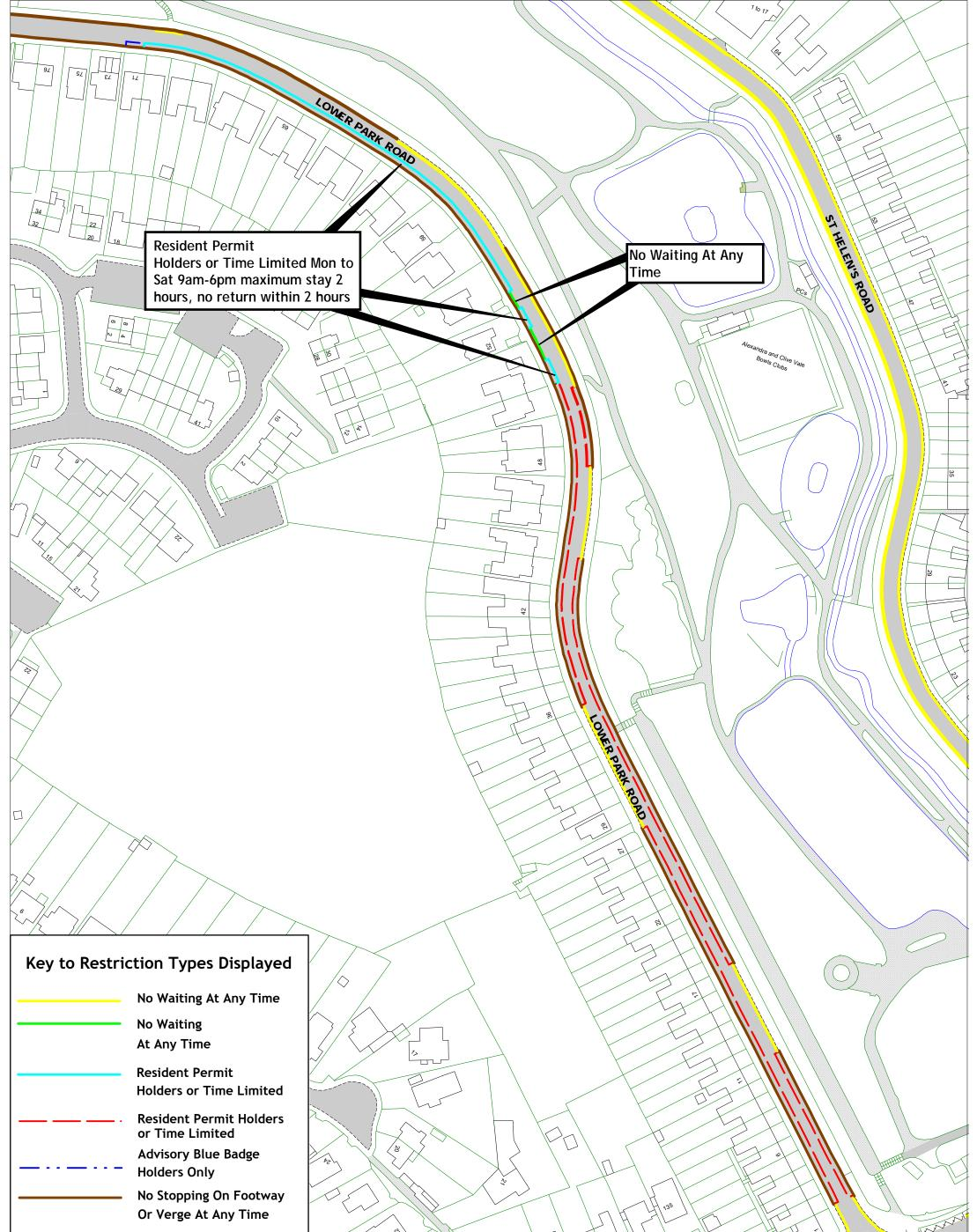












East Sussex	Lower Park Road Hastings Parking Review 2022-2023 Return to index	SCALE	1 : 1250
County Council		DATE	15/03/2024
		DRAWING No.	HS22 24F
		DRAWN BY	

