Hastings Parking Review 2022

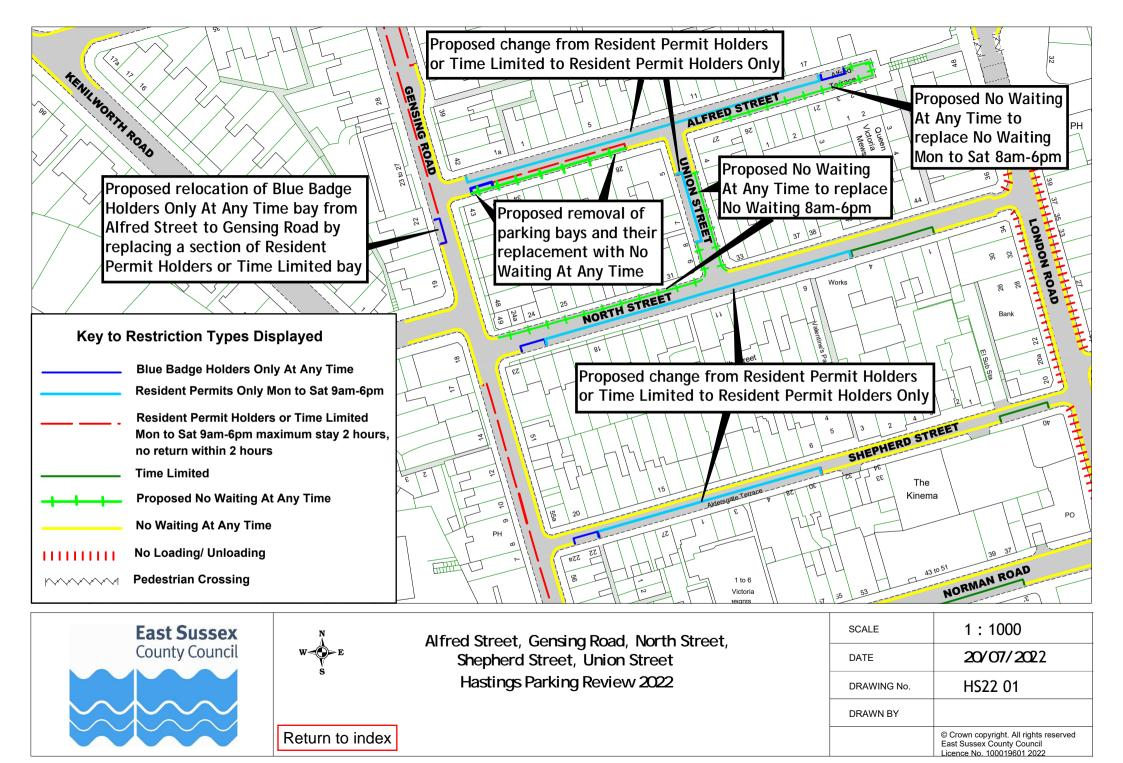
Informal Consultation

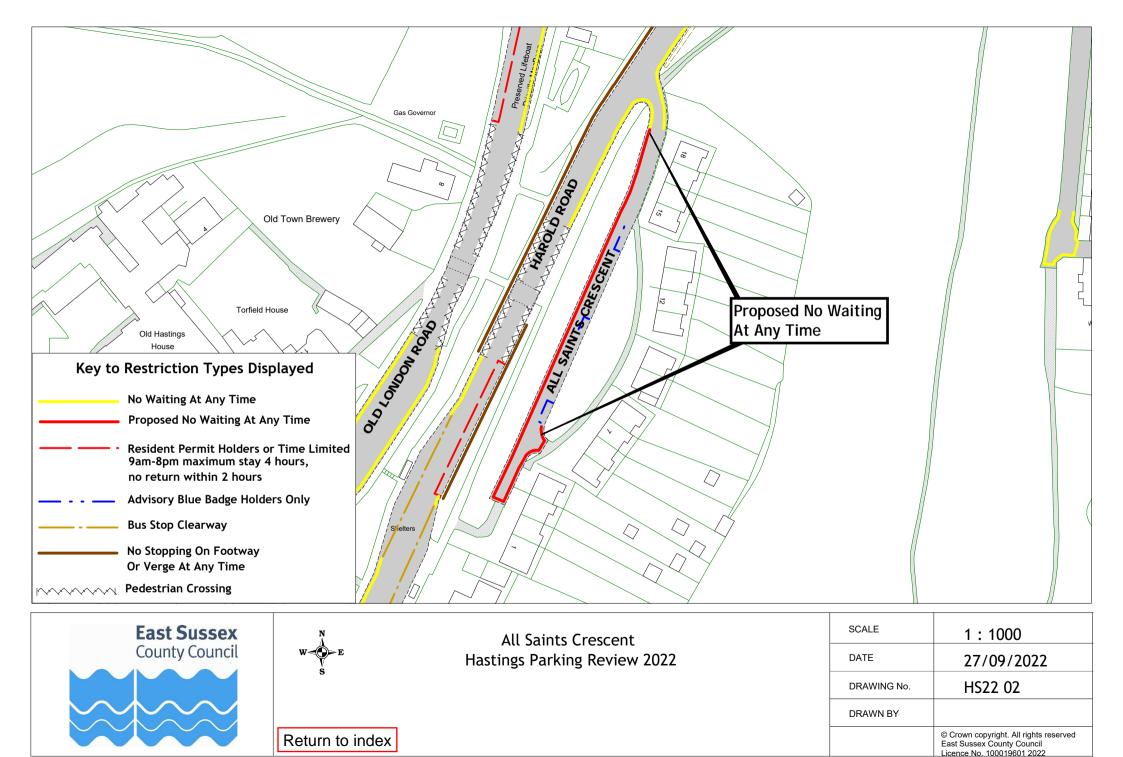
Drawings

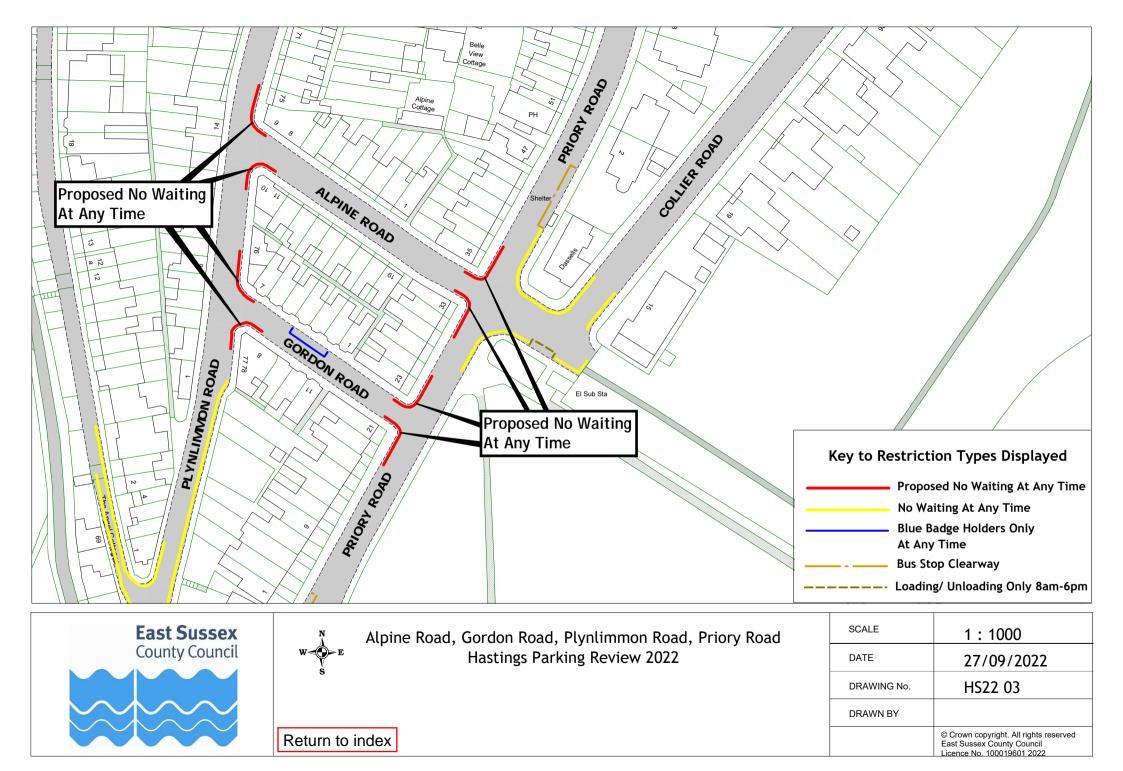


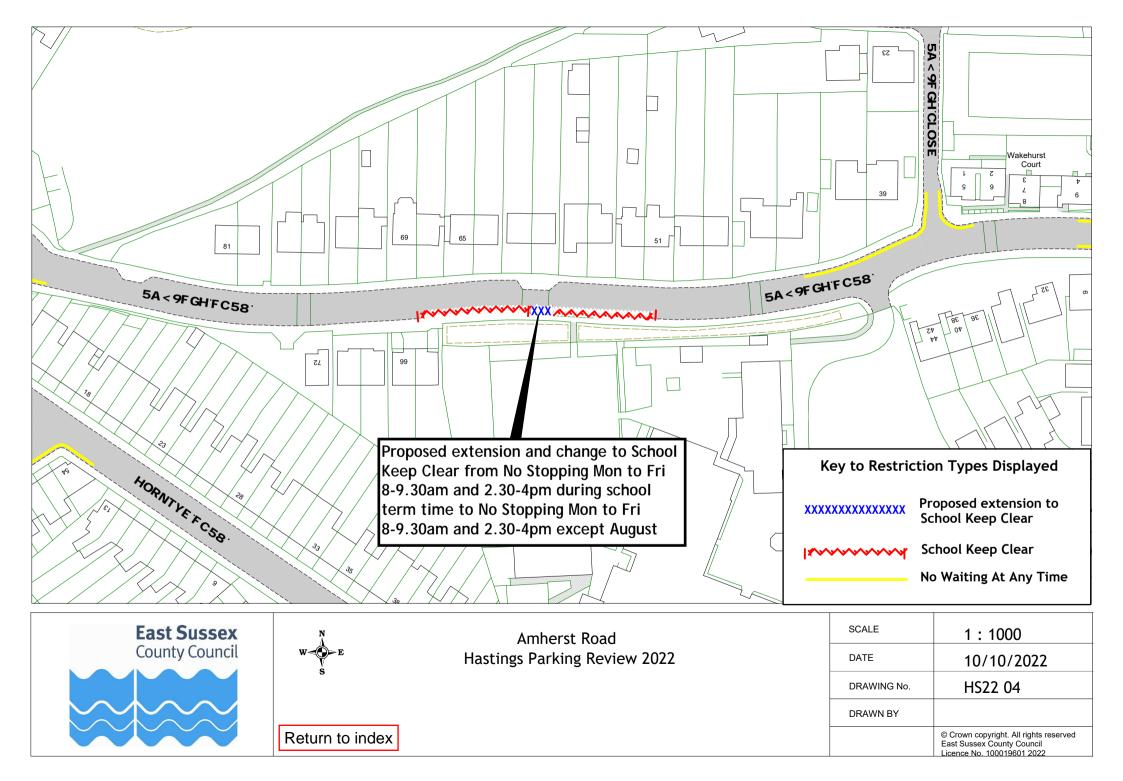
Hastings Parking Review 2022 - Informal consultation				
	Road Name	Drawing No.	Drawing No.	
1	Alfred Street	HS22 01		
2	All Saints Crescent	HS22 02		
3	Alpine Road	HS22 03		
4	Amherst Road	HS22 04		
5	Ashburnham Road	HS22 05		
6	Bembrook Road	HS22 06		
7	Bodiam Drive	HS22 07		
8	Bohemia Road	HS22 08		
9	Brightling Avenue	HS22 09		
10	Castledown Avenue	HS22 10		
11	Chapel Park Road	HS22 08		
12	Church In The Wood Lane	HS22 11		
13	Coghurst Road	HS22 12		
14	Collier Road	HS22 06		
15	Cornfield Terrace	HS22 08		
16	Cornwallis Gardens	HS22 13		
17	Croft Road	HS22 06	HS22 14	
18	Earl Street	HS22 15		
19	Edmund Road	HS22 16		
20	Edwin Road	HS22 16		
21	Exmouth Place	HS22 17		
22	Fairlight Road	HS22 18		
23	Gensing Road	HS22 01		
24	Githa Road	HS22 16		
25	Godwin Road	HS22 16		
26	Gordon Road	HS22 03		
27	Grand Parade	HS22 19	HS22 20	
28	Harley Shute Road	HS22 21		
29	Harold Road	HS22 22		
30	Horntye Road	HS22 23		
31	Hughenden Road	HS22 24		
32	Little Ridge Avenue	HS22 25		
33	Lower Park Road	HS22 26		
34	Mann Street	HS22 15		

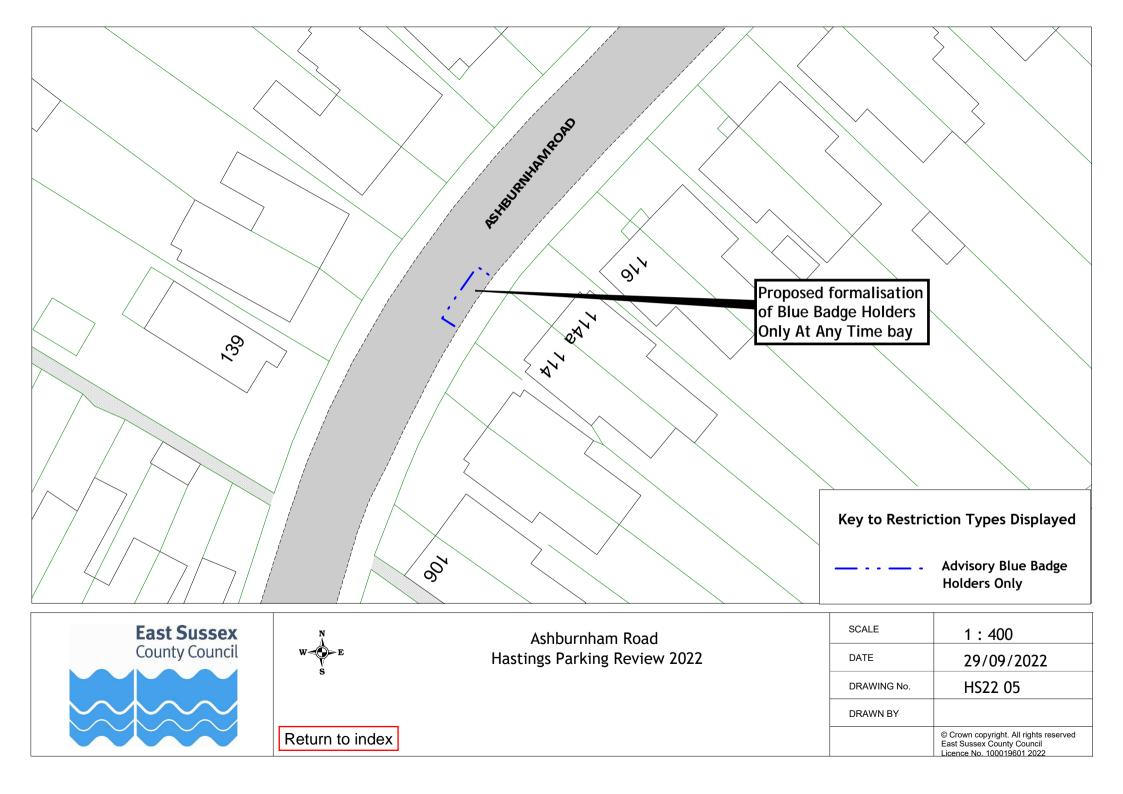
Hastings Parking Review 2022 - Informal consultation				
	Road Name	Drawing No.	Drawing No.	
35	Middle Road	HS22 09		
36	Mount Road	HS22 27		
37	North Street	HS22 01		
38	Oban Road	HS22 29		
39	Old London Road	HS22 18		
40	Perth Road	HS22 29		
41	Plynlimmon Road	HS22 03		
42	Priory Road	HS22 03	HS22 30	
43	Quebec Road	HS22 31		
44	Queens Road	HS22 28		
45	Robertson Terrace	HS22 32		
46	Rymill Road	HS22 33		
47	Saxon Street	HS22 34		
48	Sea Road	HS22 35		
49	Sedlescombe Road North	HS22 36		
50	Shepherd Street	HS22 01		
51	St Helens Crescent	HS22 37		
52	St Marys Road	HS22 38		
53	St Pauls Road	HS22 08	HS22 39	
54	The Ridge	HS22 12	HS22 40	
55	Union Street	HS22 01		
56	Warrior Square	HS22 19		
57	Wellington Place	HS22 28		
58	Whatlington Way	HS22 07		
59	White Rock Road	HS22 41		
60	Woodland Vale Road	HS22 42		
61	York Gardens	HS22 28		
62	Zone G	HS22 43		

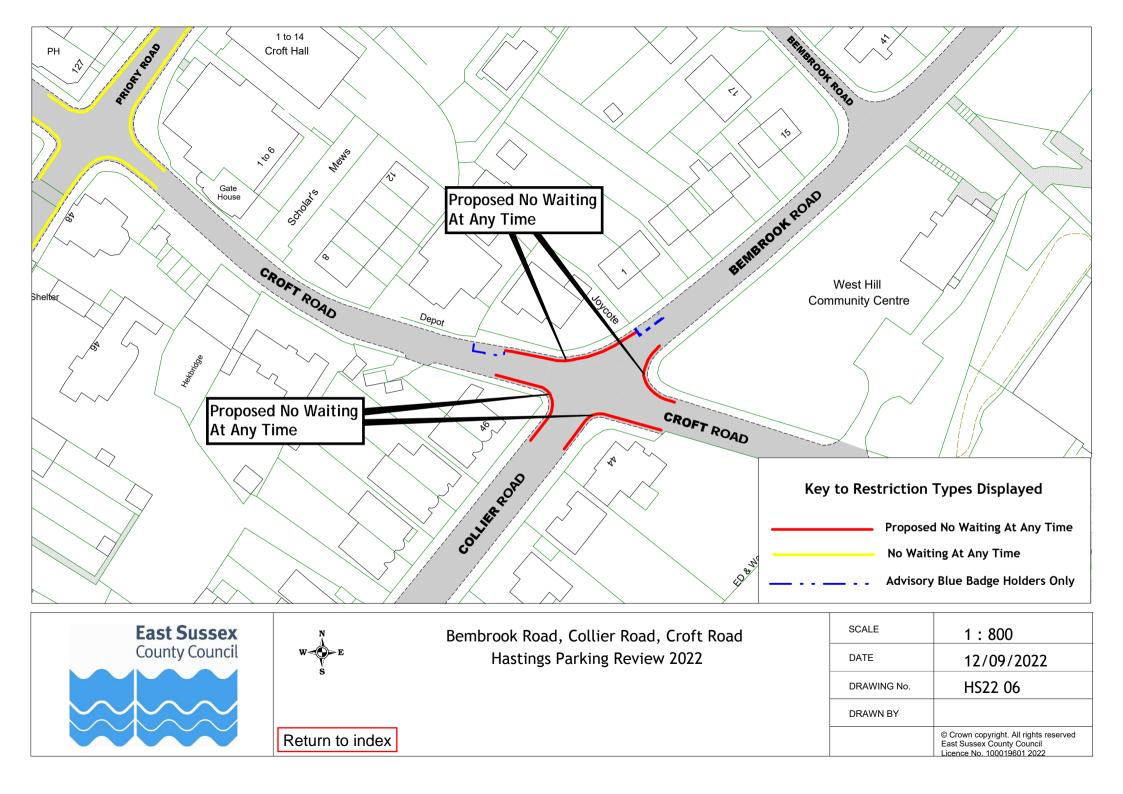


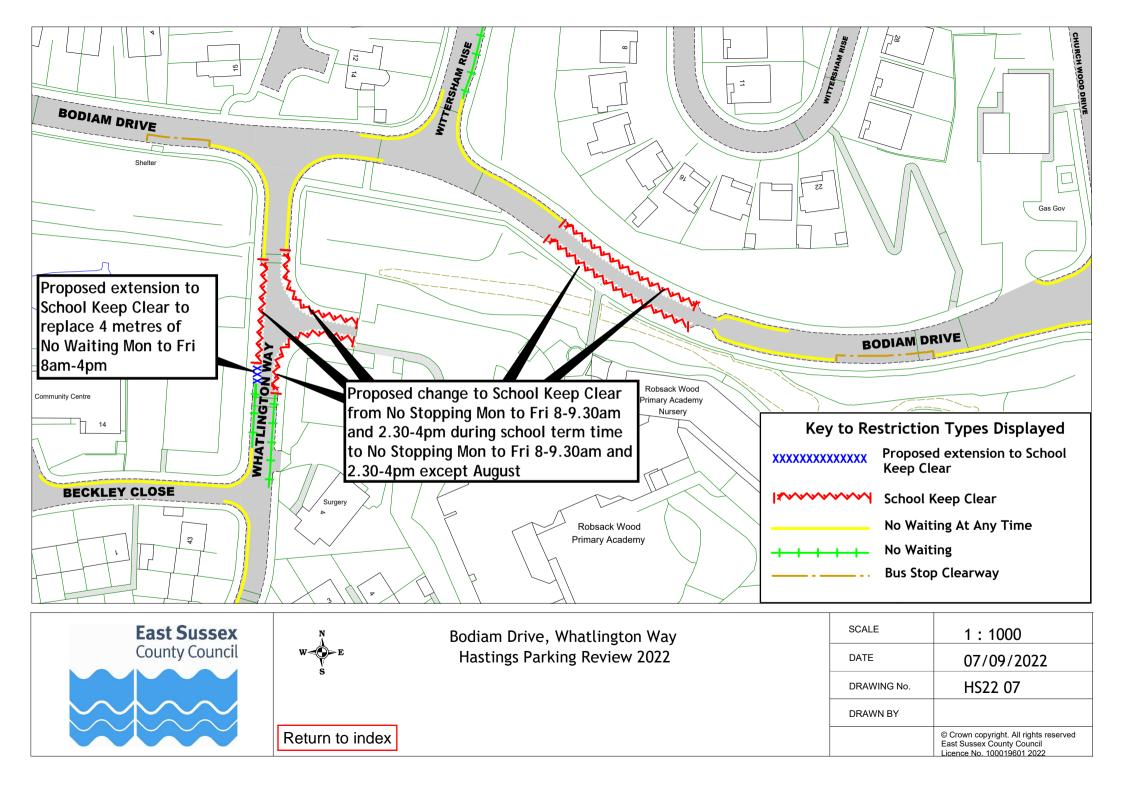


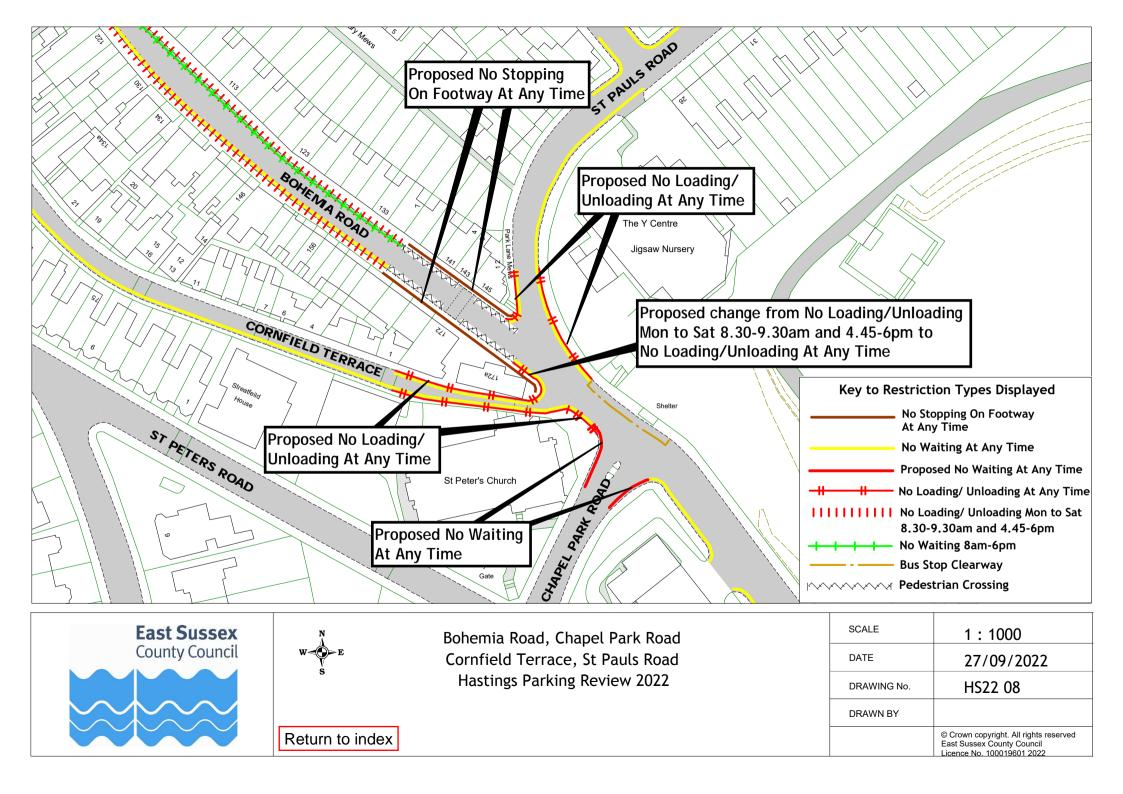


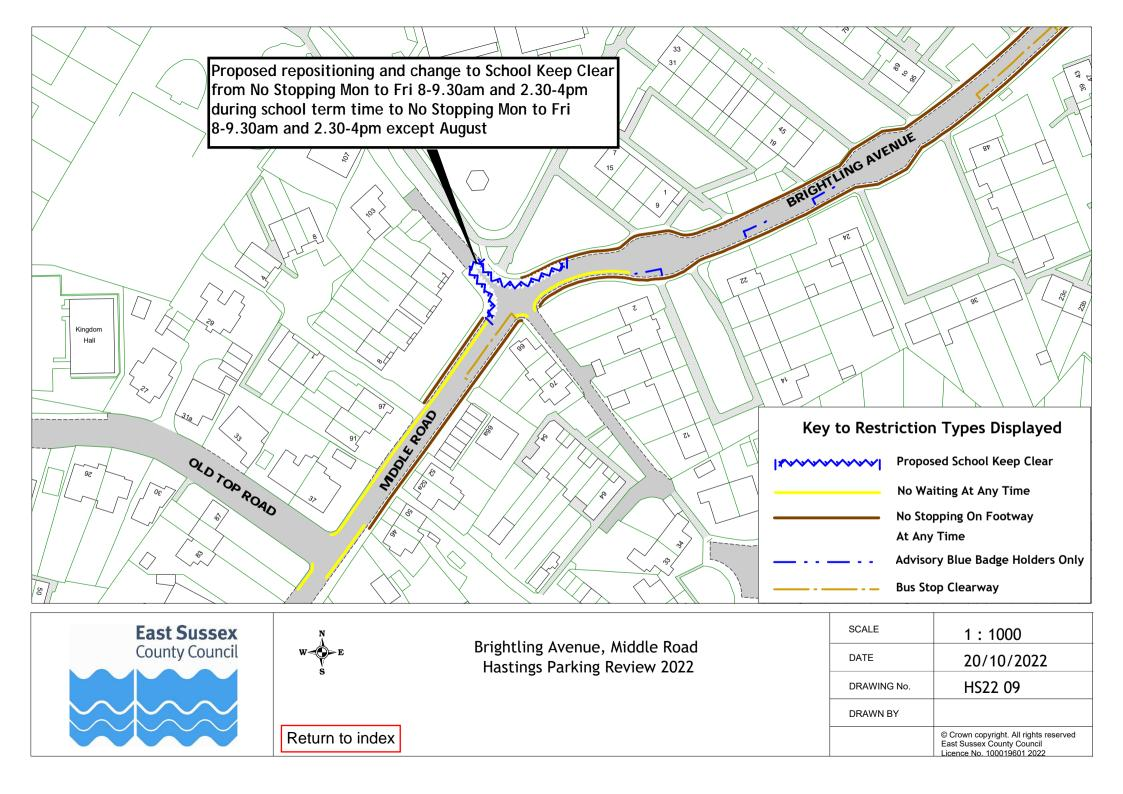


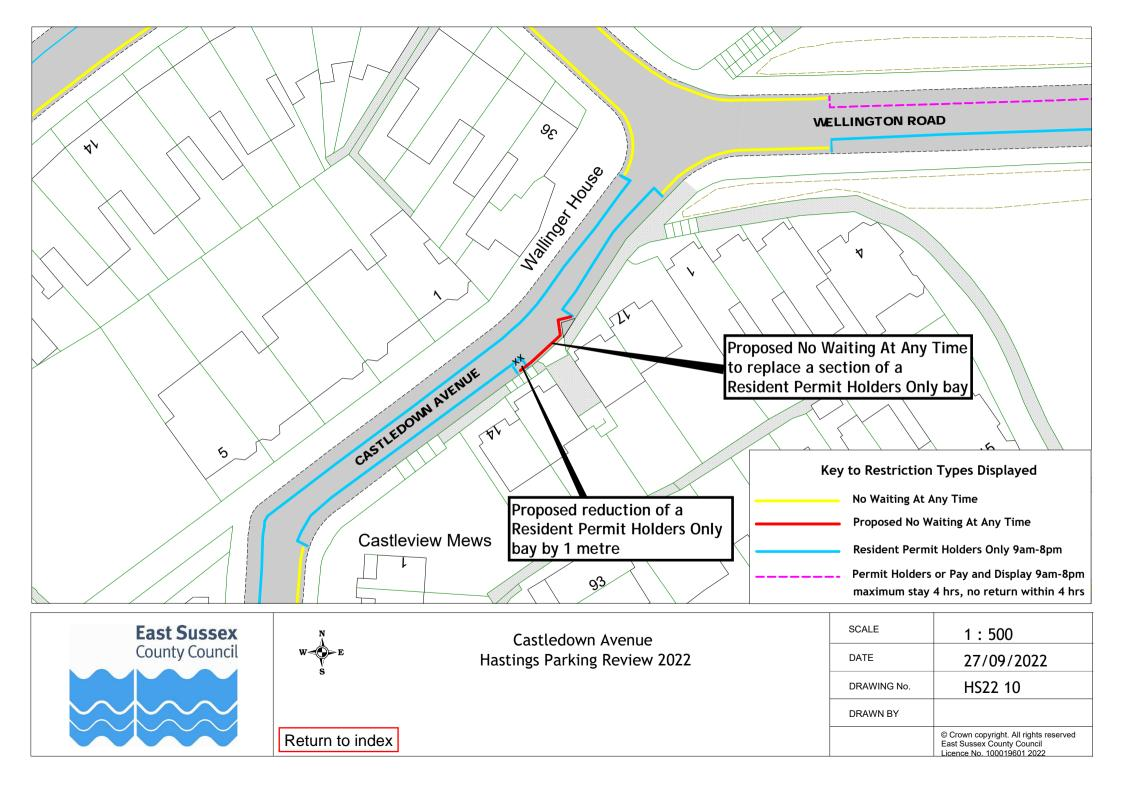


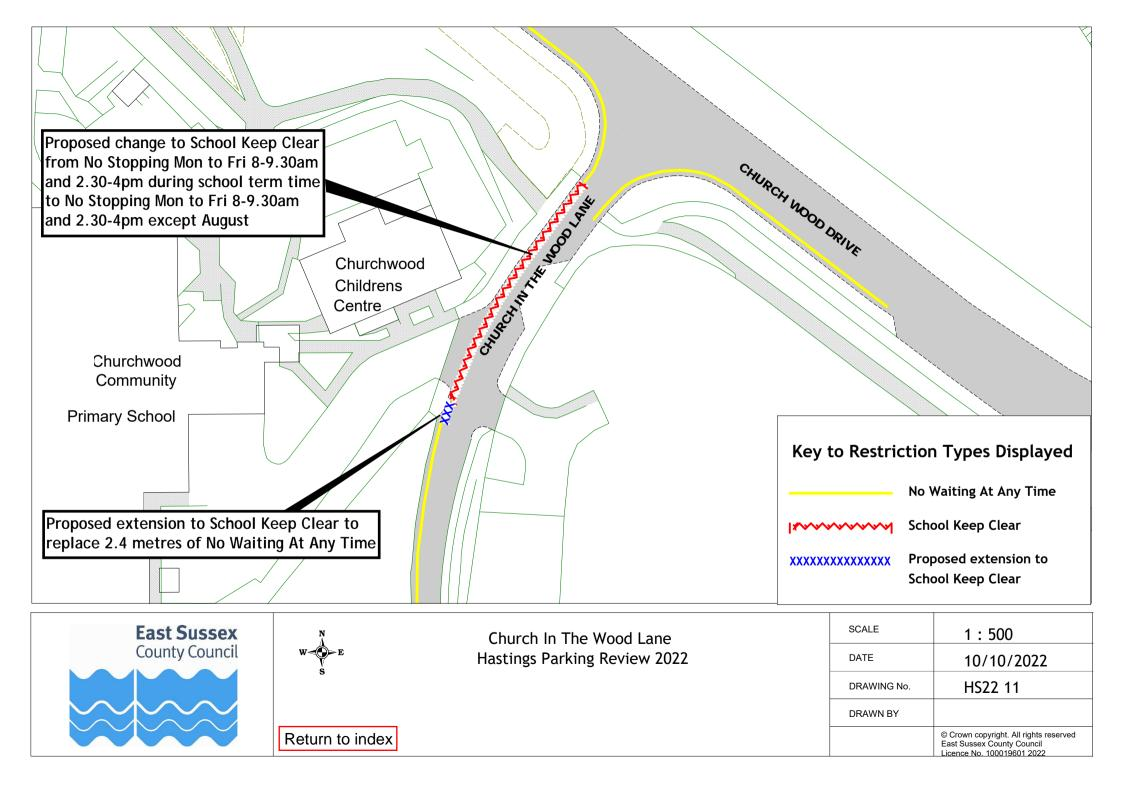


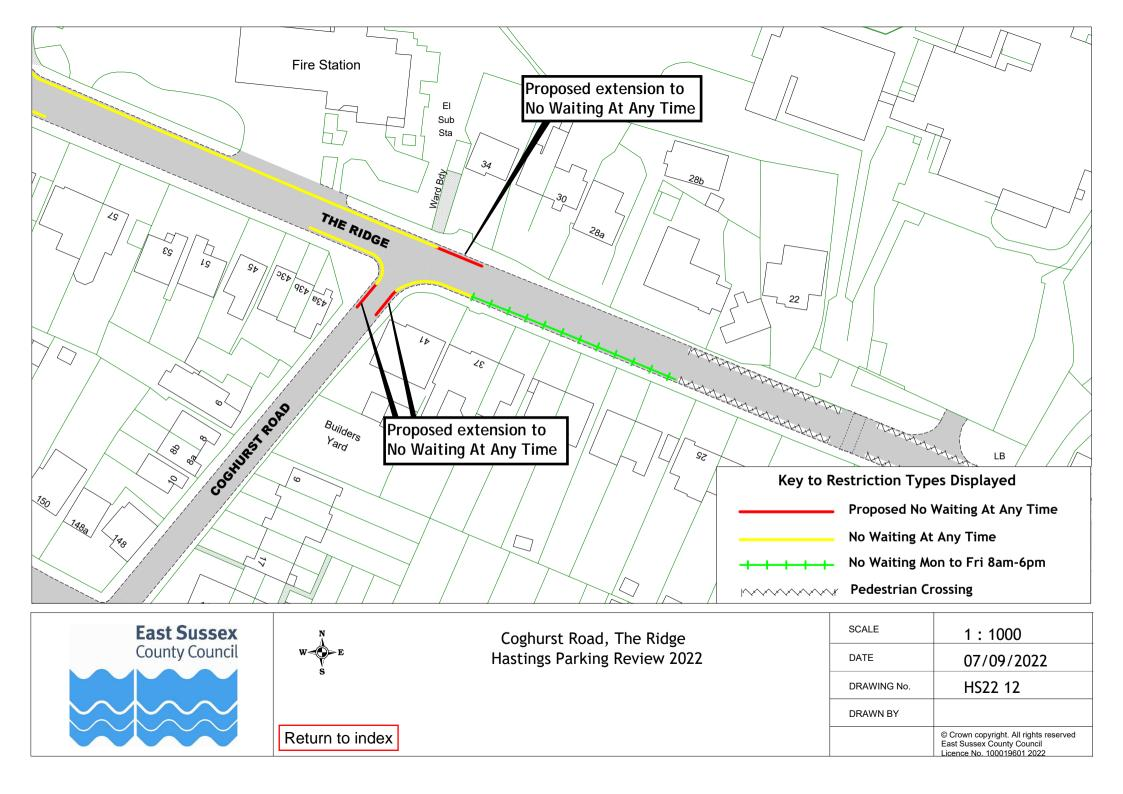


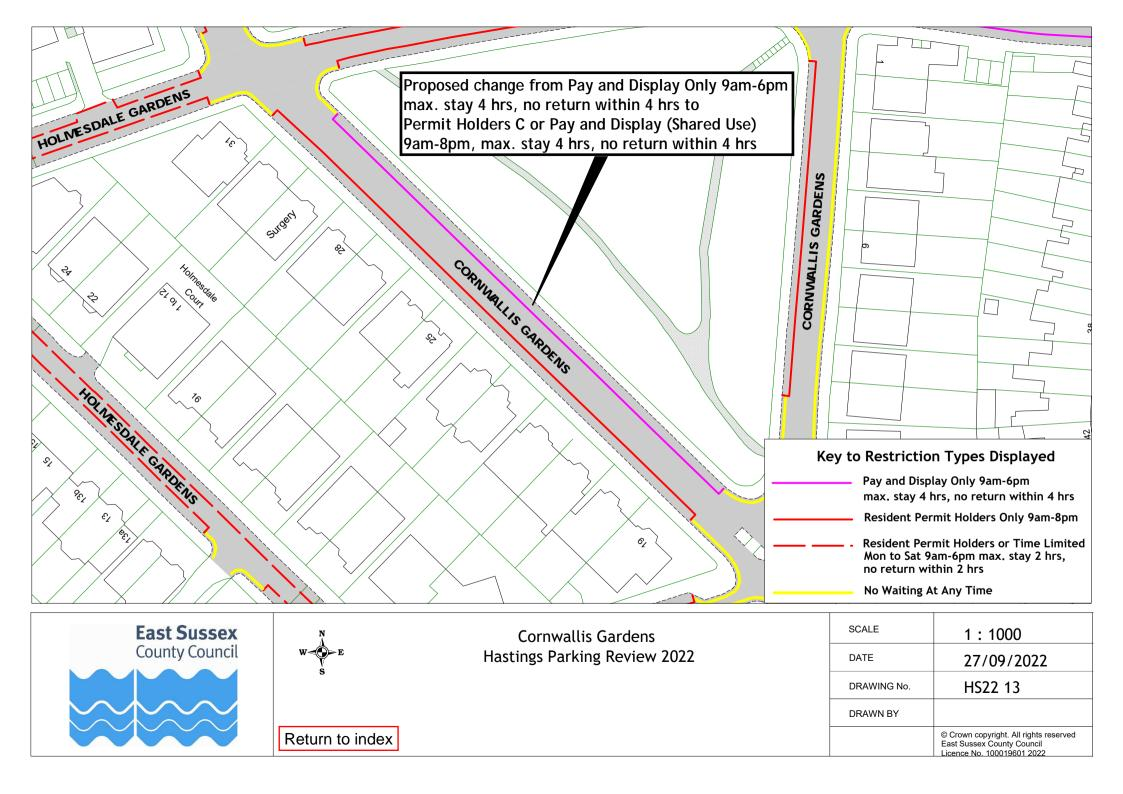


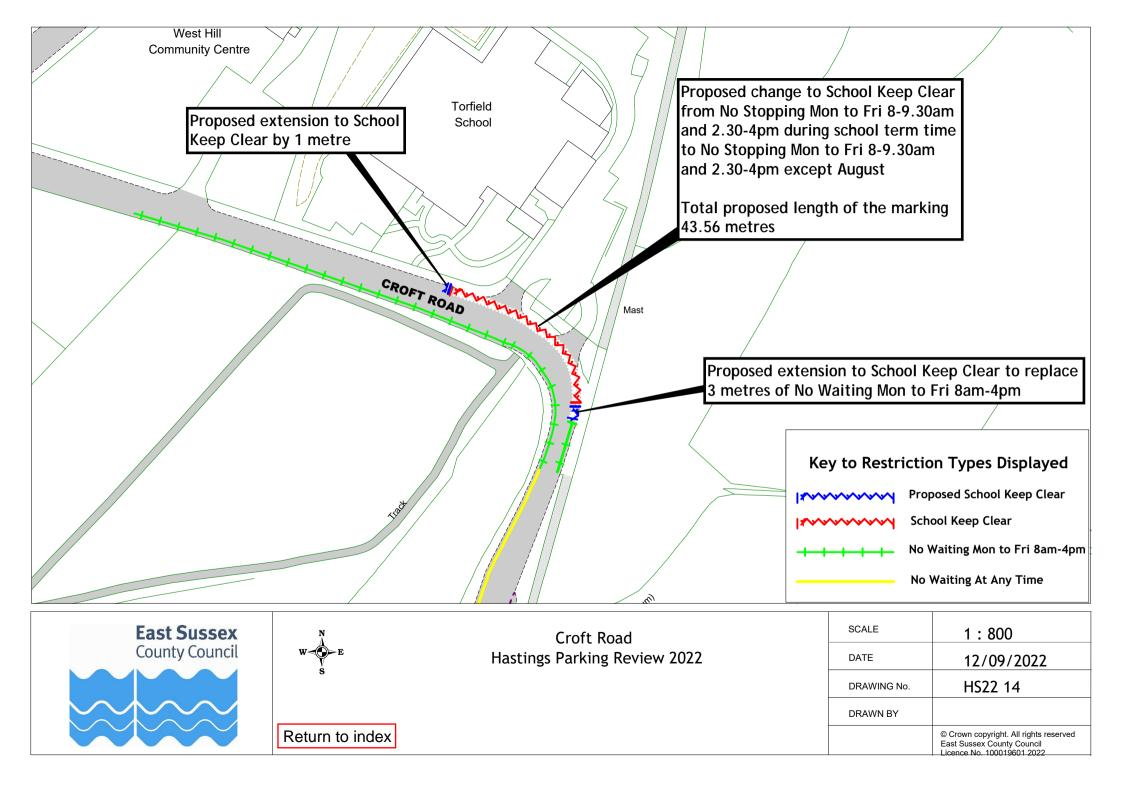


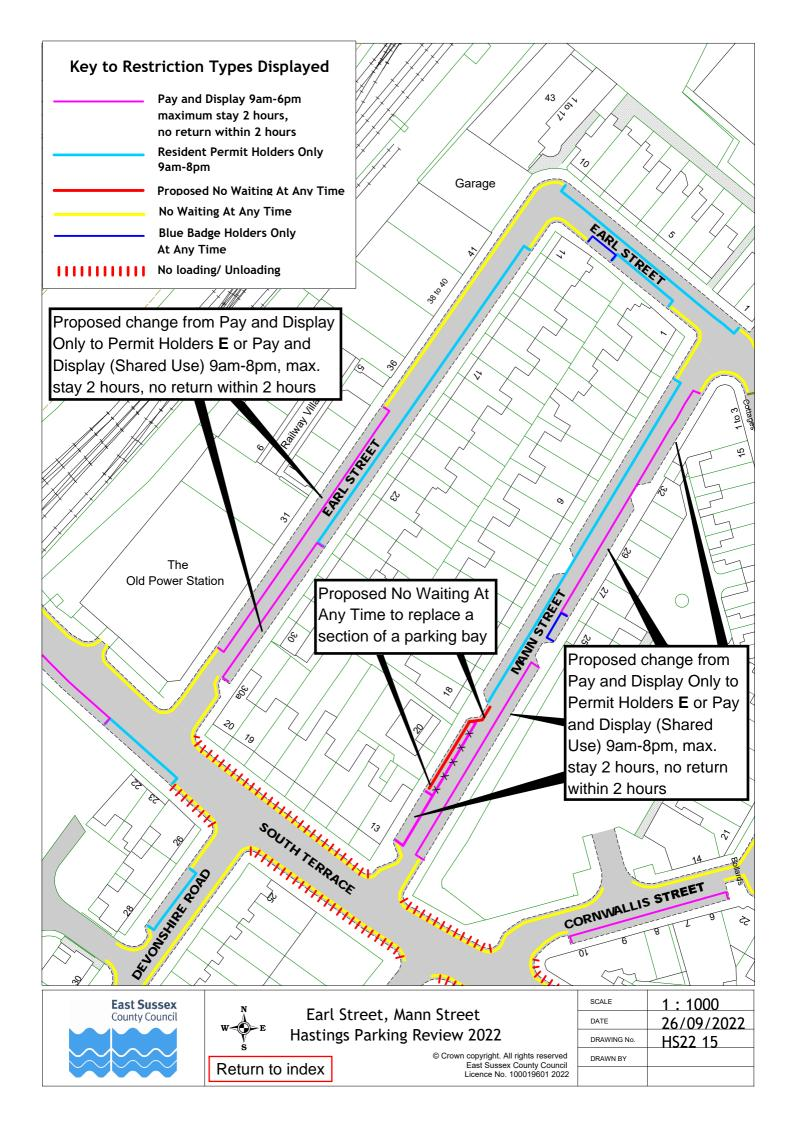


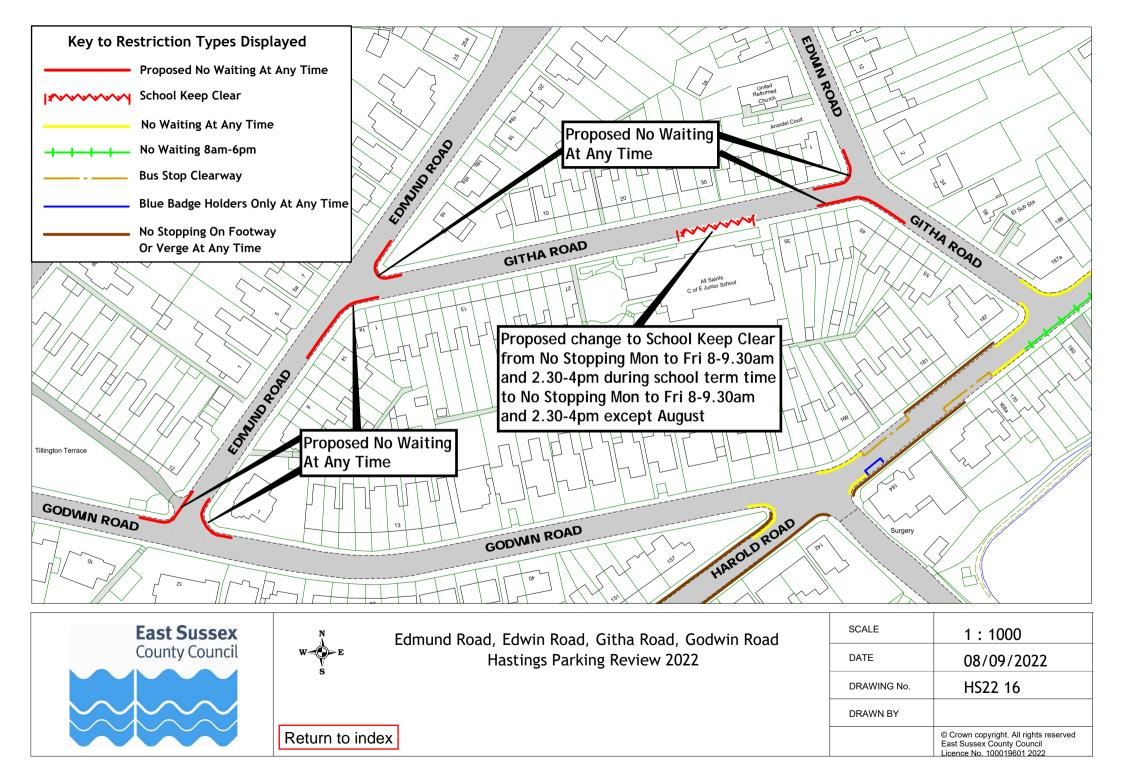


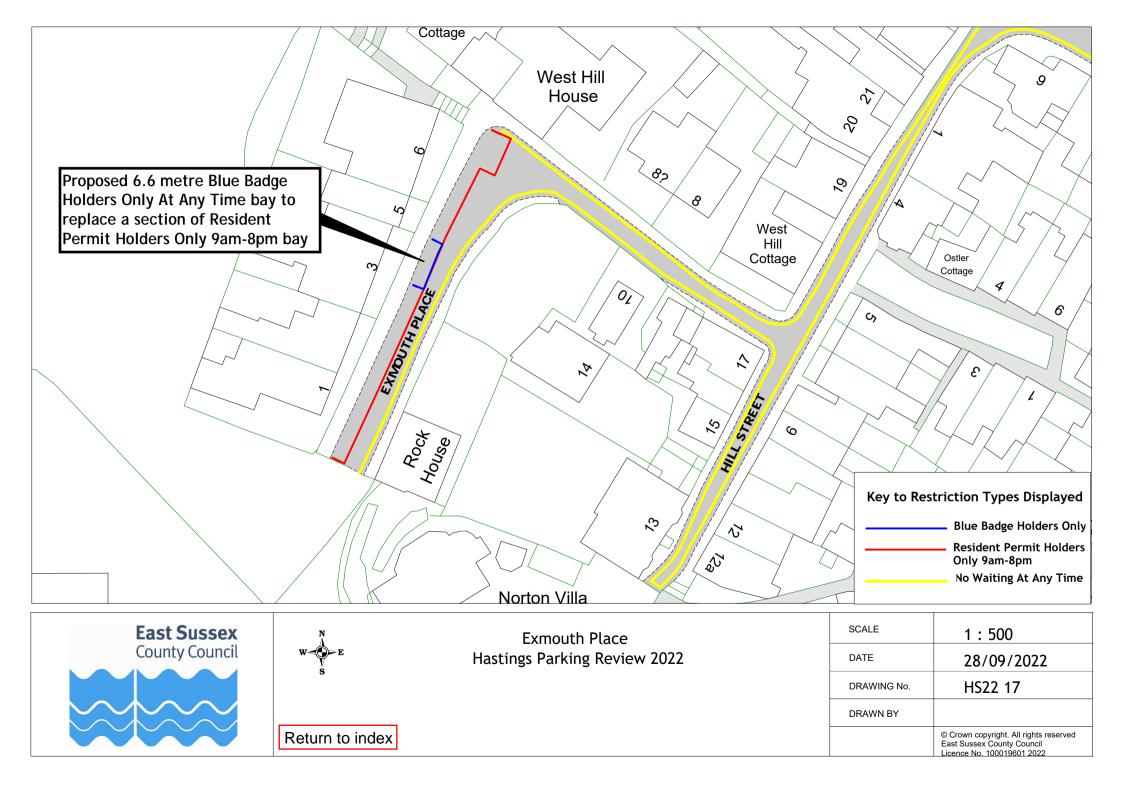


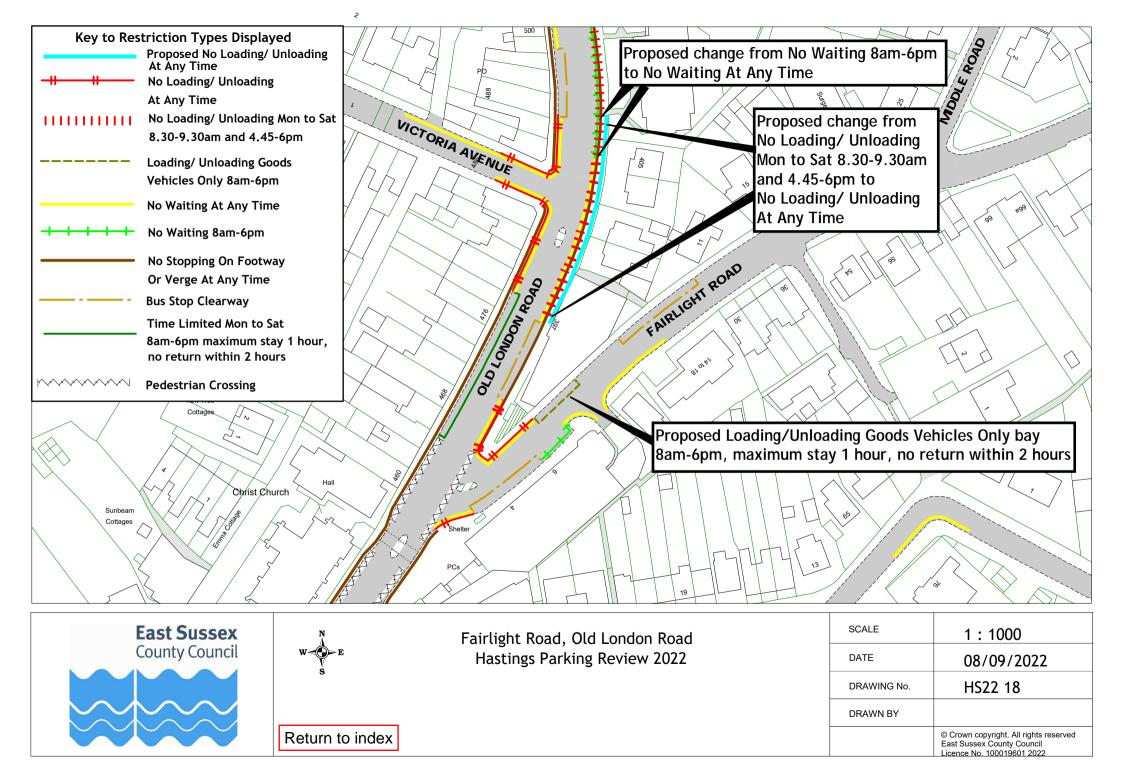


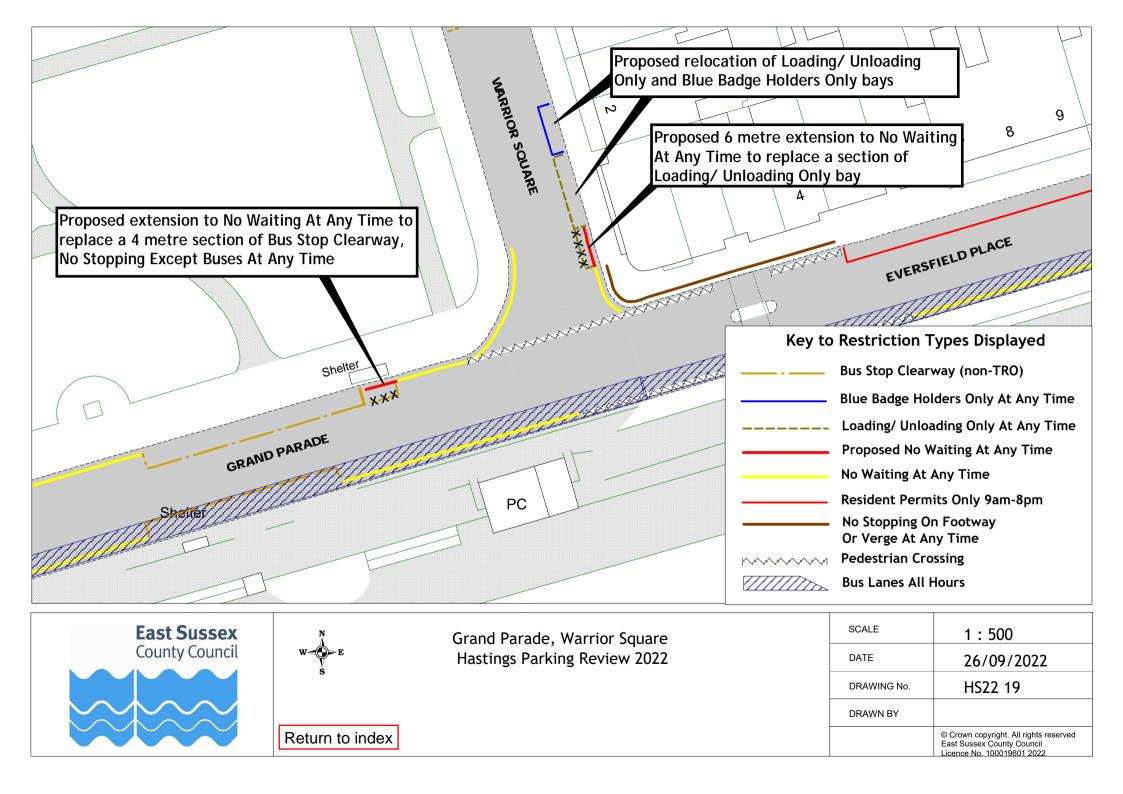


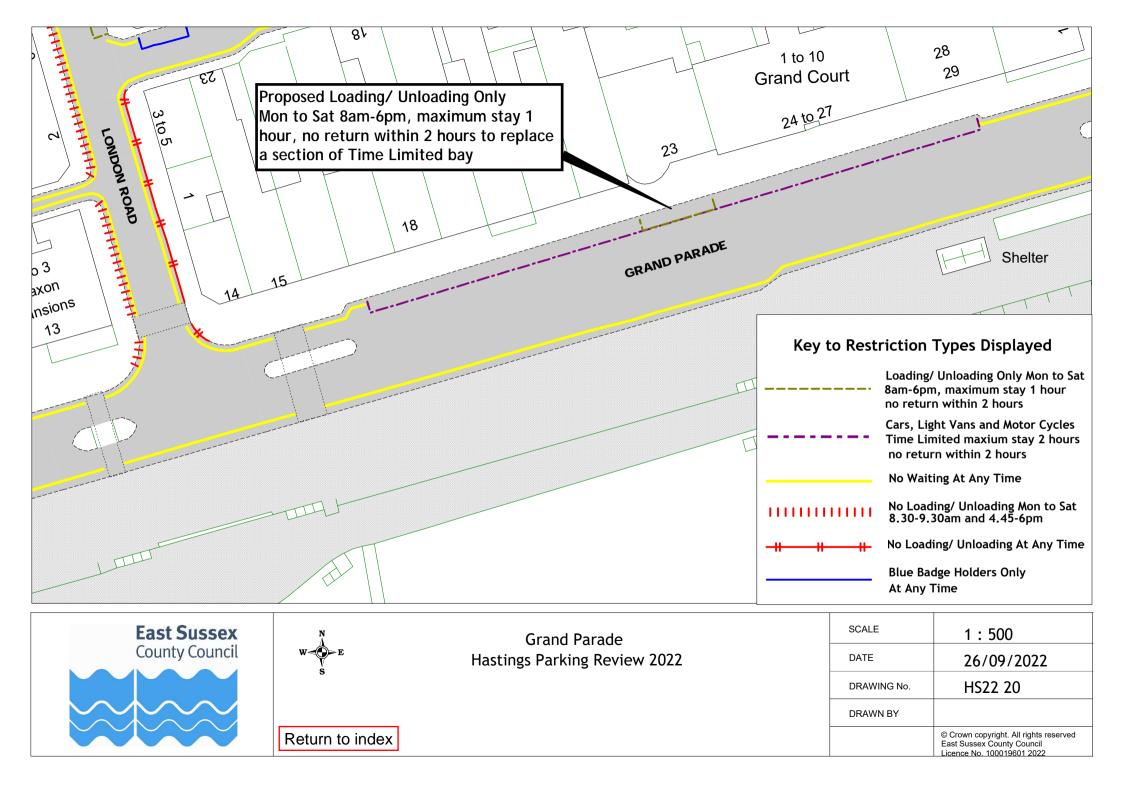


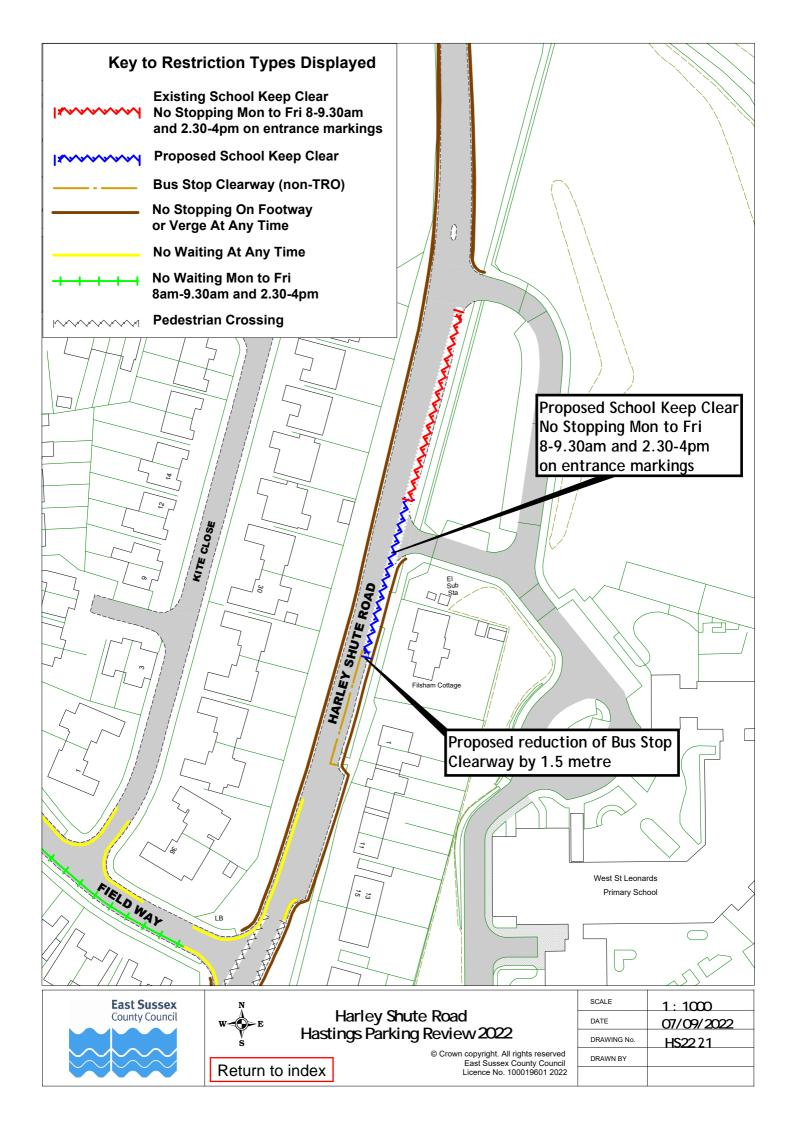


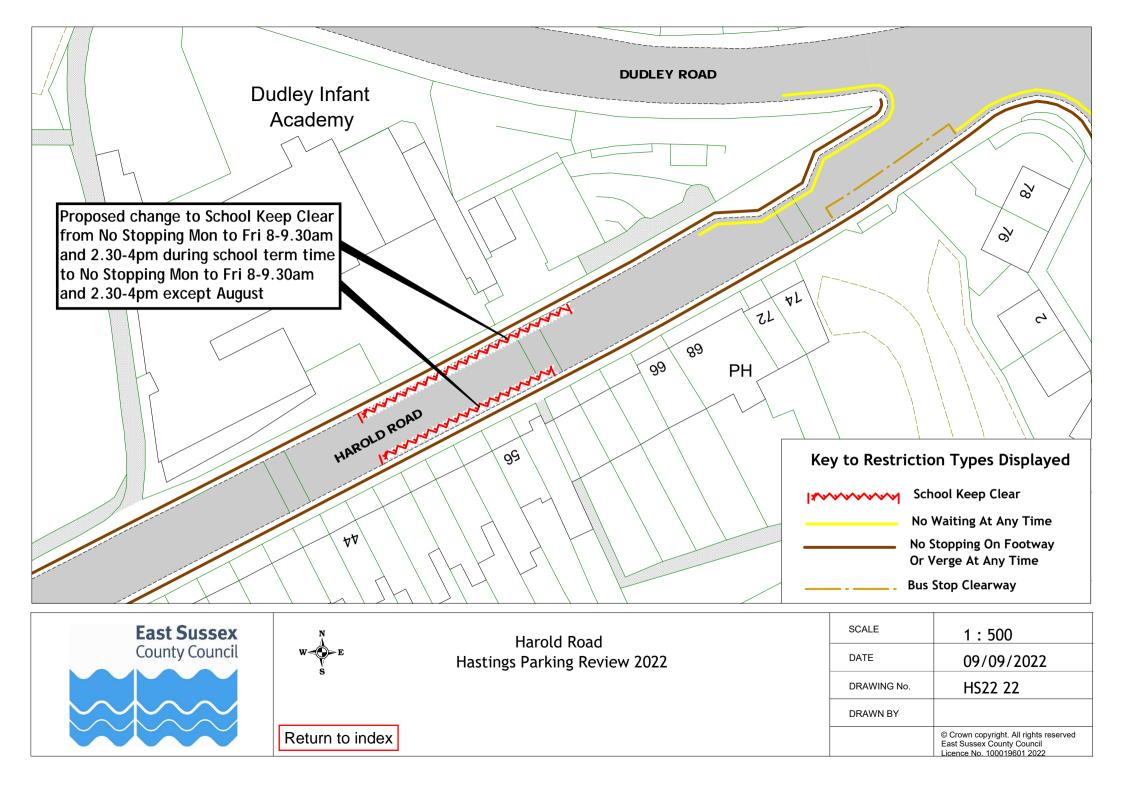


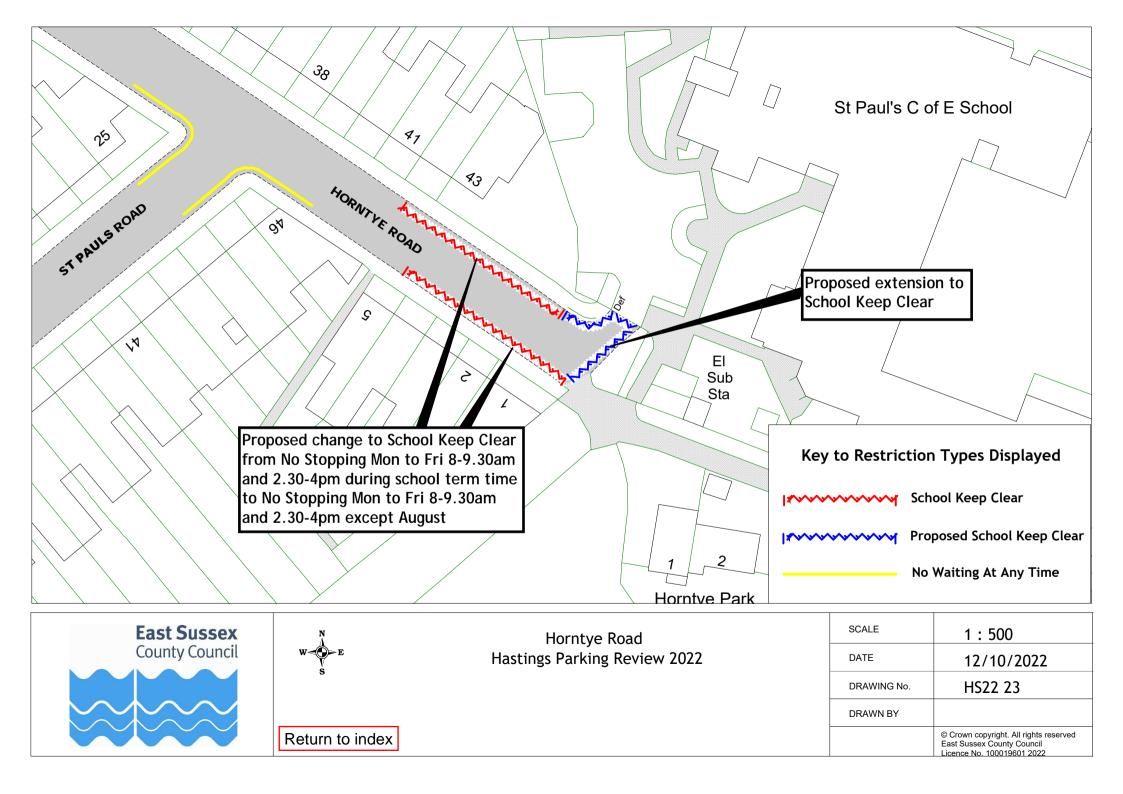


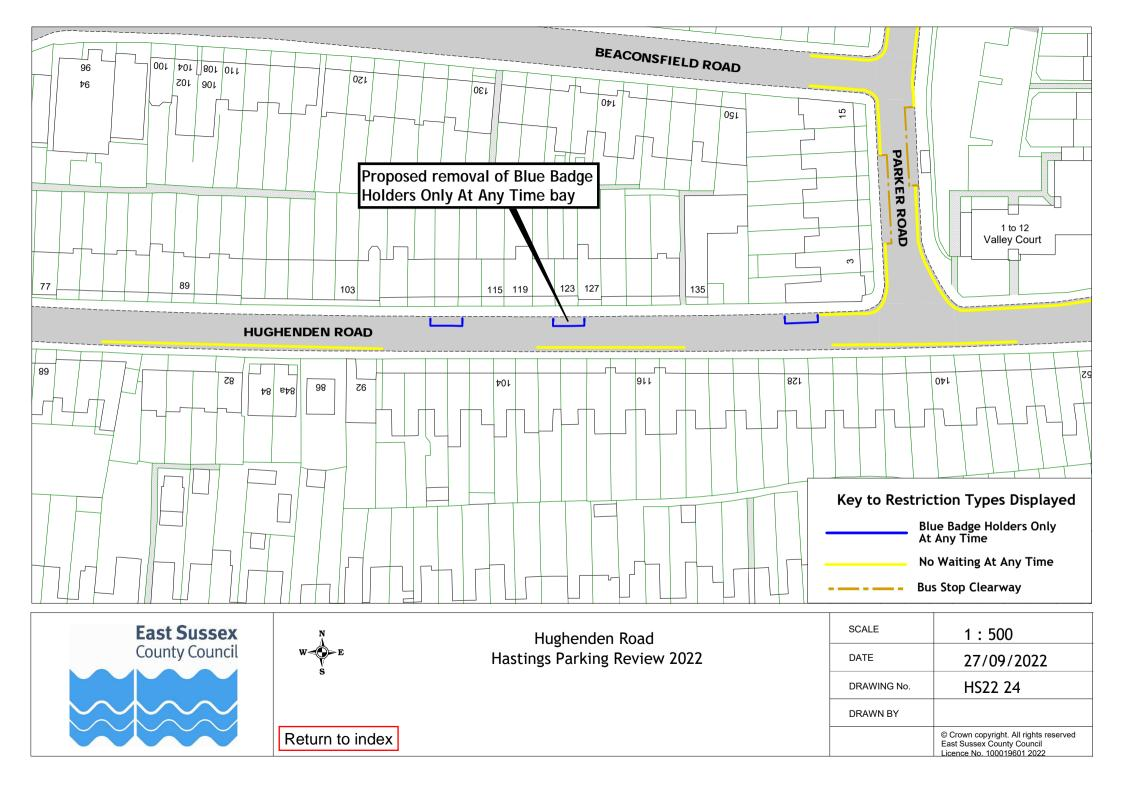


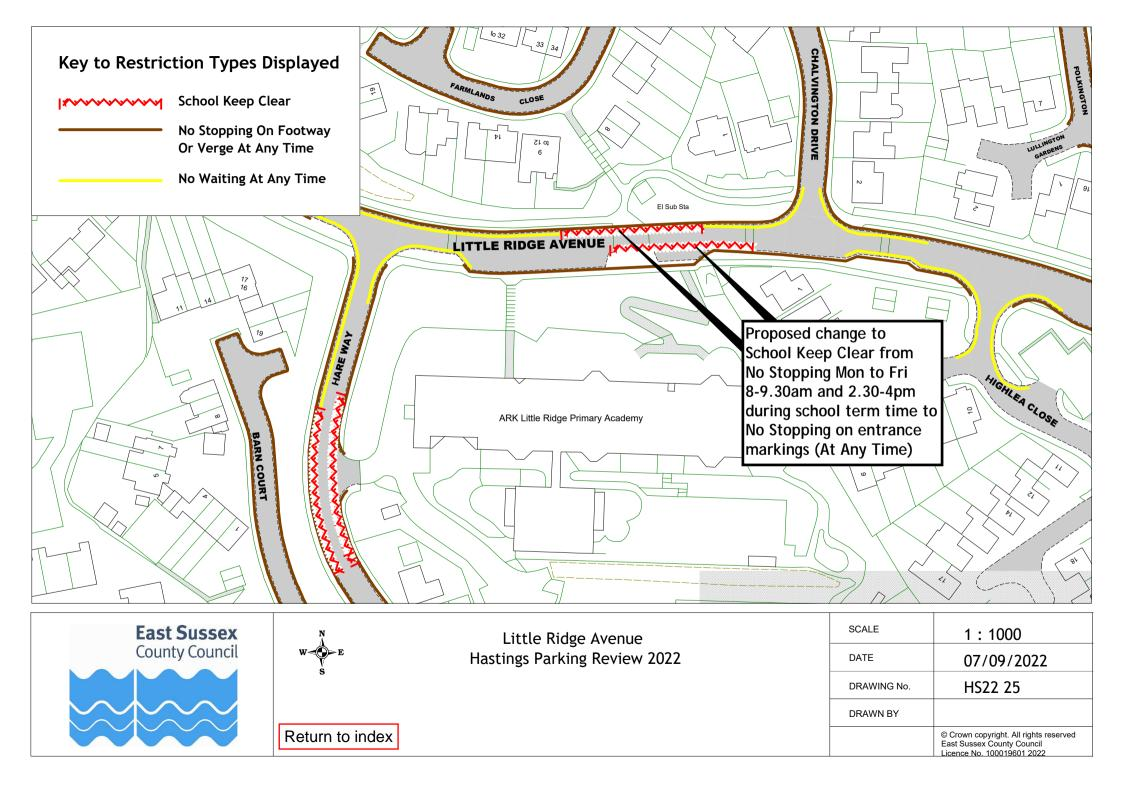


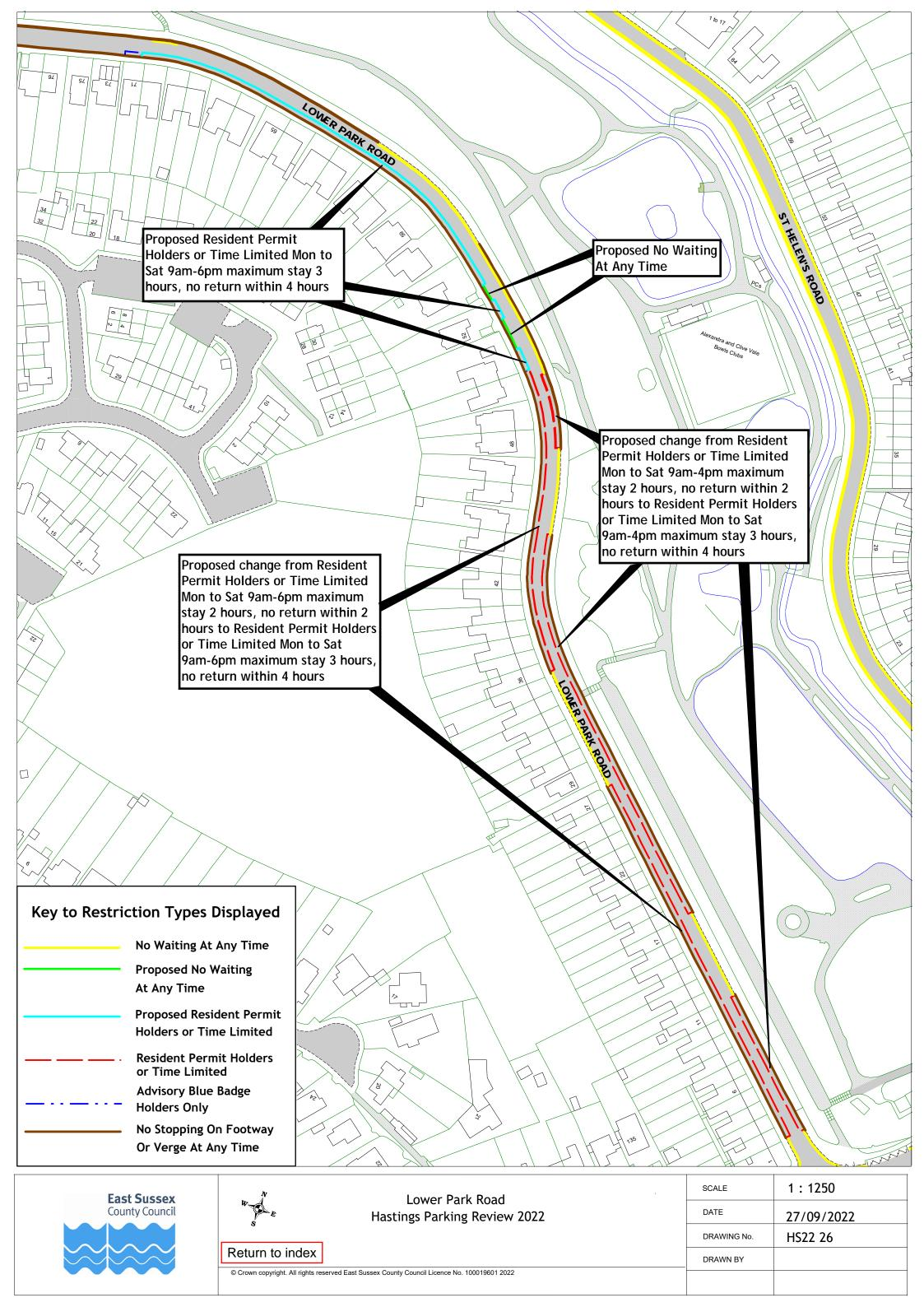


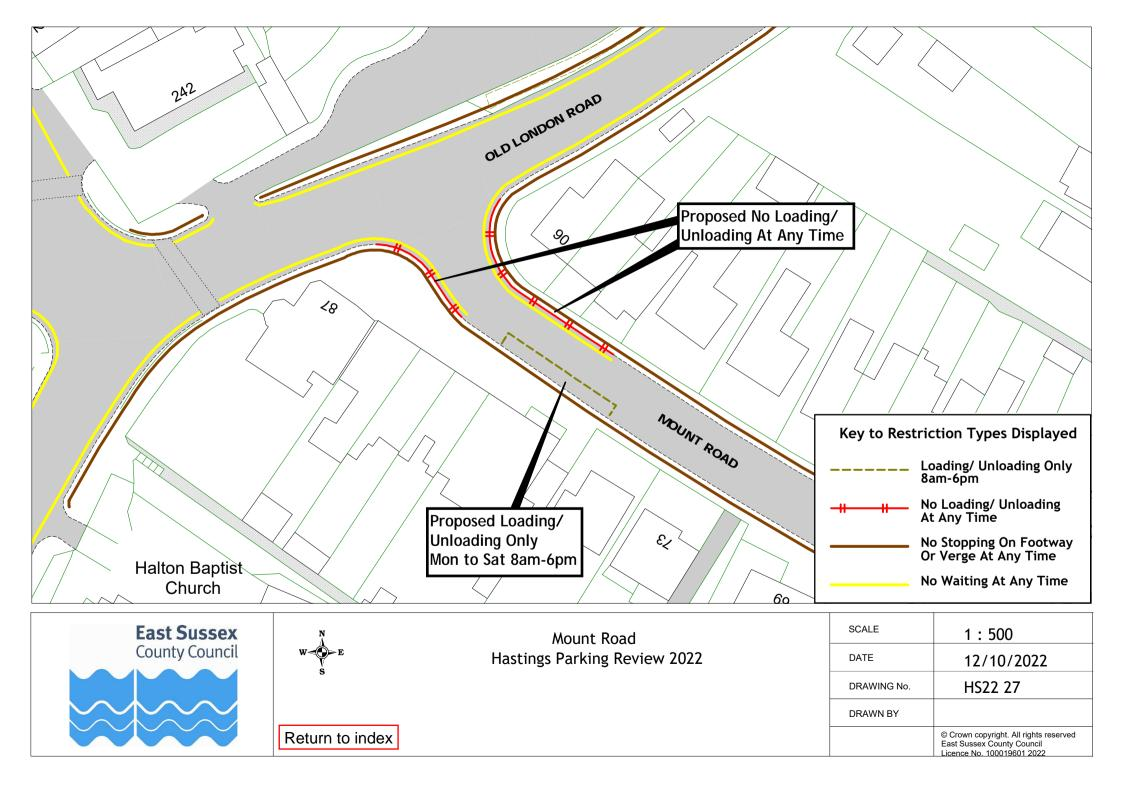


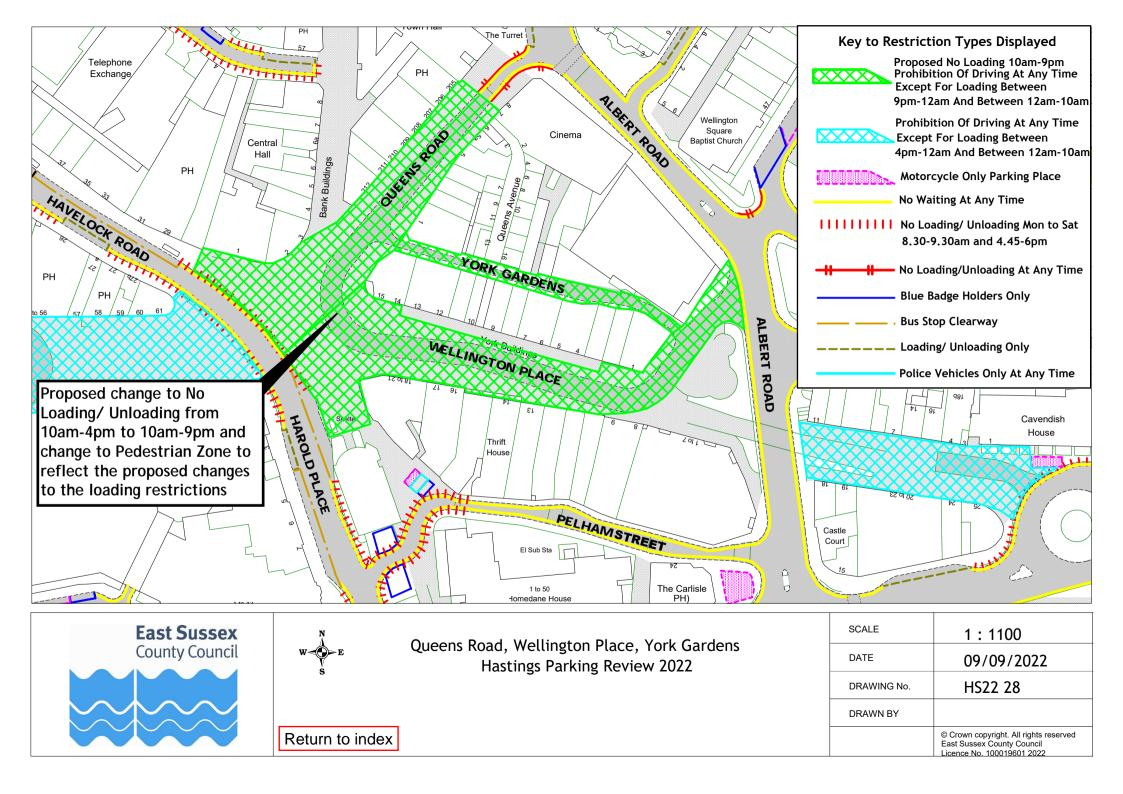


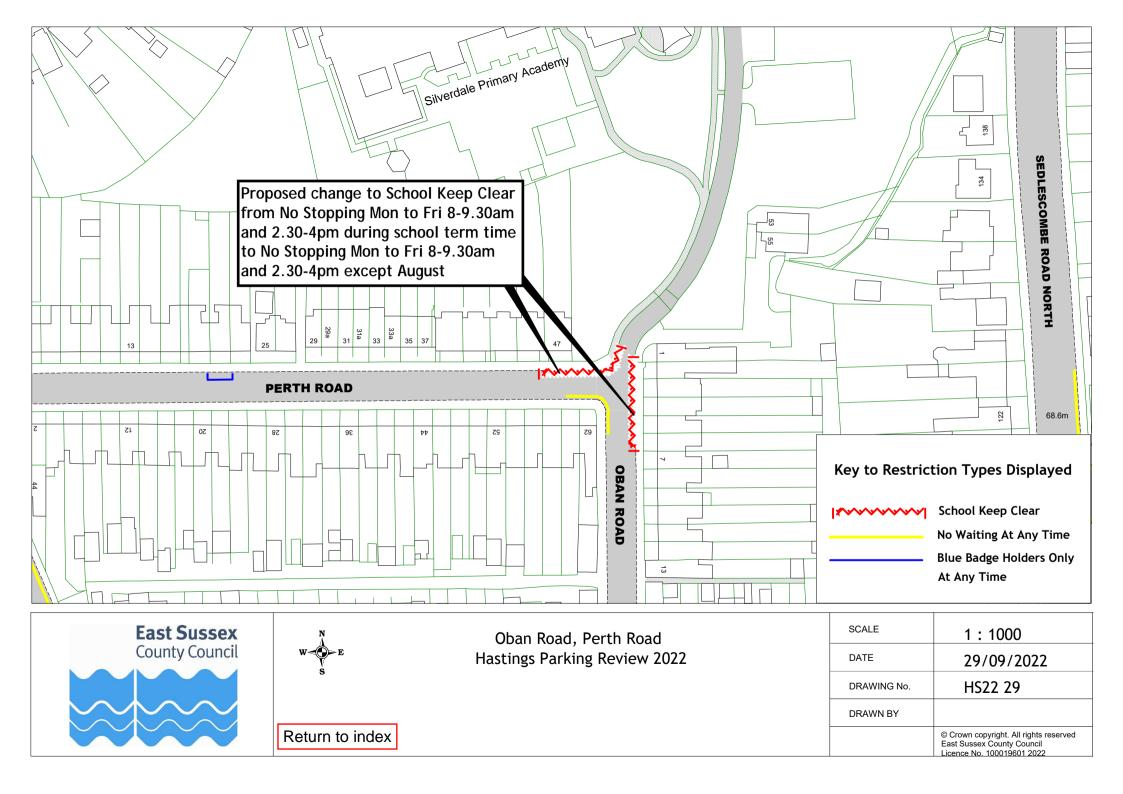


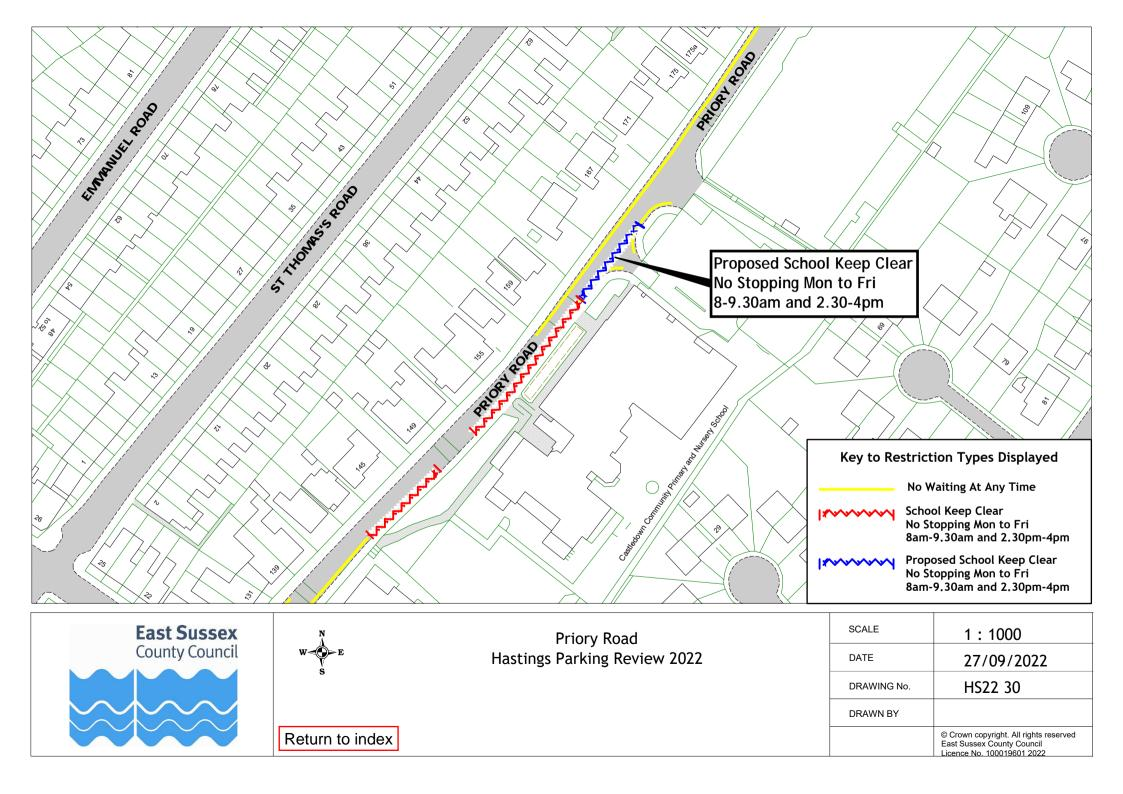


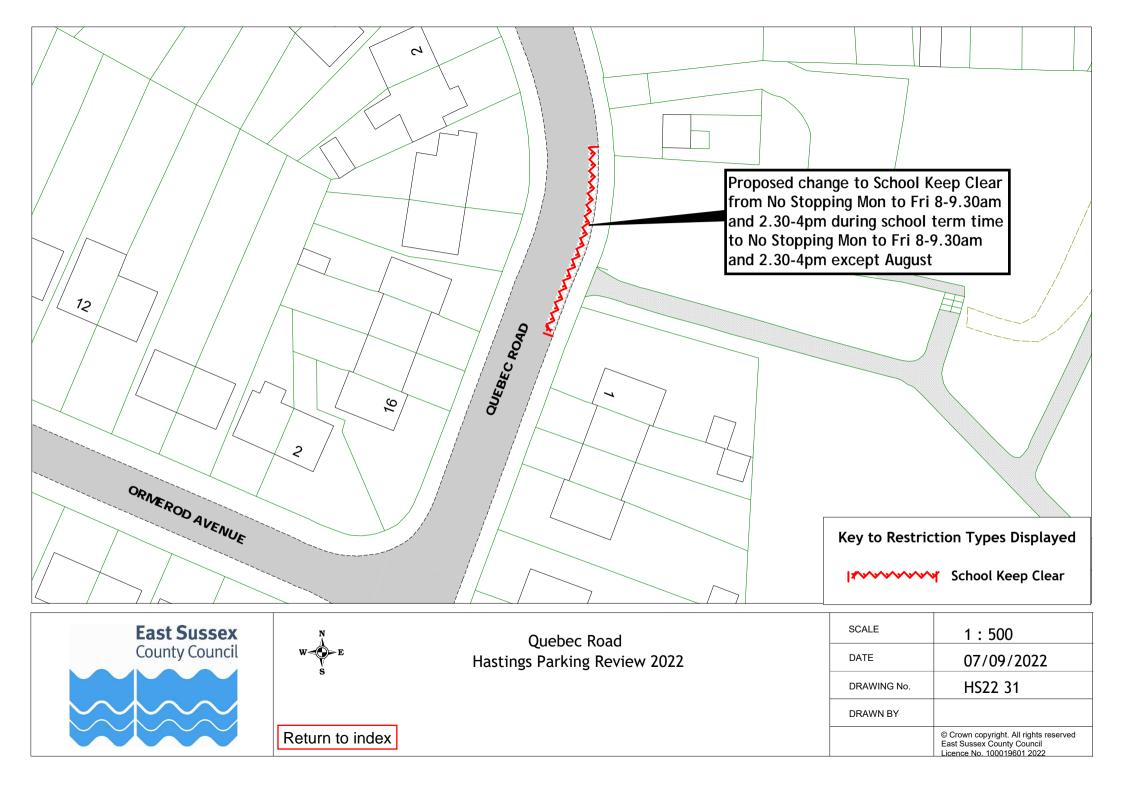


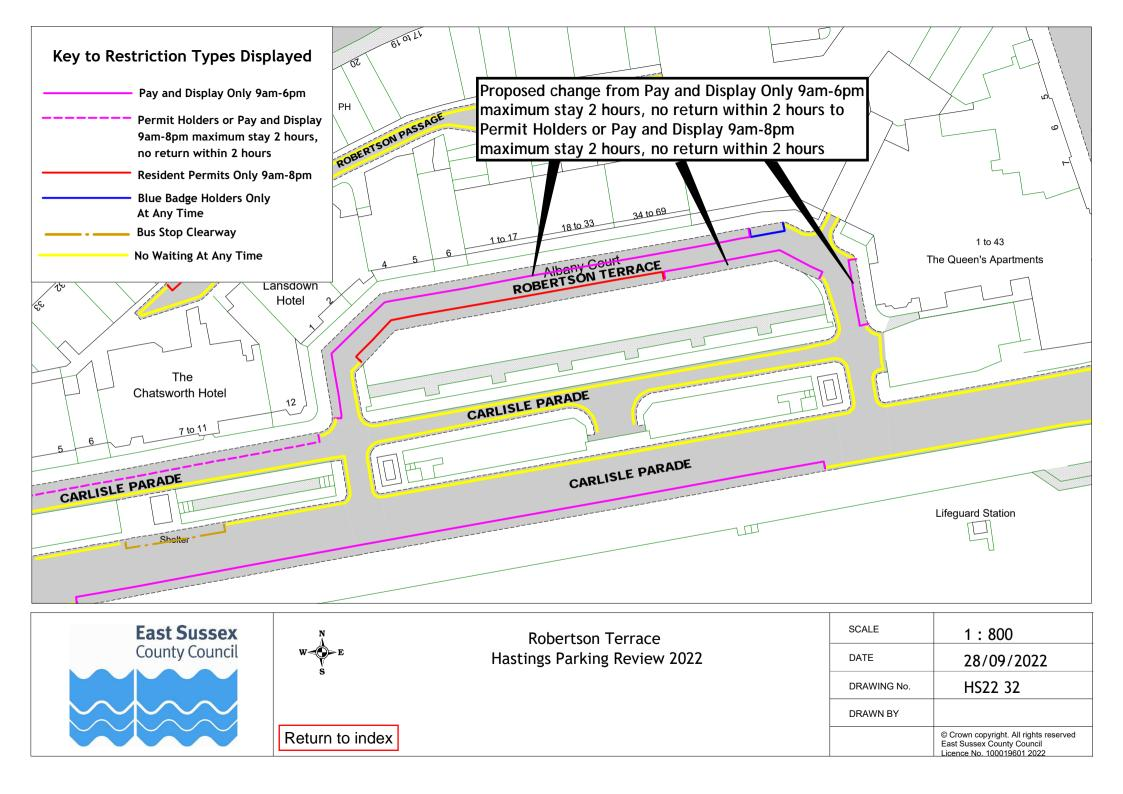


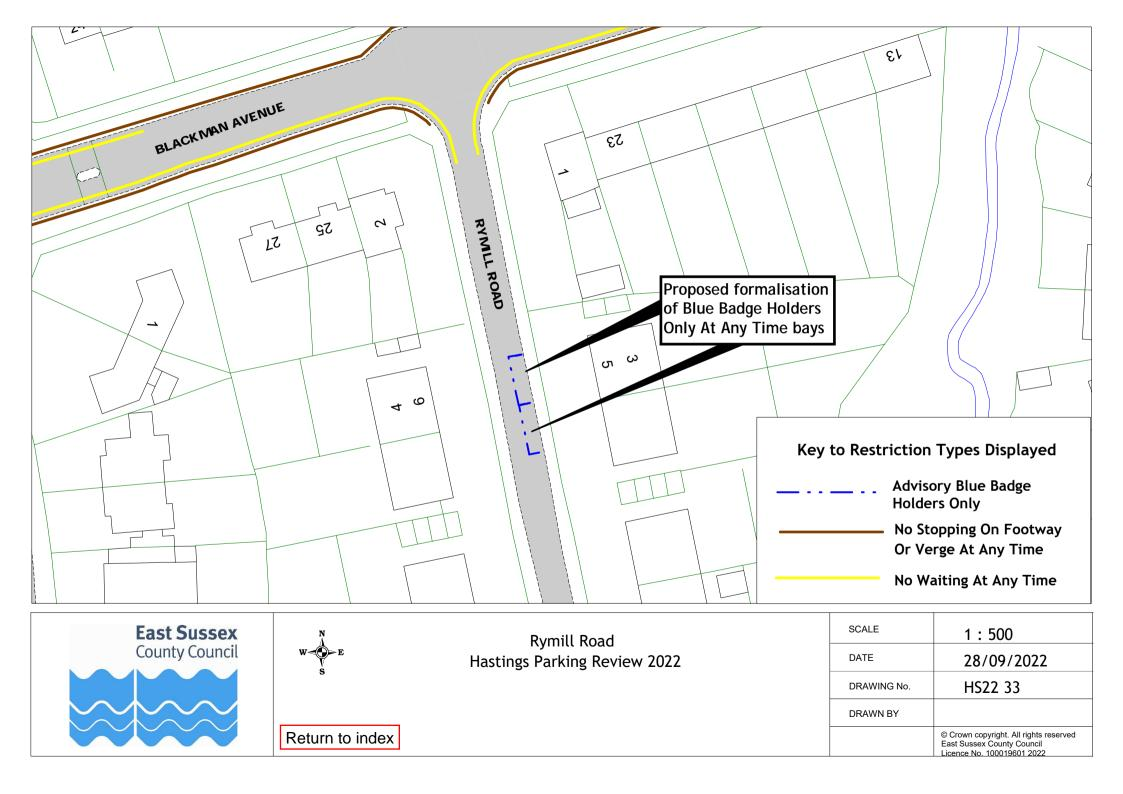


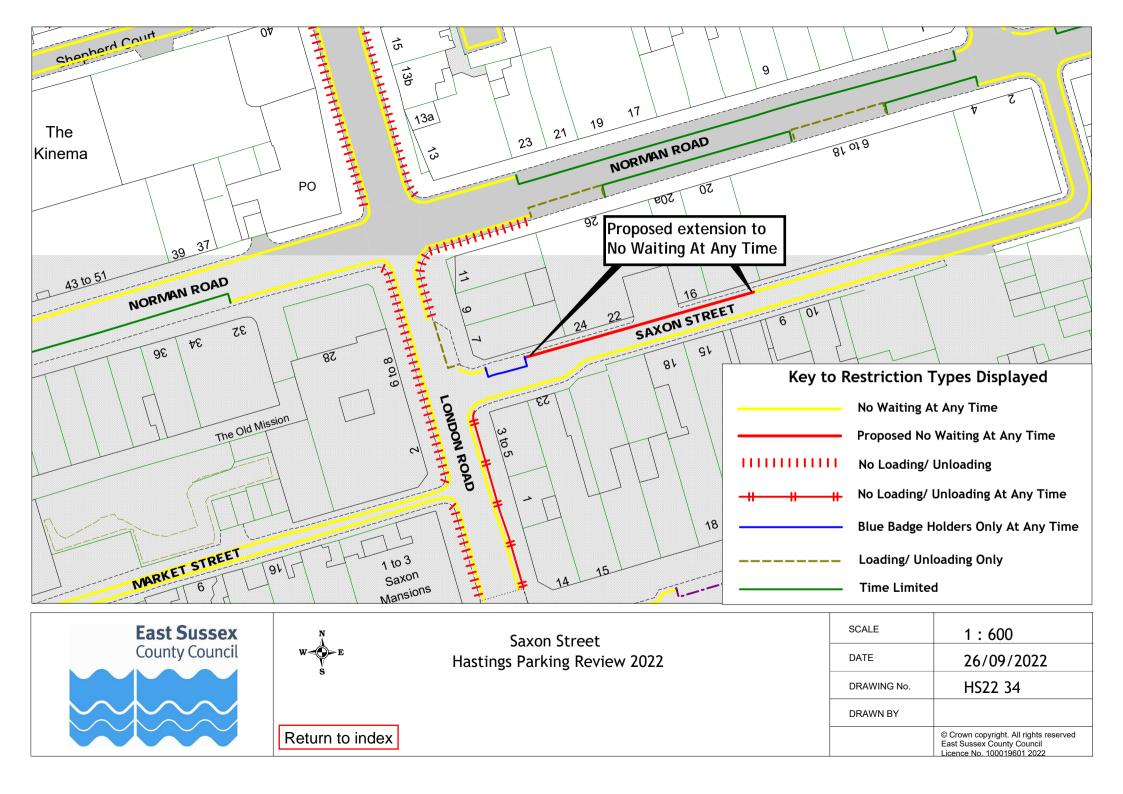


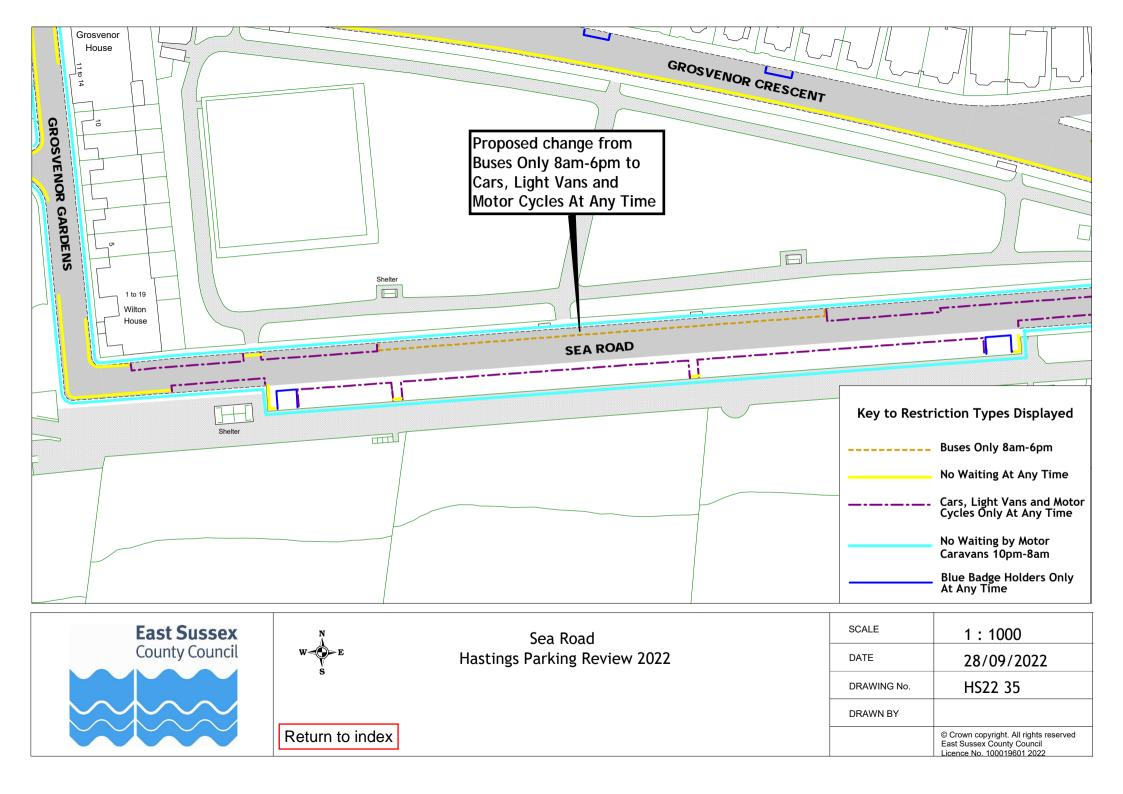


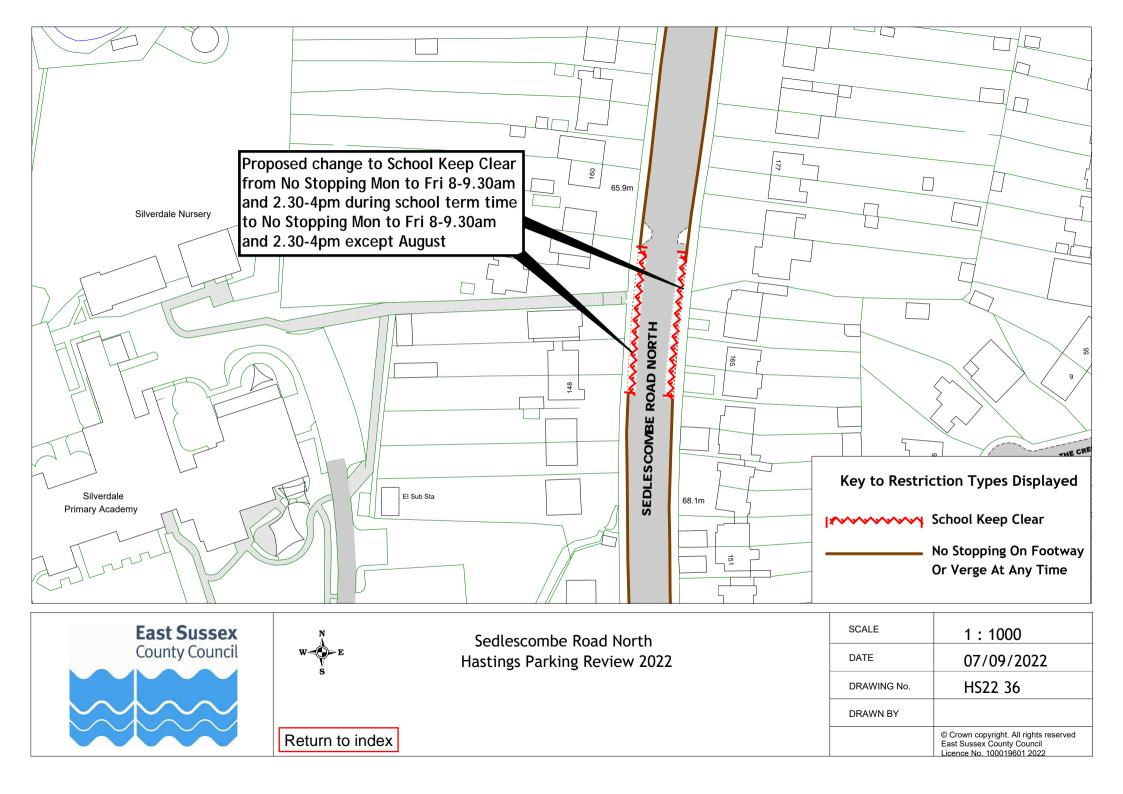


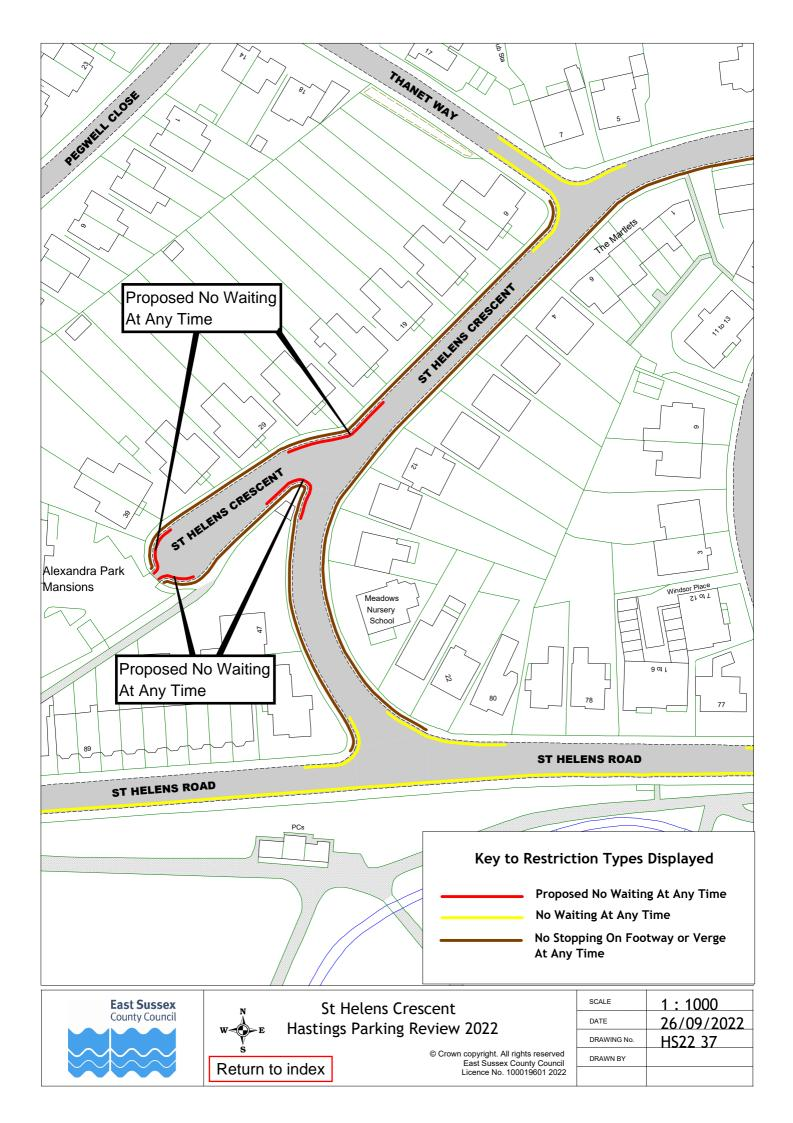


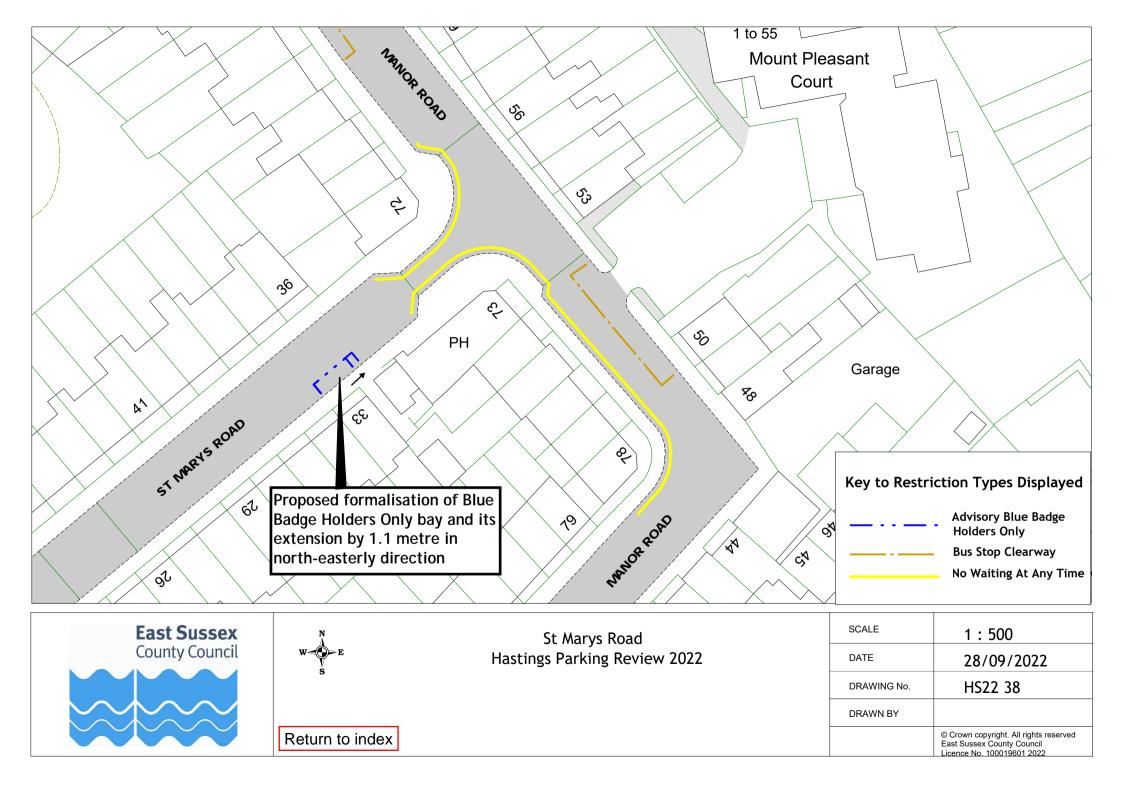


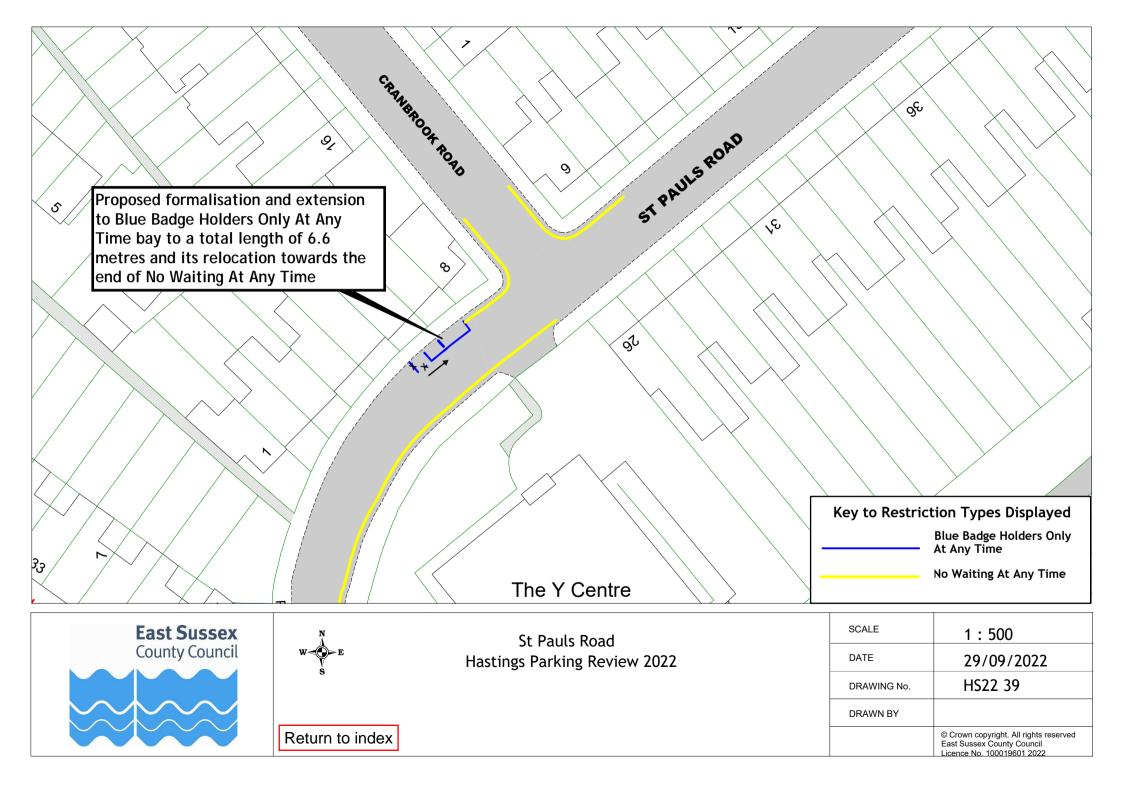


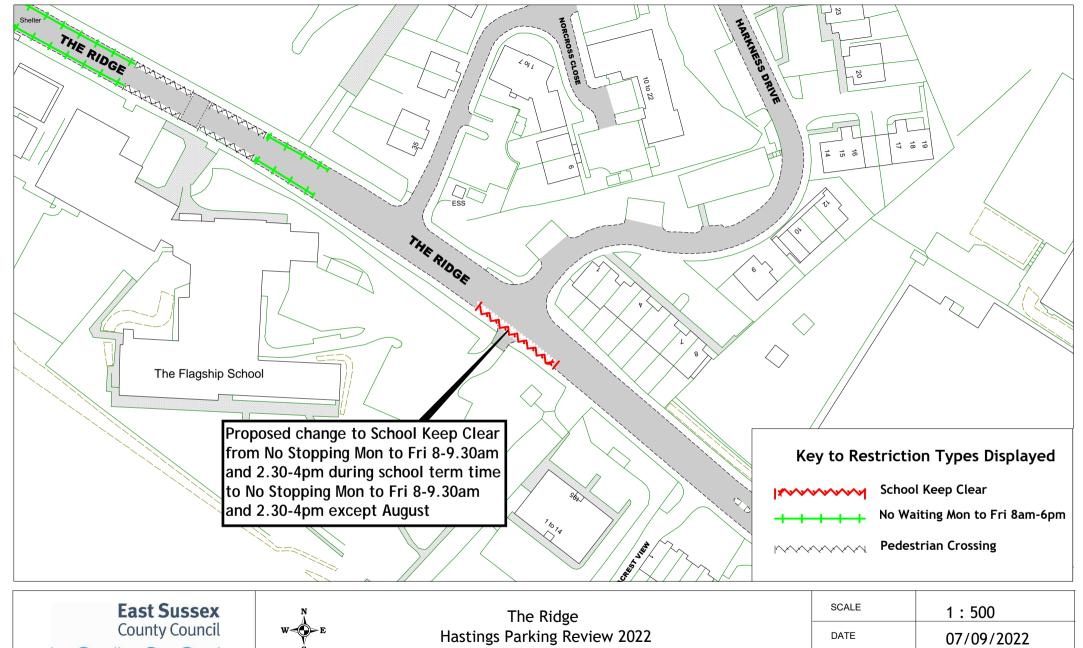
















SCALE	1:500
DATE	07/09/2022
DRAWING No.	HS22 40
DRAWN BY	
	© Crown copyright. All rights reserved East Sussex County Council Licence No. 100019601 2022

Return to index

