

# Lewes Parking Review 2

## Formal Consultation

Open 2 May 2025 to 23 May 2025

Version 1.0 23 April 2025 Parking Review Team

# The parking review process



We are continually reviewing our parking schemes to make sure they meet the changing needs of local communities.

A parking review is carried out in each of our civil parking areas every 16 to 18 months. In each review we consider requests for new controls and requests for changes to existing controls.

To make sure our schemes remain lawful there is a formal, legal process that must be followed when making changes or introducing new restrictions. The review process usually includes two rounds of consultation and normally takes 16 to 18 months to complete.

You can find out more about the parking review process, including how to request new or changes to existing restrictions for consideration in the next review, by visiting our website at

eastsussex.gov.uk/parking/parking-reviews

# **Providing feedback**

Your views are important to us.

Please take the time to look at the proposals carefully and tell us your views by completing the online survey.

In particular we would like to know:

- which road and drawing number you are commenting on,
- whether you support or do not support the proposals and your reasons, and
- any other comments you may have.

If you are unable to complete the online survey, or would like more information about the proposals, then please contact us using the details provided on this page.

Please note that even if you responded to the informal consultation you will need to make a representation if you support or object to the formal proposals included in this consultation.

For your representation to be fully considered you must make it in writing, and it must be received by the closing date of 23 May 2025.

### Complete the online survey

• This is the preferred way to provide feedback as it gathers a range of useful information. The survey can be found on the consultation hub at

consultation.eastsussex.gov.uk/economy-transportenvironment/lewes-2-formal/

### Send us an email

• You can email the Parking Review Team at

parking.escc@eastsussex.gov.uk

### Write us a letter

• If you would prefer to write a letter you can send it to

Parking Team East Sussex County Council County Hall St Anne's Crescent Lewes East Sussex BN7 1UE

### Call us directly

• For general enquiries you can call the team directly on

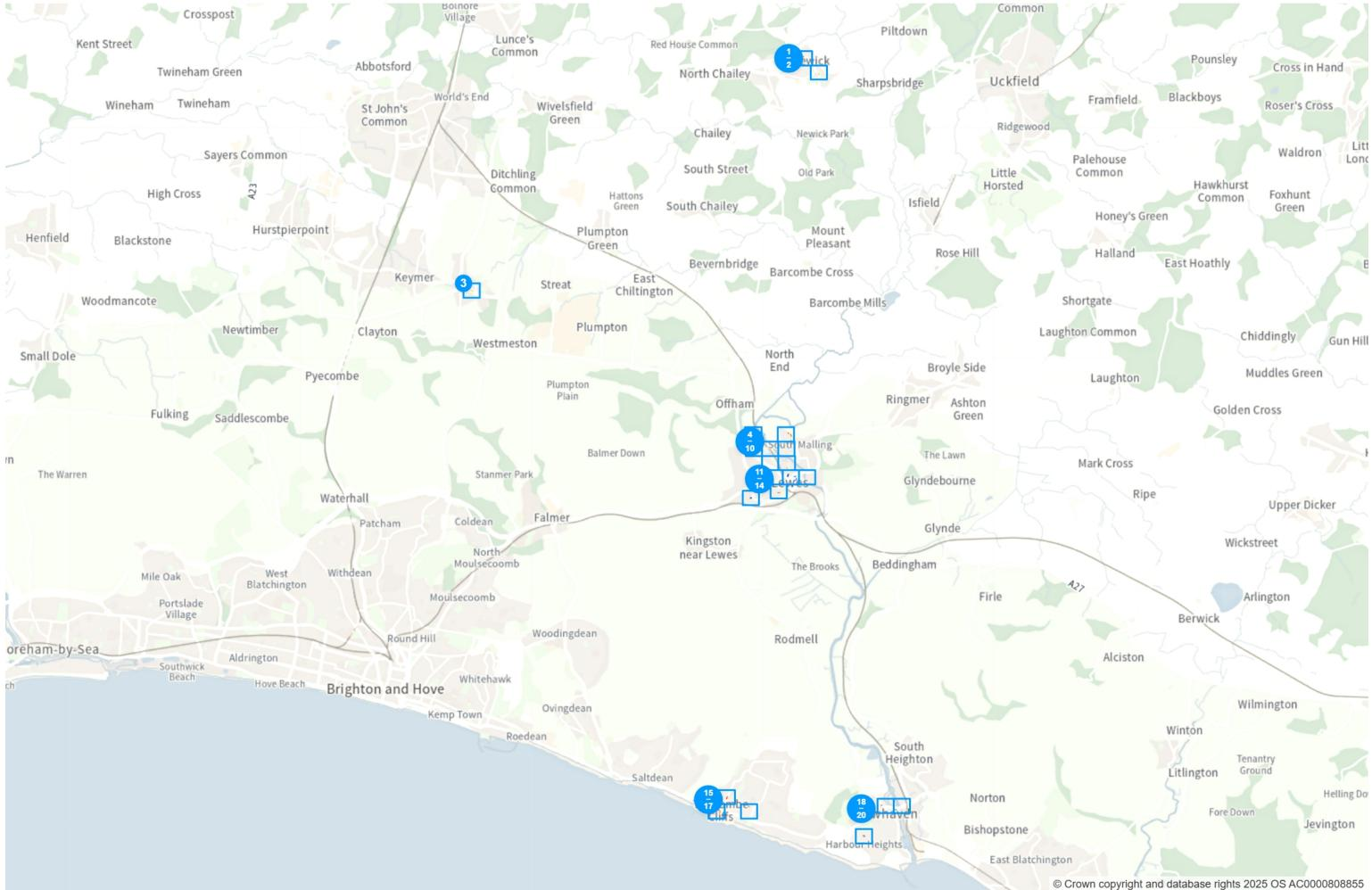
01323 466244

## Drawings Index - Lewes Formal Review 2

## Plan Pack 1

Мар	Streets included					
1	Newick Hill junction with High street - Newick					
2 湤	Church Road - Newick					
3 湤	Lewes Road - Ditchling					
4 湤	Waldshut Road - Lewes					
5 ≫	Old Malling Way junction with Lamber Place and Harvard Close - Lewes					
6 湤	Blois Road, Crisp Road, Evelyn Road - Lewes					
7 湤	Lee Road - Lewes					
8 ≫	Old Malling Way near Boughey Place - Lewes					
9 »»	Newton Road - Lewes					
10 湤	Brook Street - Lewes					
11 湤	East Street, Albion Street, High Street, Sun Street, Station Street - Lewes					

Мар	Streets included		
12 湤	Court Road, Morris Road - Lewes		
13 ≫	Grange Road - Lewes		
14 湤	Valley Road - Lewes		
15 ≫	Telscombe Cliffs Way, St Peter's Avenue - Peacehaven		
16 ≫	Sussex Way - Peacehaven		
17 湤	Arundel Road West, Hoddern Avenue - Peacehaven		
18 ≫	Elphick Road junction with Lewes Road, Evelyn Avenue, Lawes Avenue - Newhaven		
19 湤	Bridge Street, Railway Road - Newhaven		
20 湤	Southdown Road - Newhaven		



#### 20 Maps

## **Static Order Guide**

## Map page indicator

Shows current map number against total and indicates if the legend is split over multiple pages eg. 2a, 2b, 2c

## Change type

Indicates whether restrictions have been Added, Modified or Removed

## **Coloured spots**

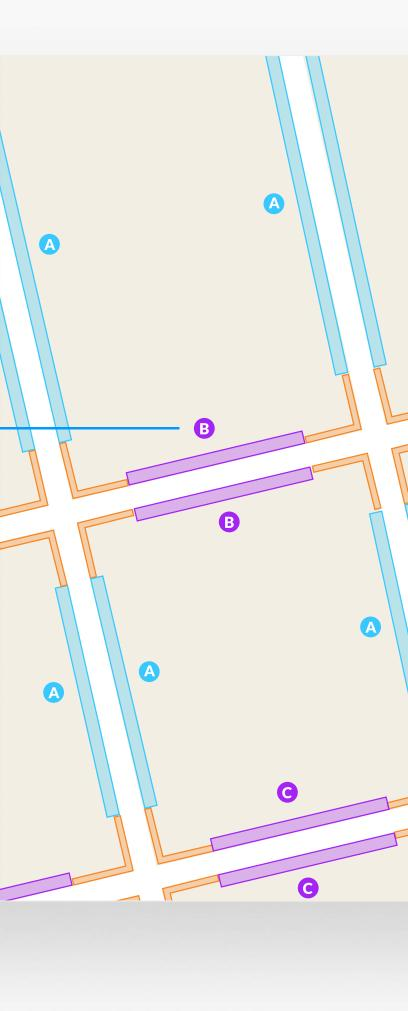
Restrictions with different attributes are marked with a lettered spot

## **Restriction icons**

✤ Min sta	У	<ul> <li>Max stay</li> </ul>	$\Diamond$	No return	()	Tariff hours
▶ Up to	卧	Fuel surcharg	ge	E Event da	ıy (	i) Emissions pricing

## **Restriction durations**

Where no months or days are specified, restrictions apply all year and all week



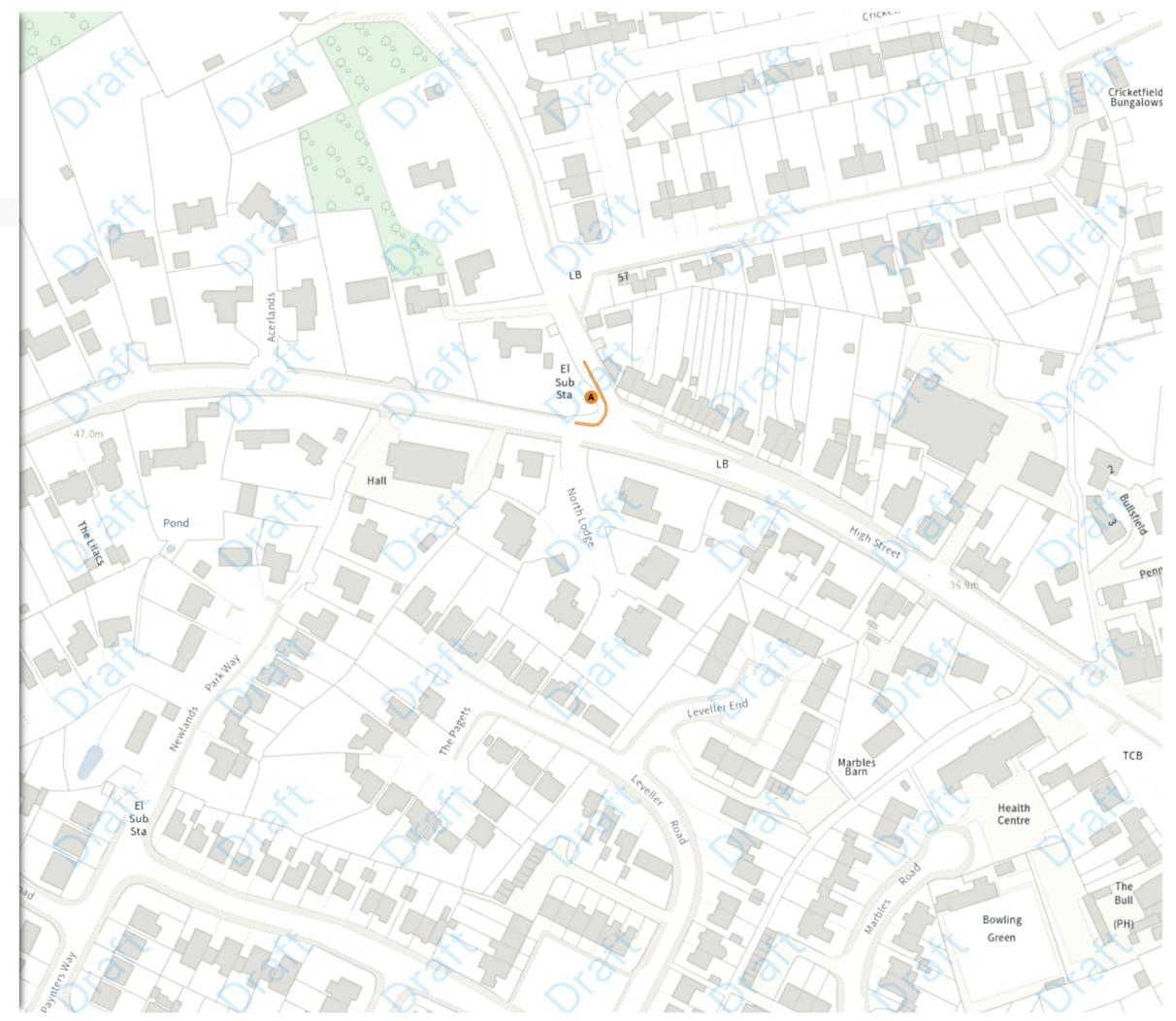


🕒 Map 1 of 20

MODIFIED

No waiting at any time

At all times





#### NW 541386.994, 121626.436 SE 541836.376, 121255.343

© Crown copyright and database rights 2025 Ordnance Survey. You are not permitted to copy, sub-license, distribute or sell any of this data to third parties in any form. Licence number AC0000808855

20

40

60m



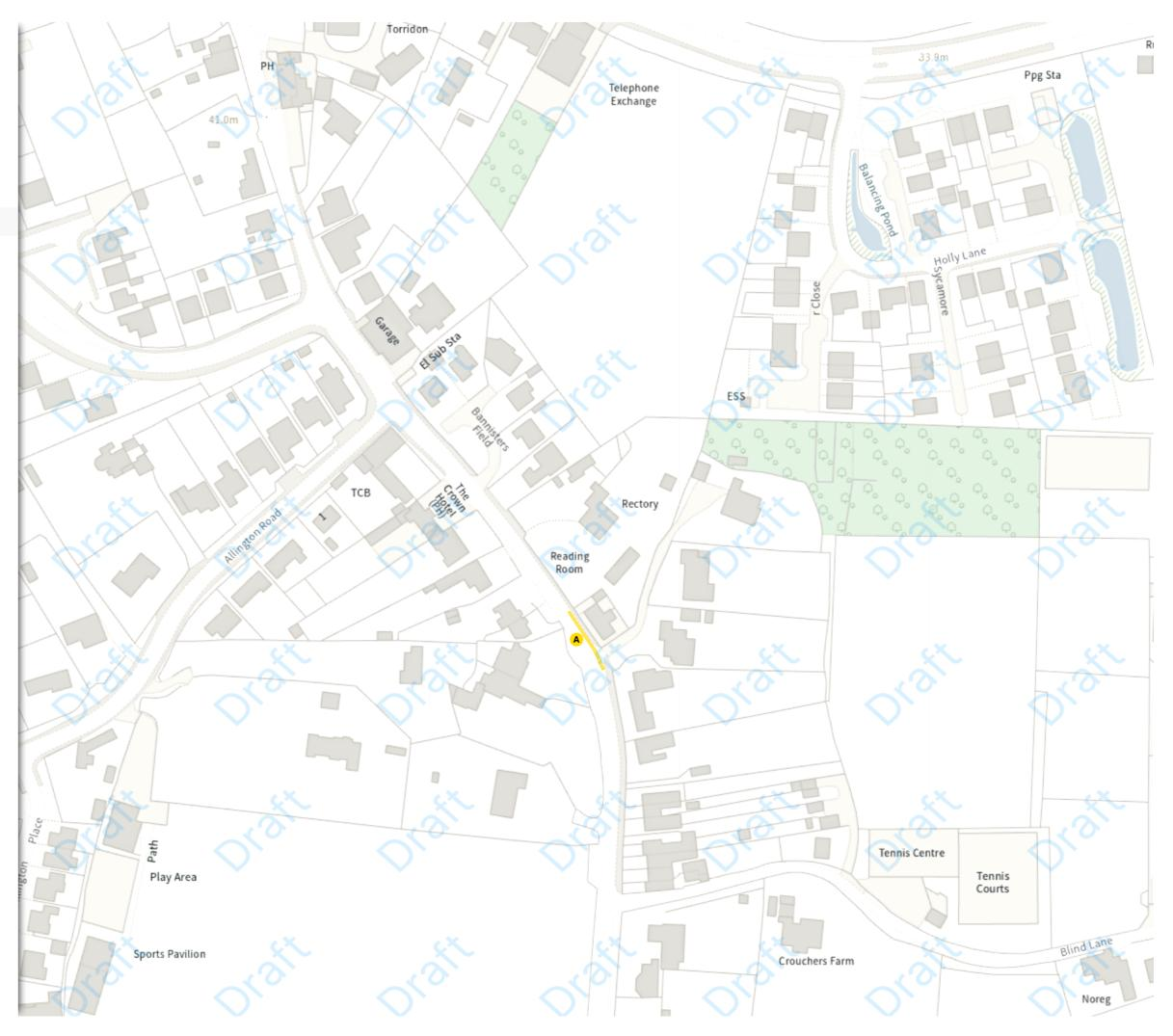
🕒 Map 2 of 20

#### ADDED

Prohibition of stopping on school entrance markings

A Jan-Jul Sep-Dec

Mon-Fri 08:00-09:30 14:30-16:00





#### **NW** 541801.448, 121257.77 **SE** 542250.892, 120886.683

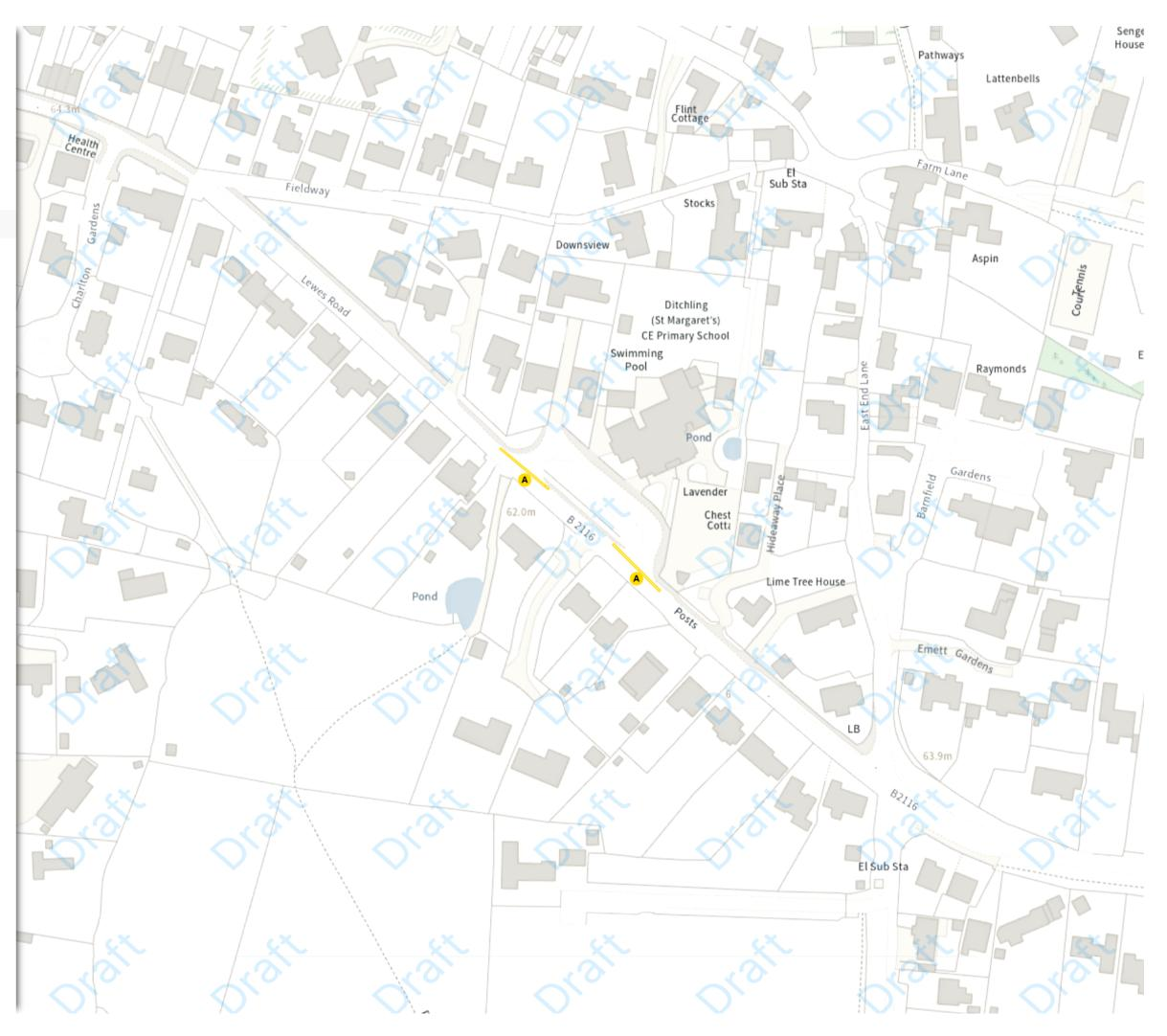


🕒 Map 3 of 20

#### ADDED

Prohibition of stopping on school entrance markings

A Jan-Jul Sep-Dec Mon-Fri 08:00-09:30 14:30-16:00





#### **NW** 532672.34, 115198.719 **SE** 533121.601, 114826.415

40

60m

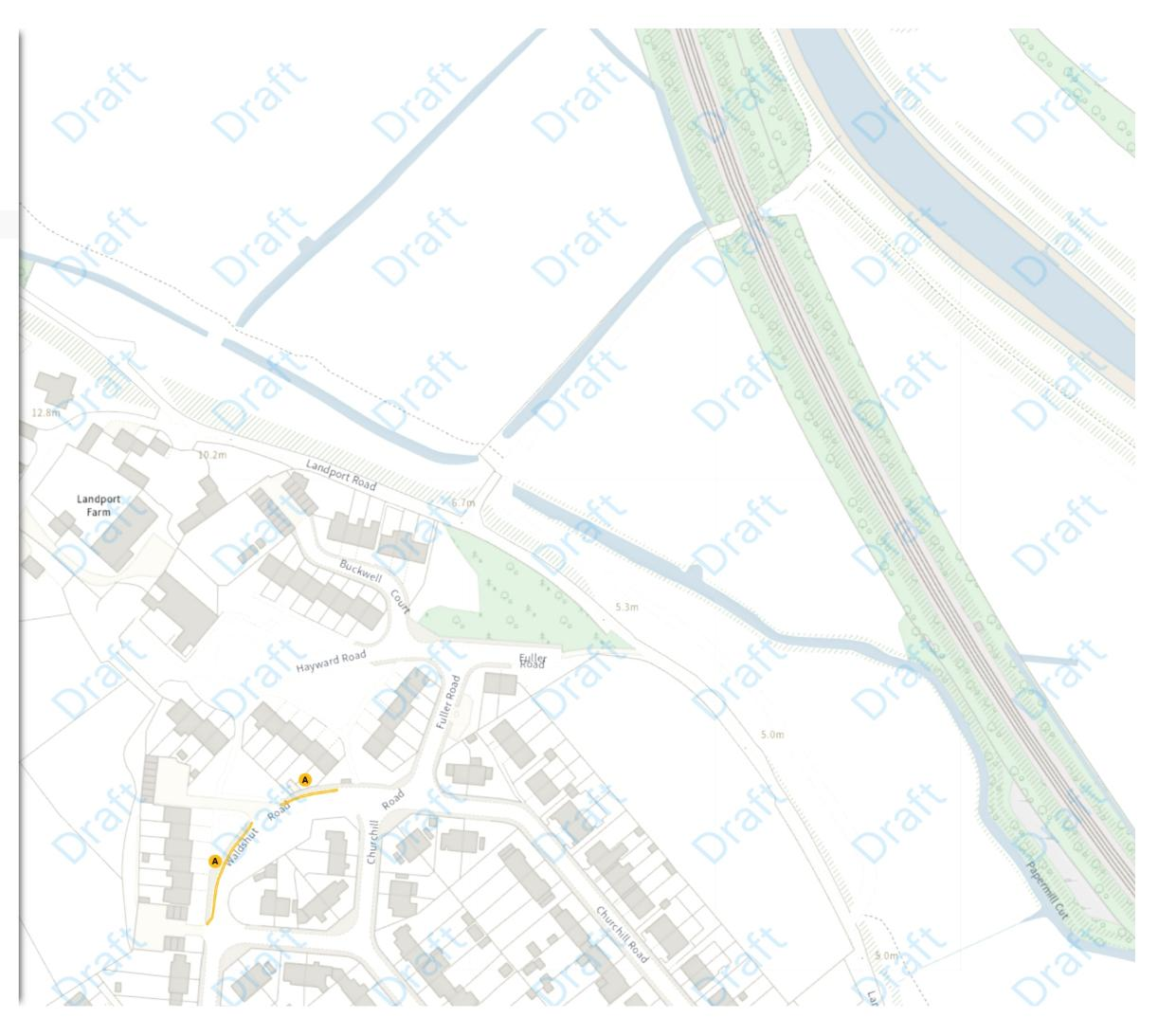



🕒 Map 4 of 20

ADDED

No waiting

A Mon-Sat 07:00-19:00





#### **NW** 540308.727, 111553.002 **SE** 540758.869, 111181.062

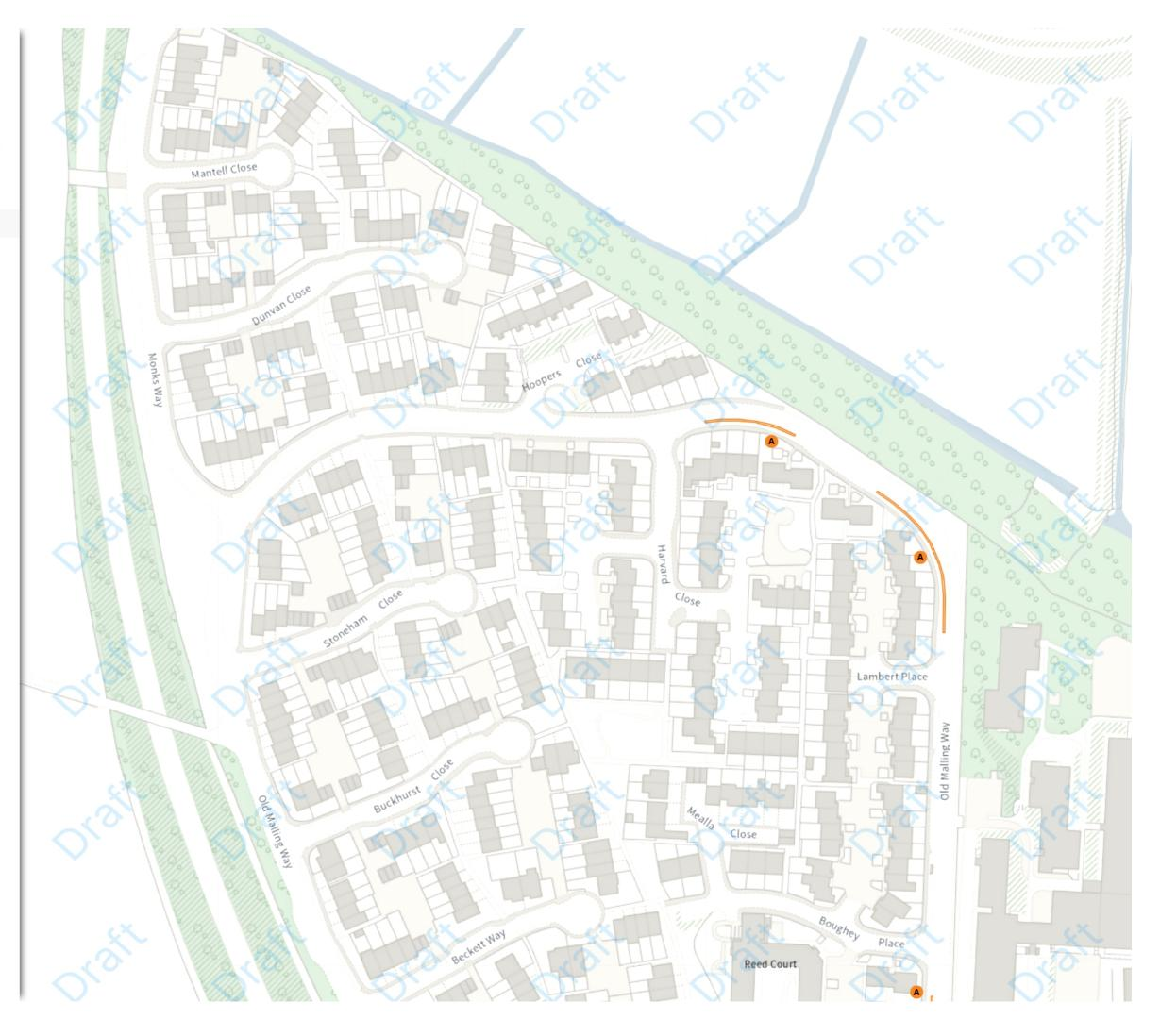


🕒 Map 5 of 20

ADDED

No waiting at any time

At all times





#### NW 541180.86, 111576.624 SE 541631.065, 111204.758

© Crown copyright and database rights 2025 Ordnance Survey. You are not permitted to copy, sub-license, distribute or sell any of this data to third parties in any form. Licence number AC0000808855

60m



🕒 Map 6 of 20

#### ADDED

Disabled persons' badge holders parking place

\land At all times

No waiting

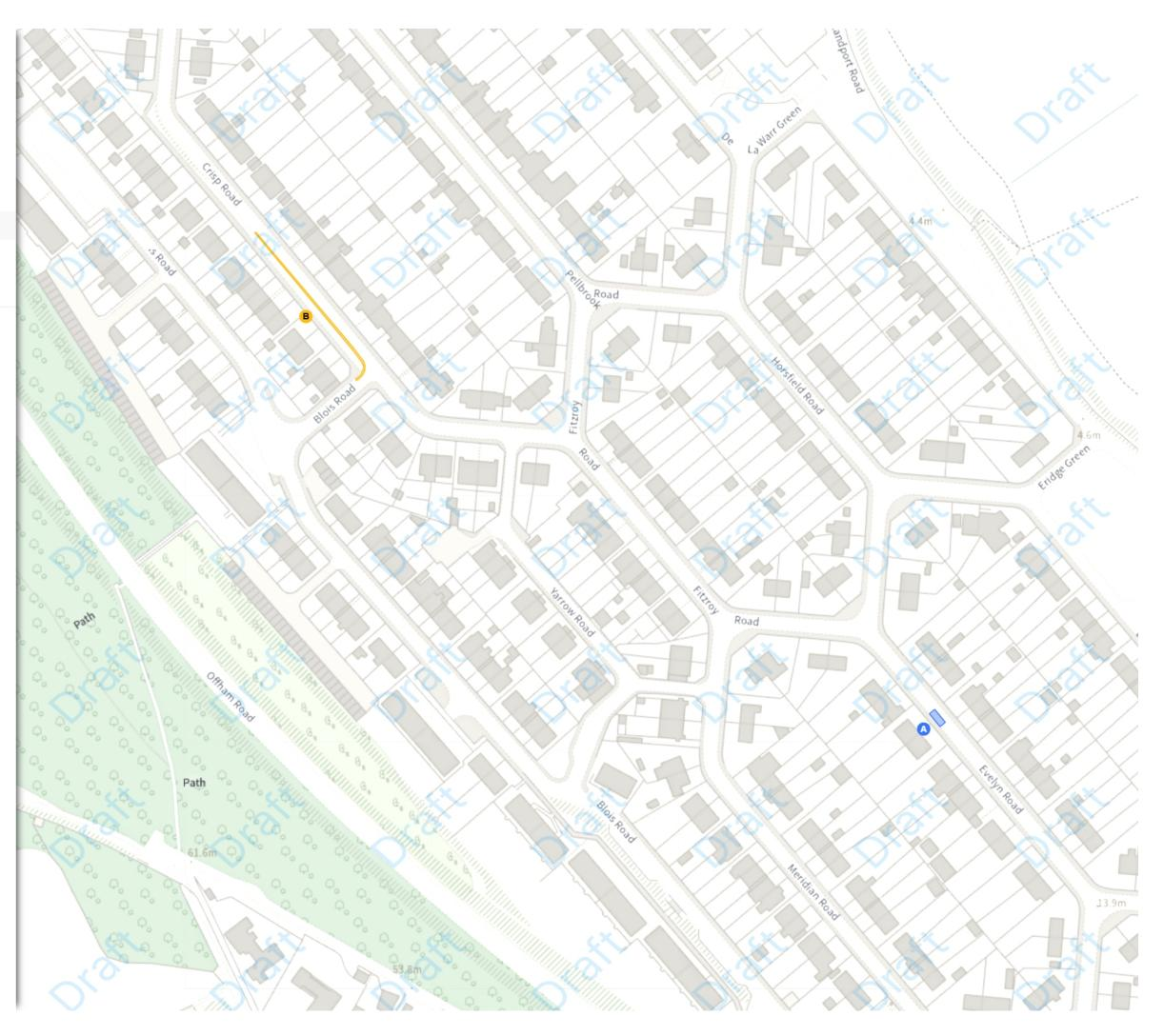
B Mon-Sat 07:00-19:00



NW 540333.889, 111173.523 SE 540784.064, 110801.557

40

60m



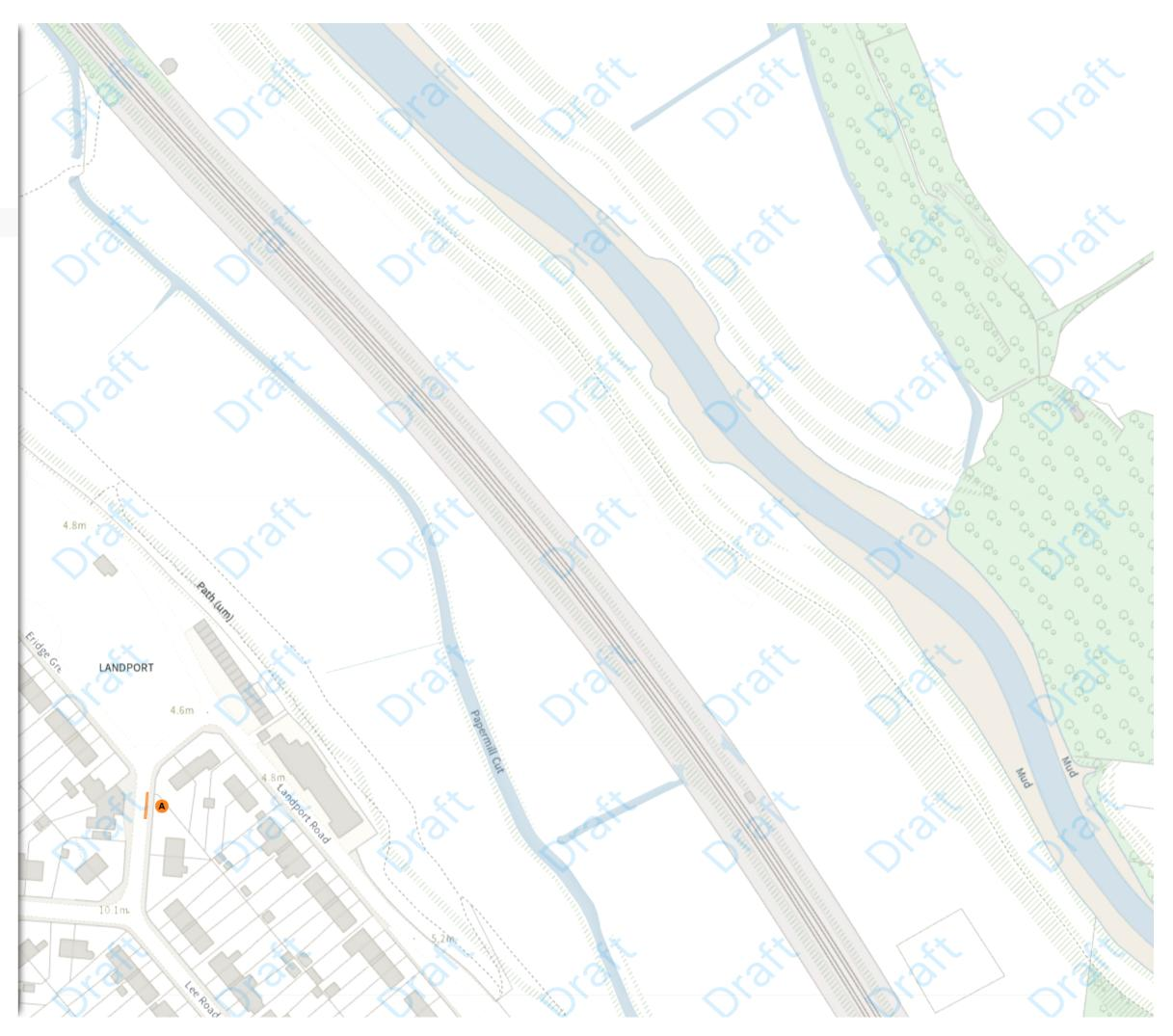


🕒 Map 7 of 20

ADDED

No waiting at any time

At all times





#### **NW** 540769.893, 111185.315 **SE** 541220.1, 110813.386

© Crown copyright and database rights 2025 Ordnance Survey. You are not permitted to copy, sub-license, distribute or sell any of this data to third parties in any form. Licence number AC0000808855

40

60m



🕒 Map 8 of 20

ADDED

No waiting at any time

At all times





**NW** 541205.897, 111197.143 **SE** 541656.135, 110825.251

60m



🕒 Map 9 of 20

ADDED

No waiting

A Mon-Sat 07:00-19:00





▲ Scale: 1:1250 0 20 40 60m

NW 540787.536, 110805.794 SE 541237.776, 110433.837



🕒 Map 10 of 20

#### ADDED

Disabled persons' badge holders parking place

#### MODIFIED

No waiting at any time

B At all times

#### REMOVED

Shared

#### C Paid-for parking place

Mon-Sat 09:00-17:00

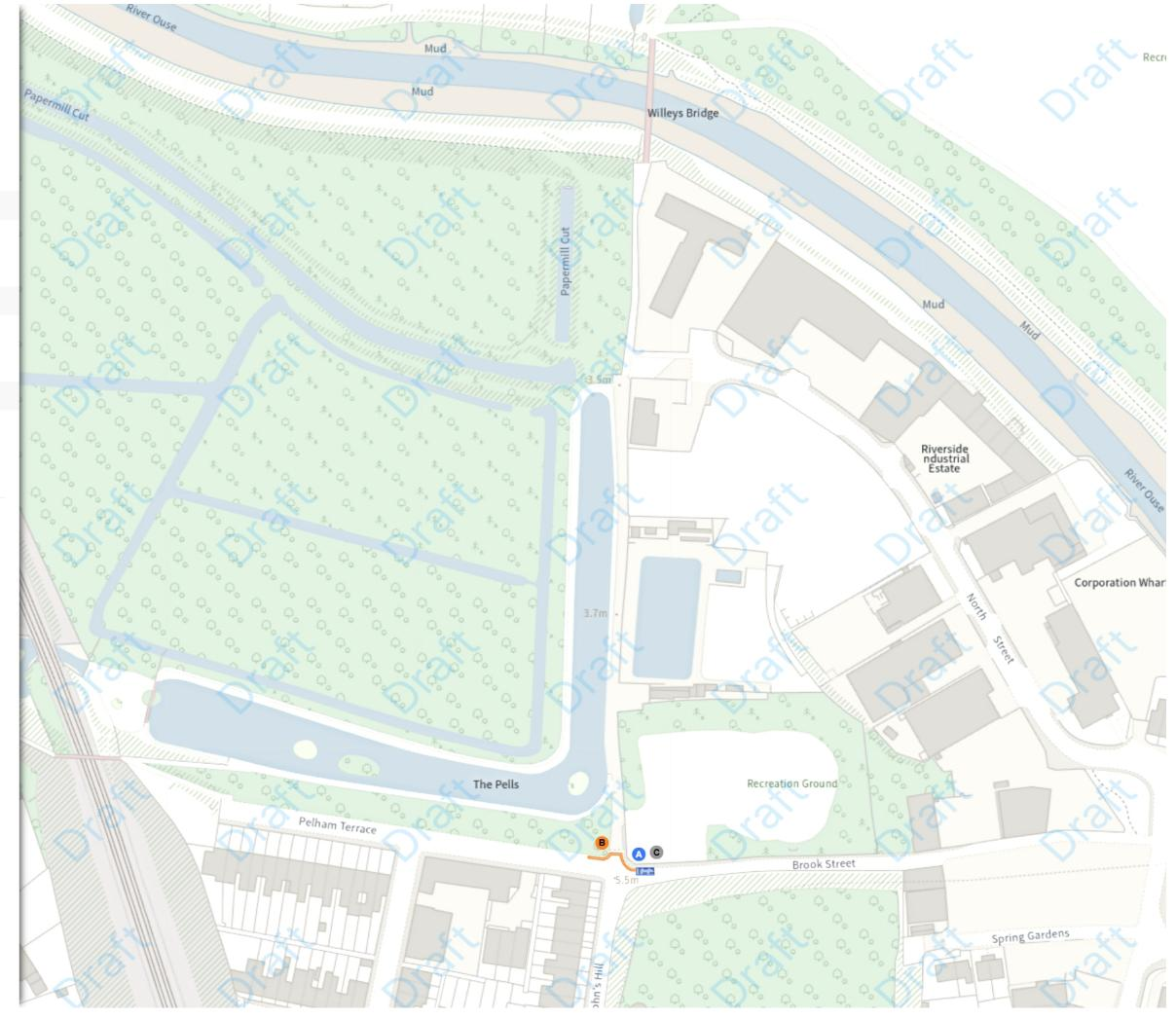
#### C Permit holders parking place (B)

Mon-Sat 09:00-17:00



#### NW 541223.383, 110817.618 SE 541673.655, 110445.699

60m





</u> Map 11 of 20

#### ADDED

- Disabled persons' badge holders parking place
- \land At all times

Permit holders parking place (B)

G Mon-Sat 09:00-17:00

Permit holders parking place (HS)

D Mon-Sat 08:00-20:00

#### MODIFIED

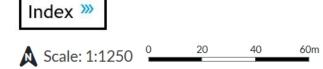
- Disabled persons' badge holders parking place

Permit holders parking place (HS)

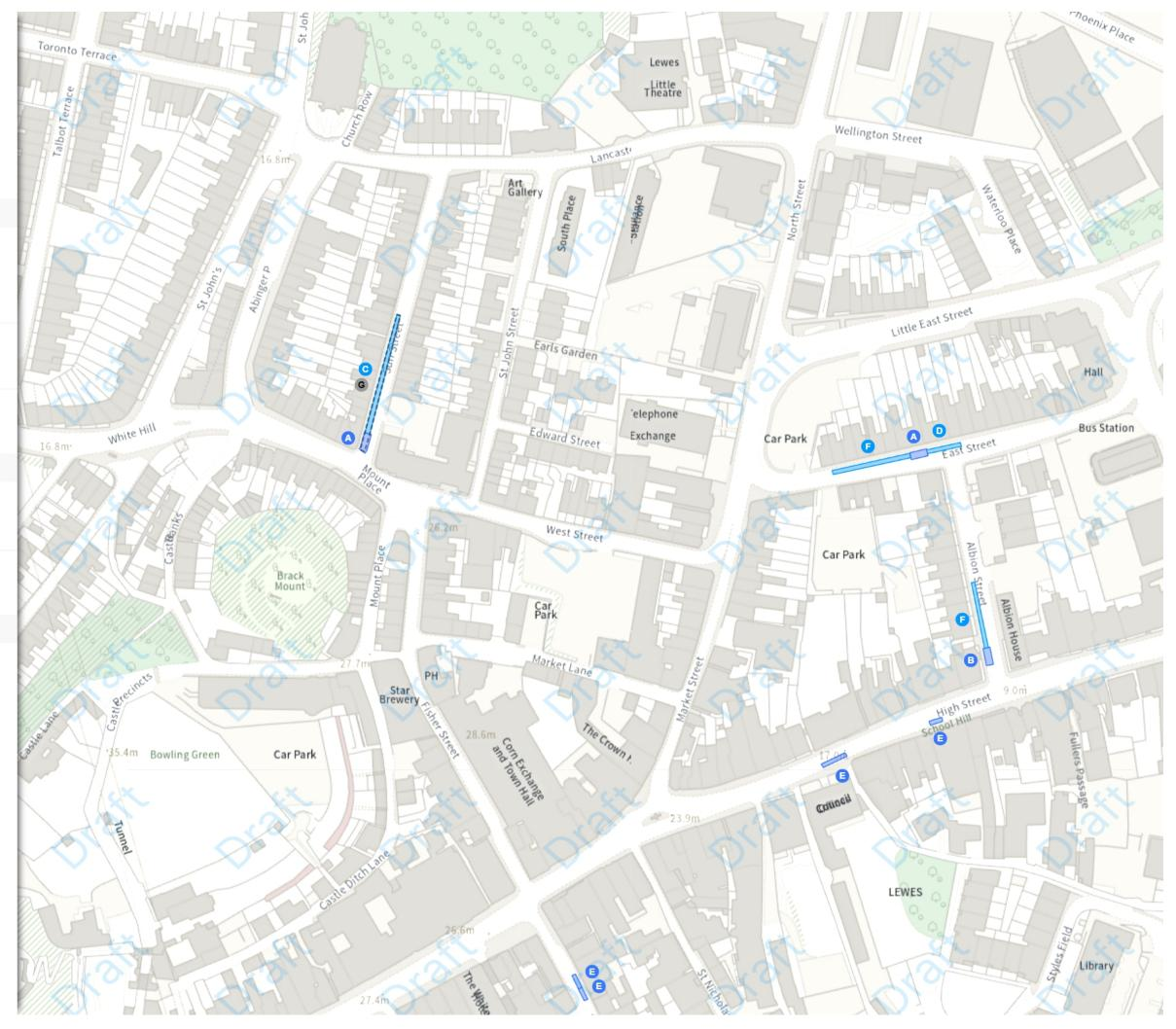
Mon-Sat 08:00-20:00

#### REMOVED

- Permit holders parking place (B)
- G Mon-Sat 09:00-17:00



#### **NW** 541344.463, 110440.88 **SE** 541794.776, 110068.943





🕒 Map 12 of 20

#### ADDED

- Disabled persons' badge holders parking place

#### MODIFIED

Disabled persons' badge holders parking place

#### REMOVED

#### Shared

C Paid-for parking place

Mon-Sat 09:00-17:00 💿 2h 🚫 1h

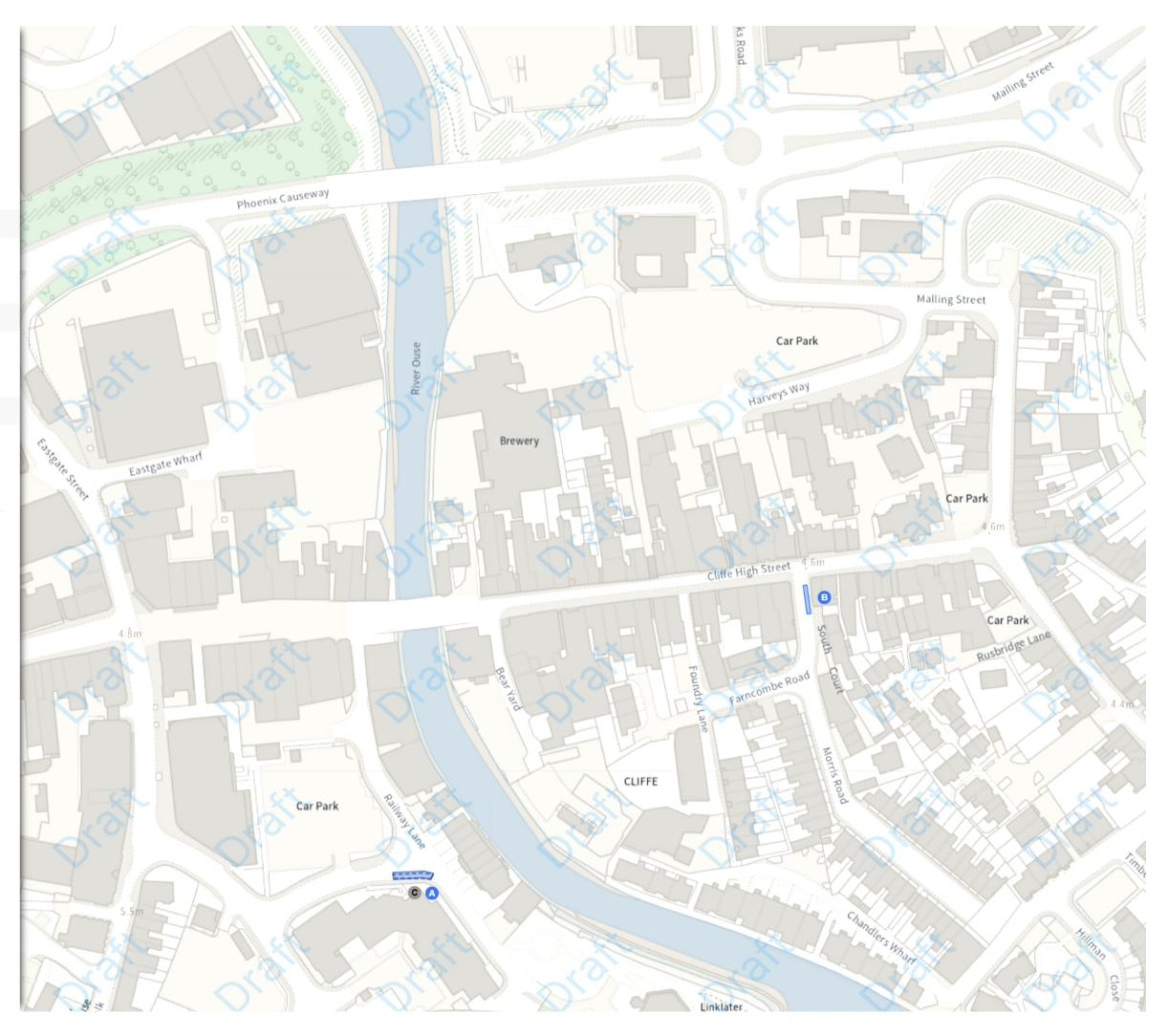
#### C Permit holders parking place (D)

Mon-Sat 09:00-17:00

Index »

▲ Scale: 1:1250 0 20 40 60m

#### NW 541780.719, 110452.761 SE 542231.063, 110080.861





🕒 Map 13 of 20

#### ADDED

Disabled persons' badge holders parking place

#### MODIFIED

Shared

B Paid-for parking place

Mon-Sat 08:00-18:00

#### Permit holders parking place (E)

Mon-Sat 08:00-18:00





A Scale: 1:1250 0 20 40 60m

#### NW 541028.14, 110052.234 SE 541478.46, 109680.241



🕒 Map 14 of 20

#### ADDED

No waiting at any time

🔺 At all times

Permit holders parking place (E)

<sup>B</sup> Mon-Fri 08:00-18:00

#### REMOVED

Permit holders parking place (E)

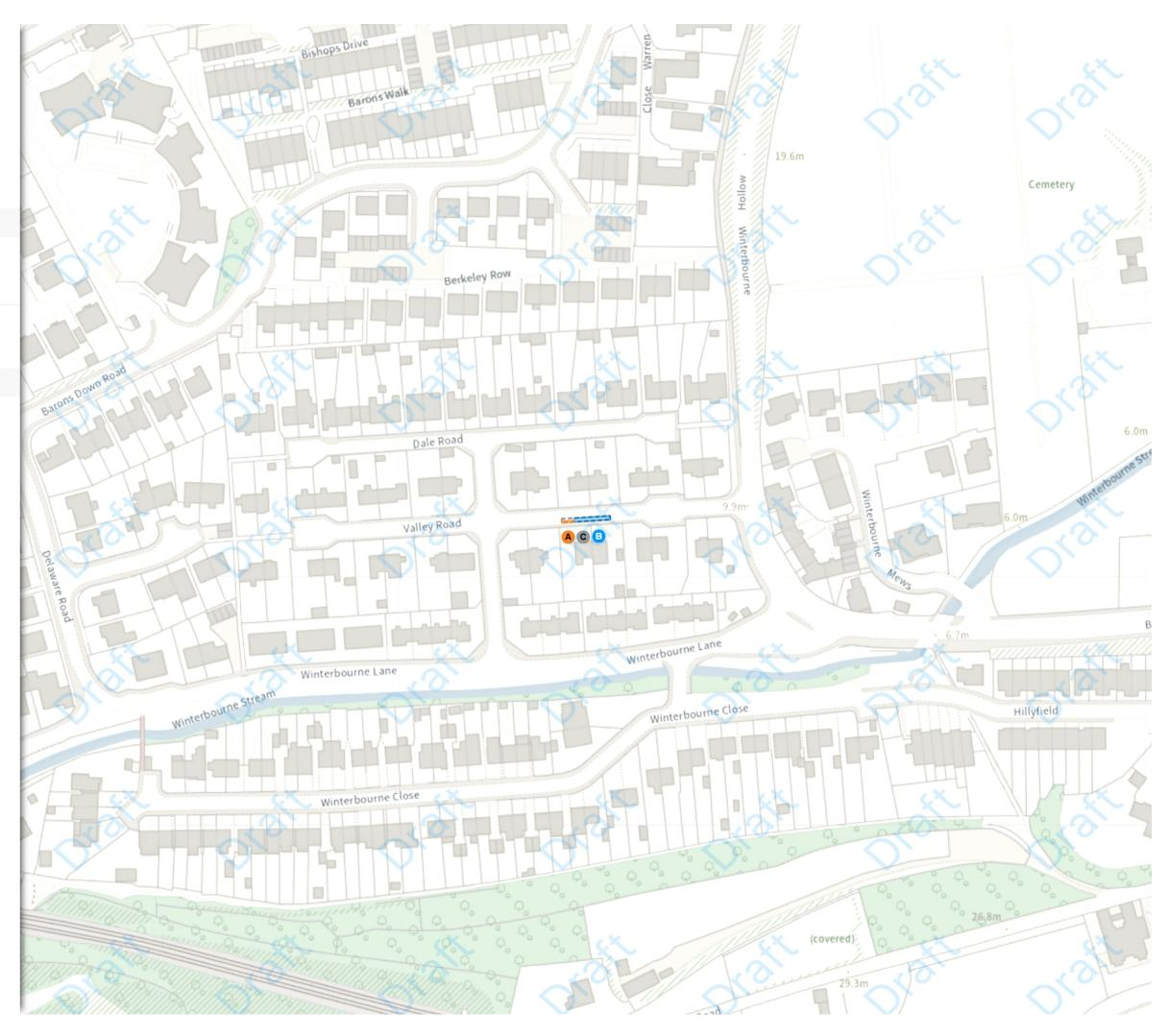
C Mon-Fri 08:00-18:00



NW 540288.31, 109854.047 SE 540738.591, 109481.978

© Crown copyright and database rights 2025 Ordnance Survey. You are not permitted to copy, sub-license, distribute or sell any of this data to third parties in any form. Licence number AC0000808855

60m





🕒 Map 15 of 20

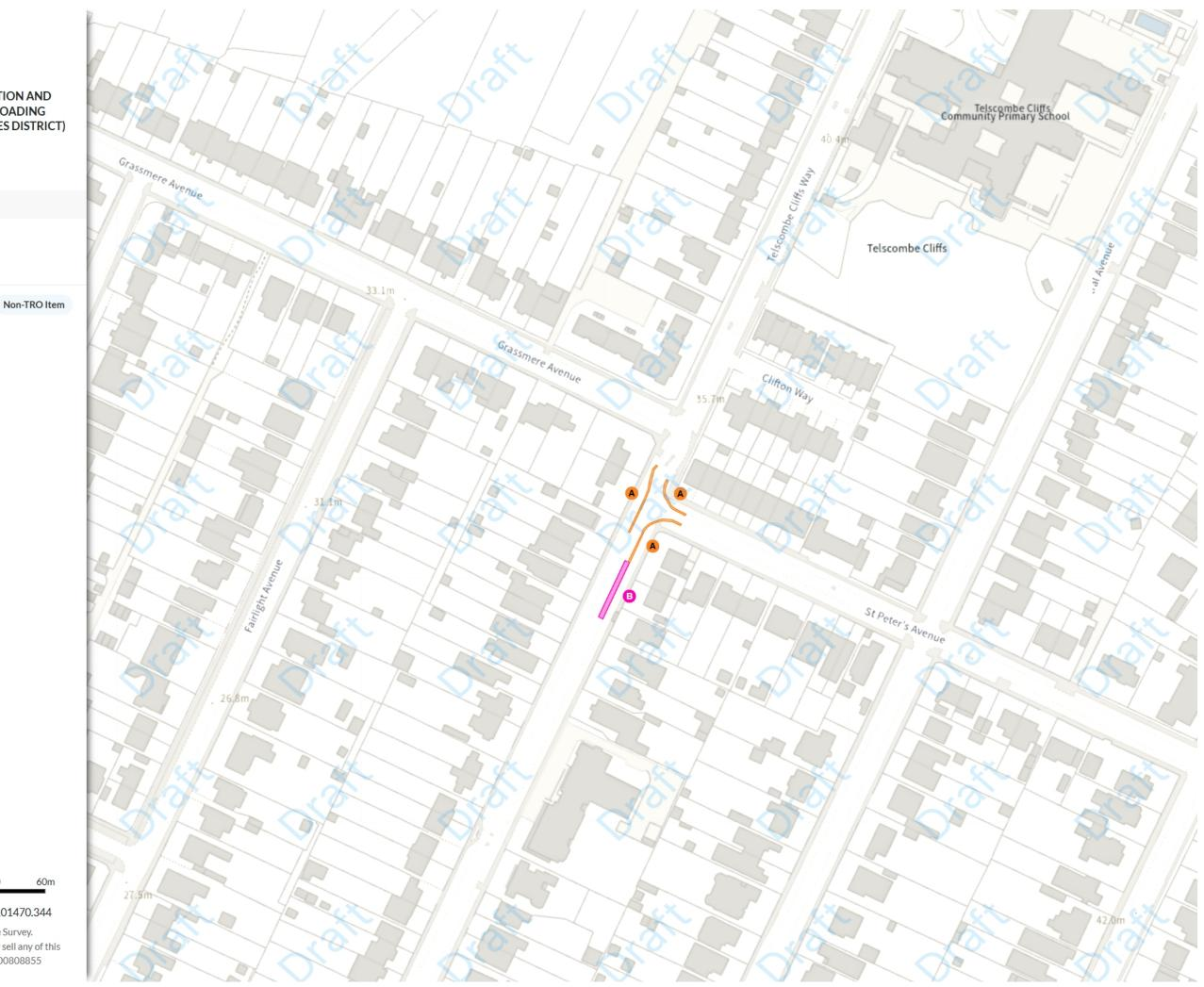
ADDED

No waiting at any time

At all times

Bus stop

B At all times





Scale: 1:1250 0 20 40

NW 539865.439, 101843.049 SE 540316.356, 101470.344



🕒 Map 16 of 20

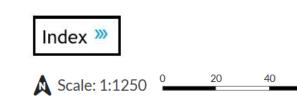
#### ADDED

#### No waiting at any time

At all times

#### MODIFIED

- No waiting at any time
- B At all times



#### NW 539591.911, 101455.8 SE 540042.84, 101083.043

© Crown copyright and database rights 2025 Ordnance Survey. You are not permitted to copy, sub-license, distribute or sell any of this data to third parties in any form. Licence number AC0000808855

60m





🕒 Map 17 of 20

ADDED

No waiting at any time

At all times





**NW** 540465.737, 101479.271 **SE** 540916.729, 101106.589

60m



🕒 Map 18 of 20

#### ADDED

Disabled persons' badge holders parking place

\land At all times

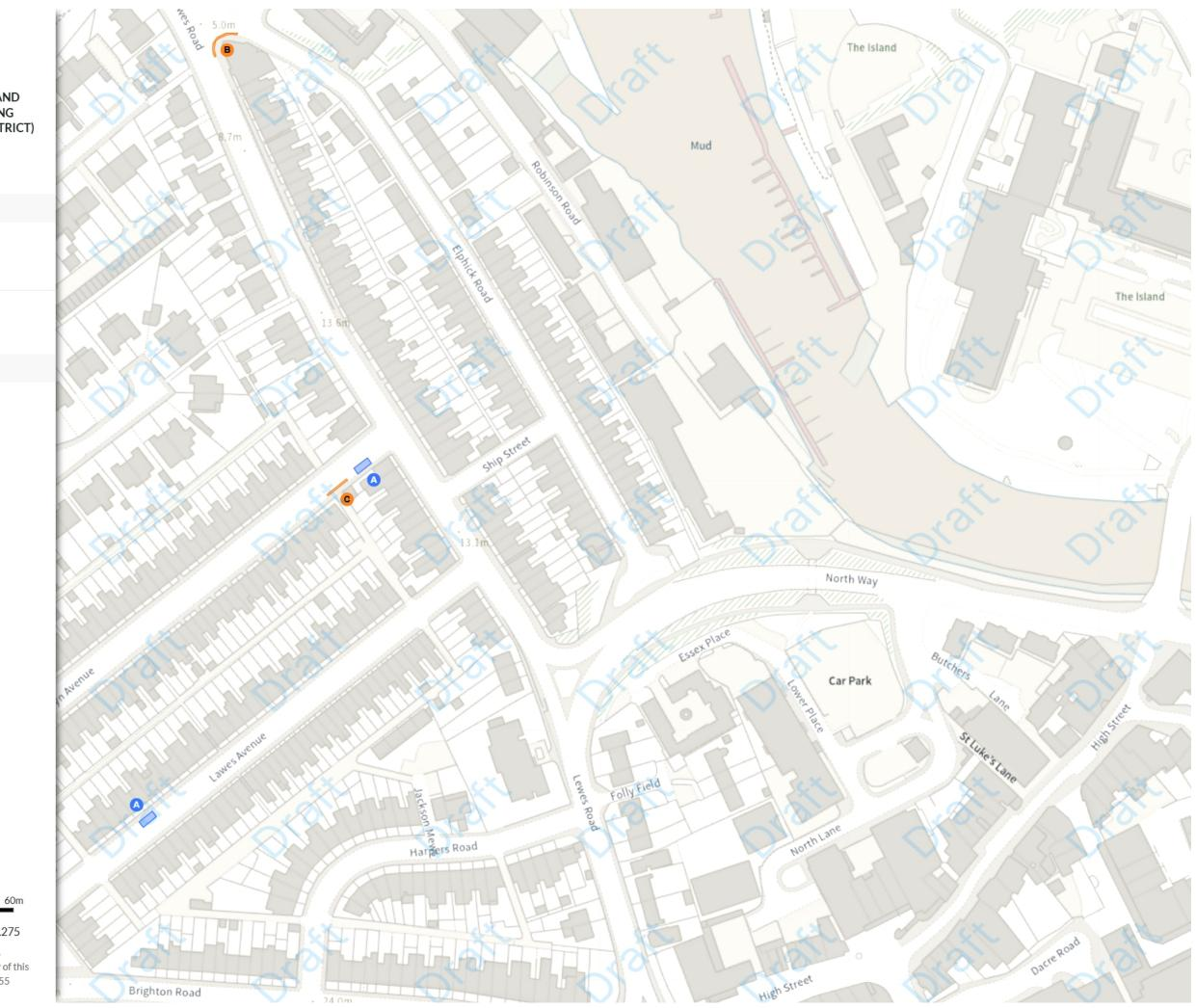
No waiting at any time

B At all times

MODIFIED

No waiting at any time

C At all times





A Scale: 1:1250 0 20 40

#### NW 544124.124, 101723.635 SE 544575.371, 101351.275



Factory EASTSUSSEX COUNTY COUNCIL (PROHIBITION AND **RESTRICTION OF WAITING NO STOPPINGLOADING** UNLOADING AND PARKING PLACES) (LEWES DISTRICT) ORDER 2025 AMENDMENT NO 1 🕒 Map 19 of 20 ADDED Free parking place A Mon-Sat 08:00-18:00 ⊙2h 🛇 1h No waiting at any time B At all times Prohibition of stopping on school entrance markings Depot C Jan-Jul Sep-Dec 07:30-09:30 16:00-18:00 MODIFIED Free parking place D Mon-Sat 08:00-18:00 REMOVED No waiting at any time Mud E At all times Mud North Way Railway Approa Index » A Scale: 1:1250 20 40 60m NW 544560.926, 101735.73 SE 545012.206, 101363.408 © Crown copyright and database rights 2025 Ordnance Survey. You are not permitted to copy, sub-license, distribute or sell any of this data to third parties in any form. Licence number AC0000808855



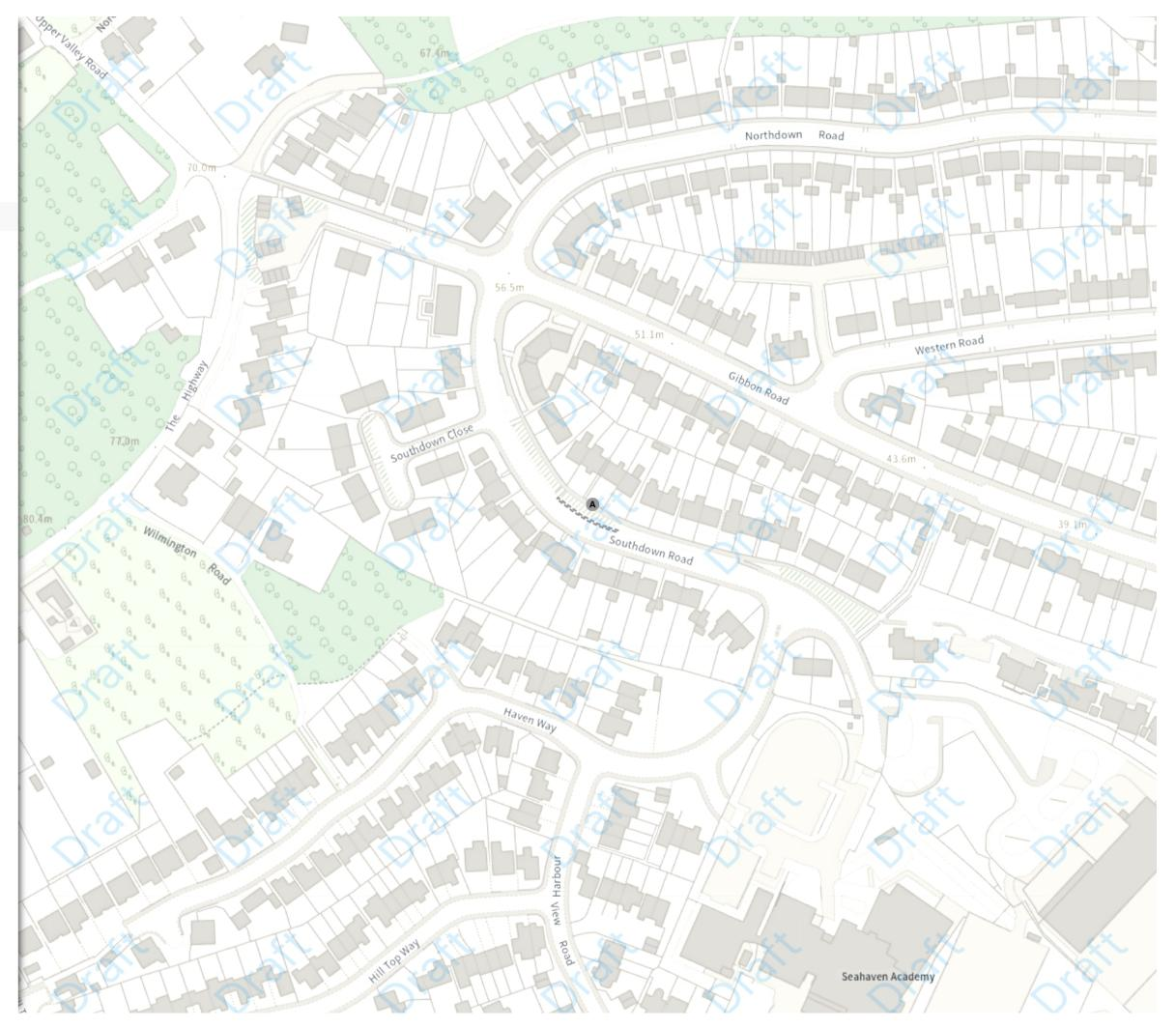


🕒 Map 20 of 20

REMOVED

No waiting

A Mon-Fri 07:30-08:30 14:00-15:00





NW 543571.224, 100899.401 SE 544022.499, 100526.934

40

60m