


Lewes Parking Review 2023-2024

Formal Consultation

Drawings

Formal consultation drawings			
	Road Name	Drawing No).
1	Allington Road, Newick	LW23 01F	
2	Bishops Lane, Ringmer	LW23 02F	
3	Broad Street, Seaford	LW23 03F	
4	Brooks Road, Lewes	LW23 04F	
5	Castle Precincts, Lewes	LW23 05F	
6	Cleve Terrace, Lewes	LW23 06F	
7	Court Road, Lewes	LW23 07F	LW23 08F
8	Cripps Avenue, Peacehaven	LW23 09F	
9	De la Warr Green, Lewes	LW23 10F	
10	De Montfort Road, Lewes	LW23 11F	
11	De Warrenne Road, Lewes	LW23 12F	
12	Downs View, North Chailey	LW23 13F	
13	East Street and Albion Street, Lewes	LW23 14F	
14	Fort Road, Newhaven	LW23 15F	LW23 16F
15	Foundry Lane, Lewes	LW23 17F	
16	Glynn Road, Peacehaven	LW23 18F	
17	Gundreda Road Ferrers Road, Lewes	LW23 19F	
18	Kiln Road, Ringmer	LW23 20F	
19	Little East Street, Lewes	LW23 21F	
20	Esplanade, Seaford	LW23 22F	LW23 23F
21	Marine Parade, Seaford	LW23 24F	
22	Malling Street, Lewes	LW23 25F	
23	Marshall Lane, Newhaven	LW23 26F	
24	Meridian Way, Peacehaven	LW23 27F	
25	Pelham Road, Seaford	LW23 28F	
26	Priory Street, Lewes	LW23 29F	
27	Railway Lane, Lewes	LW23 30F	
28	St John Street, Lewes	LW23 31F	
29	Talbot Terrace, Lewes	LW23 32F	
30	Wellgreen Lane, Kingston	LW23 33F	






Key To Restriction Types Lewes Parking Review

Page 1 of 2

© Crown copyright. All rights reserved East Sussex County Council License No. 100019601 2023



Responsibility for car park services is shared with Lewes District Council.

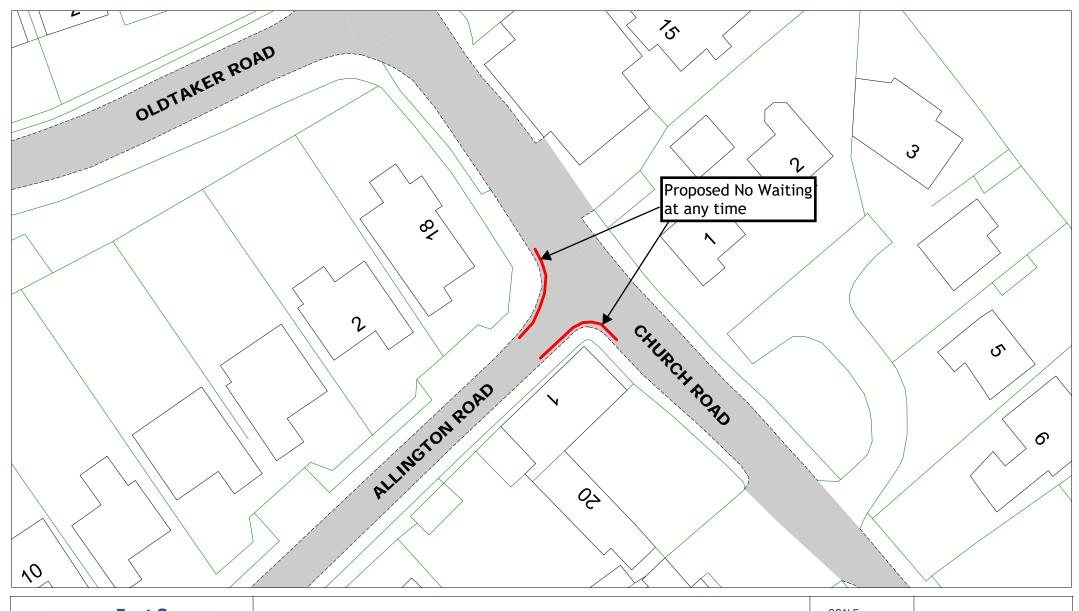
For more information about car parks in Lewes District, including opening times and pricing please visit lewes-eastbourne.gov.uk/article/1817/Car-parking



Key To Restriction Types
Lewes Parking Review

Page 2 of 2

© Crown copyright. All rights reserved East Sussex County Council License No. 100019601 2023

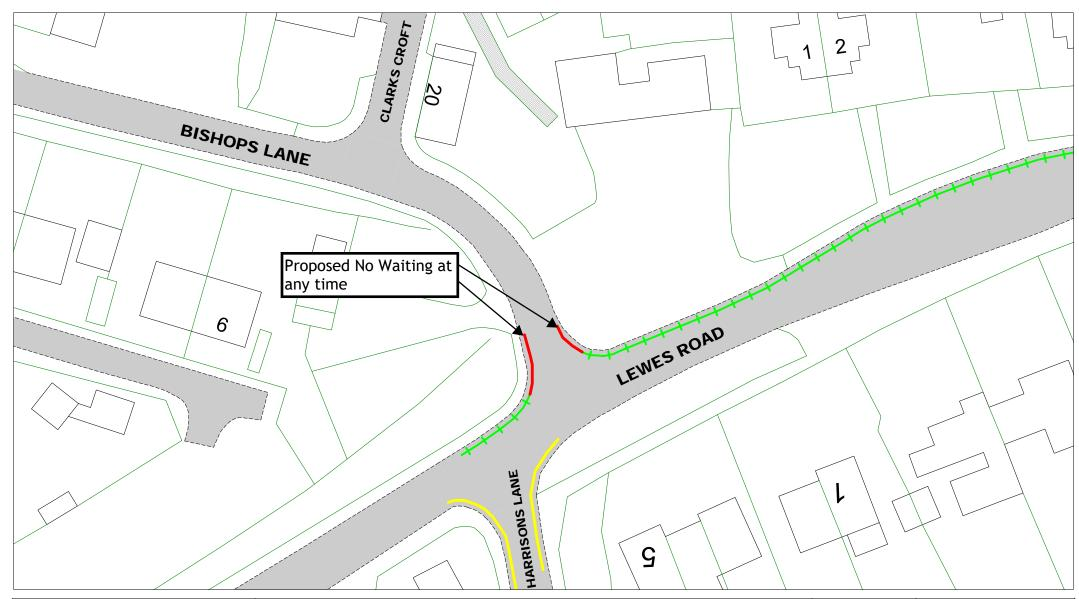


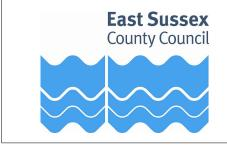




Allington Road, Newick

SCALE	1:500
DATE	01/11/2023
DRAWING No.	LW23 01F
DRAWN BY	
	© Crown copyright. All rights reserved East Sussex County Council Licence No. 100019601 2023

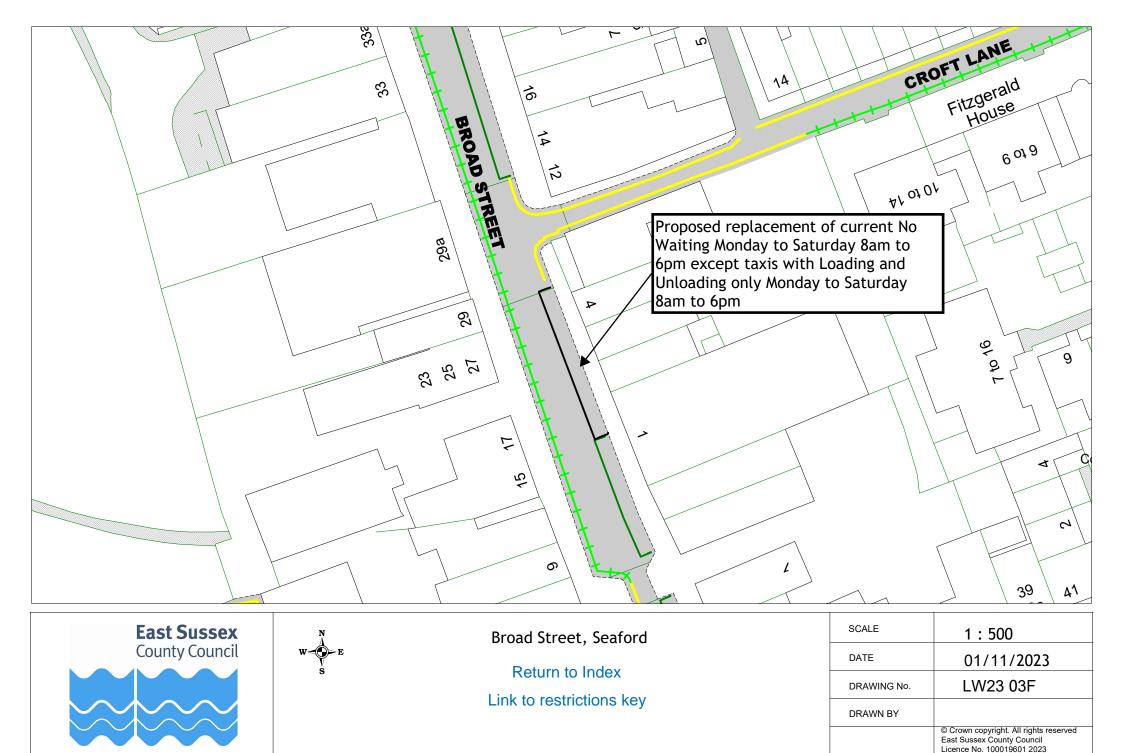


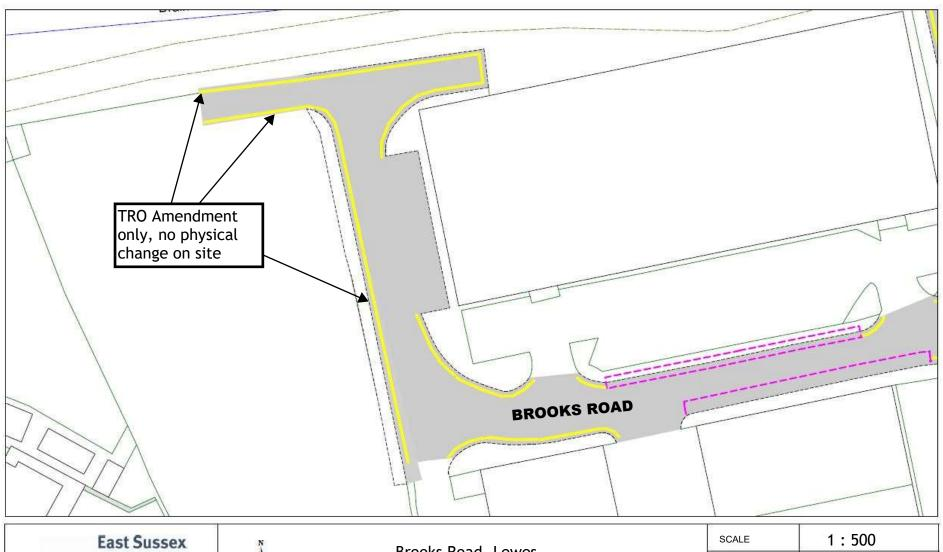




Bishops Lane, Ringmer

SCALE	1:500
DATE	01/11/2023
DRAWING No.	LW23 02F
DRAWN BY	
	© Crown copyright. All rights reserved East Sussex County Council Licence No. 100019601 2023



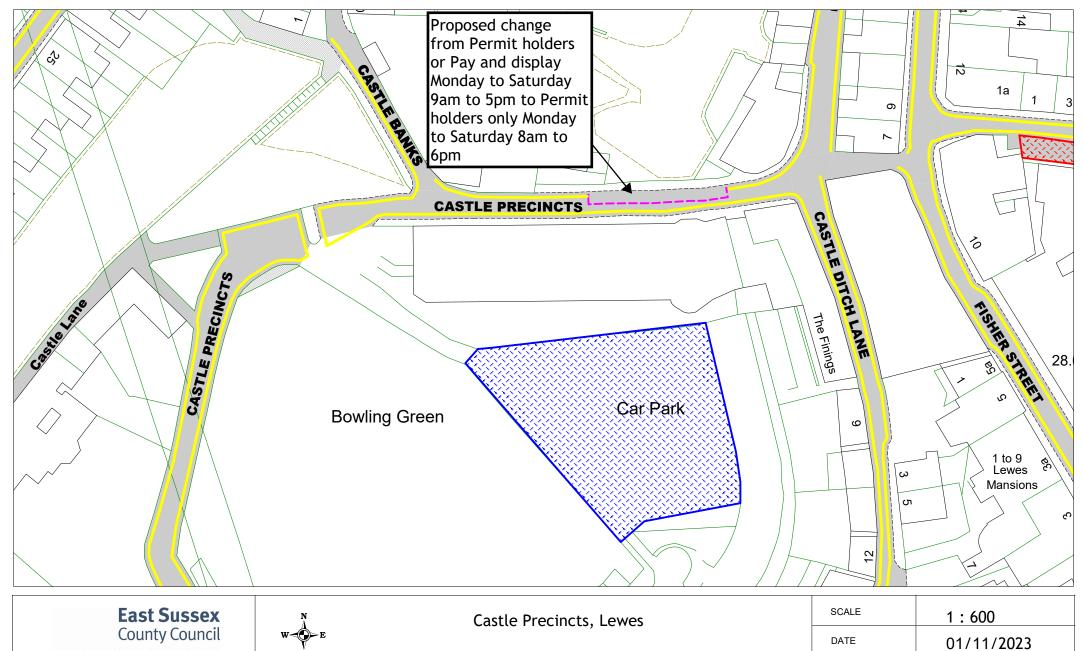






Brooks Road, Lewes

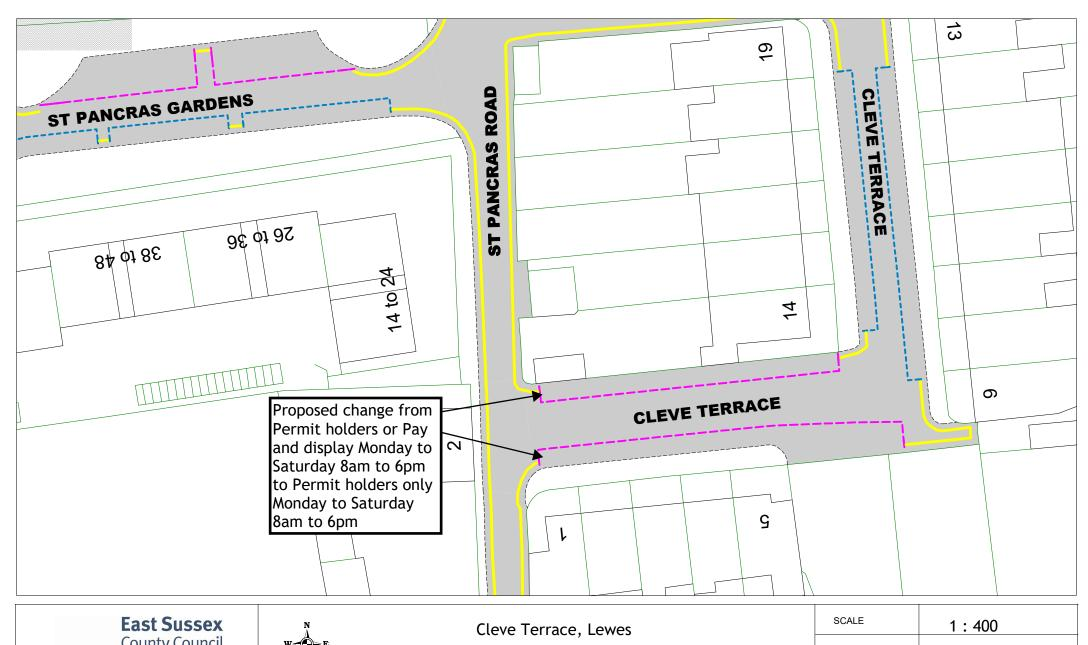
SCALE	1:500
DATE	01/11/2023
DRAWING No.	LW23 04F
DRAWN BY	
5.	© Crown copyright. All rights reserved East Sussex County Council







SCALE	1:600
DATE	01/11/2023
DRAWING No.	LW23 05F
DRAWN BY	
	© Crown copyright. All rights reserved East Sussex County Council Licence No. 100019601 2023

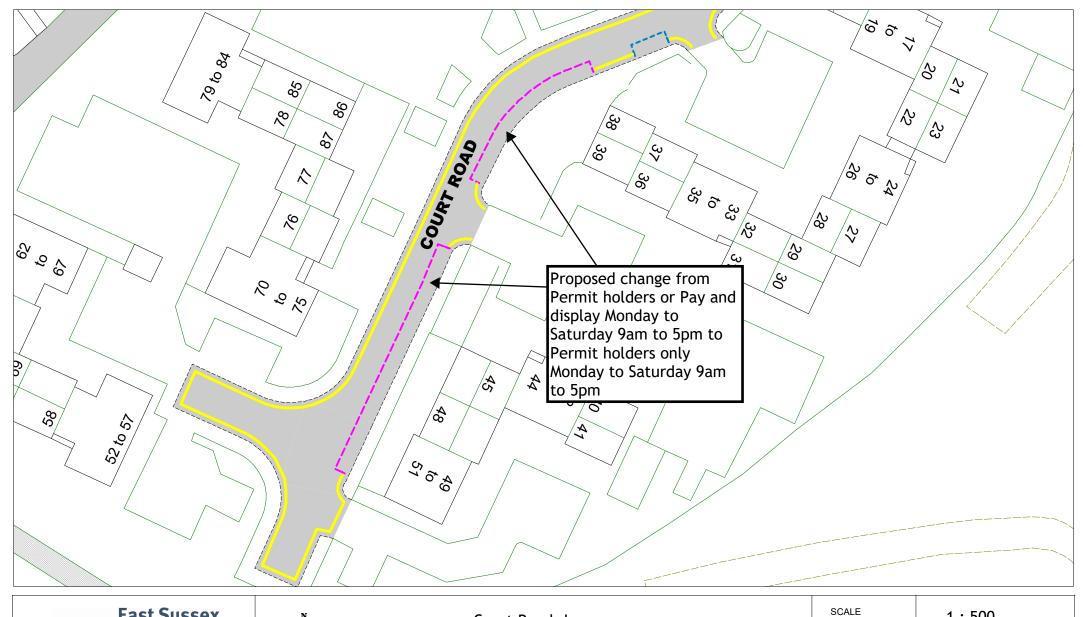






Return to Index

SCALE	1:400
DATE	01/11/2023
DRAWING No.	LW23 06F
DRAWN BY	
	© Crown copyright. All rights reserved East Sussex County Council Licence No. 100019601 2023

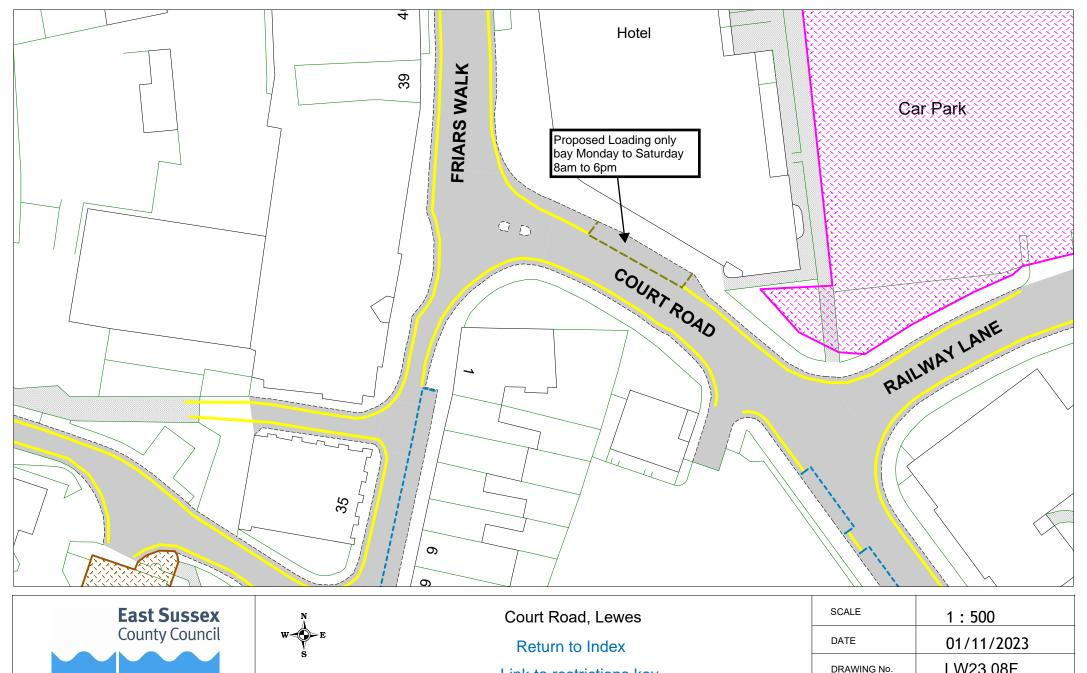






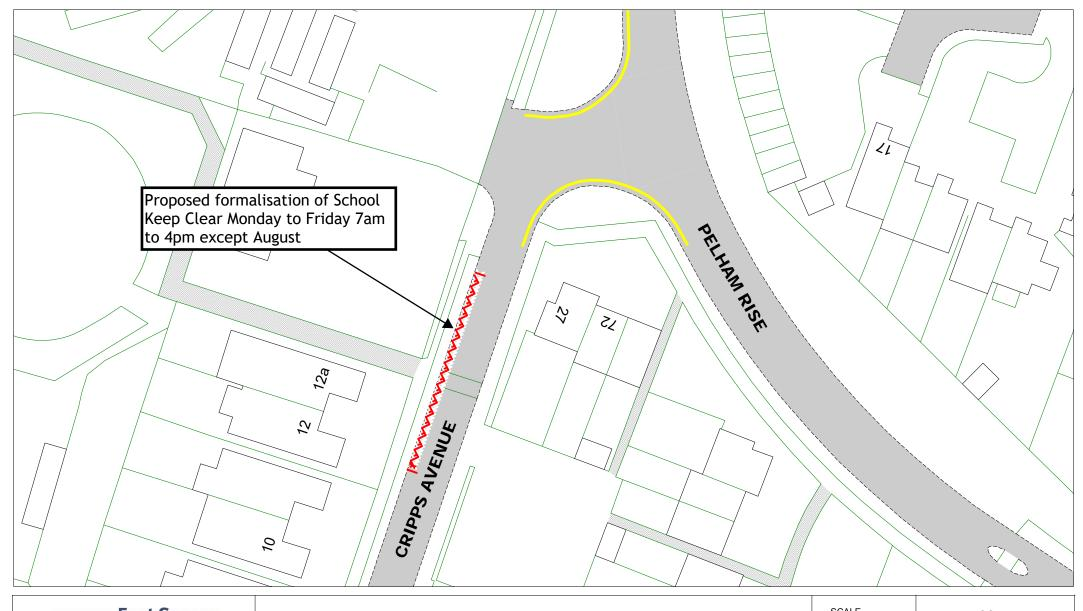
Court Road, Lewes

SCALE	1:500
DATE	01/11/2023
DRAWING No.	LW23 07F
DRAWN BY	
	© Crown copyright. All rights reserved East Sussex County Council Licence No. 100019601 2023





SCALE	1:500
DATE	01/11/2023
DRAWING No.	LW23 08F
DRAWN BY	
	© Crown copyright. All rights reserved East Sussex County Council Licence No. 100019601 2023

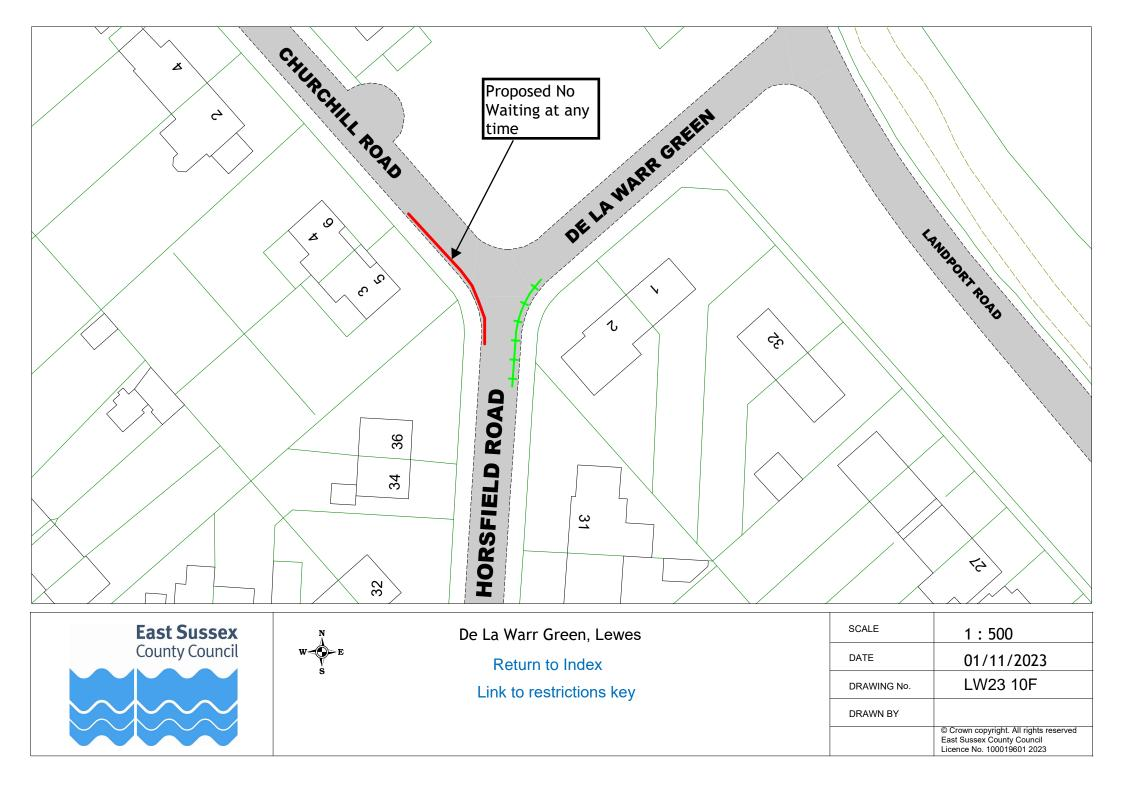


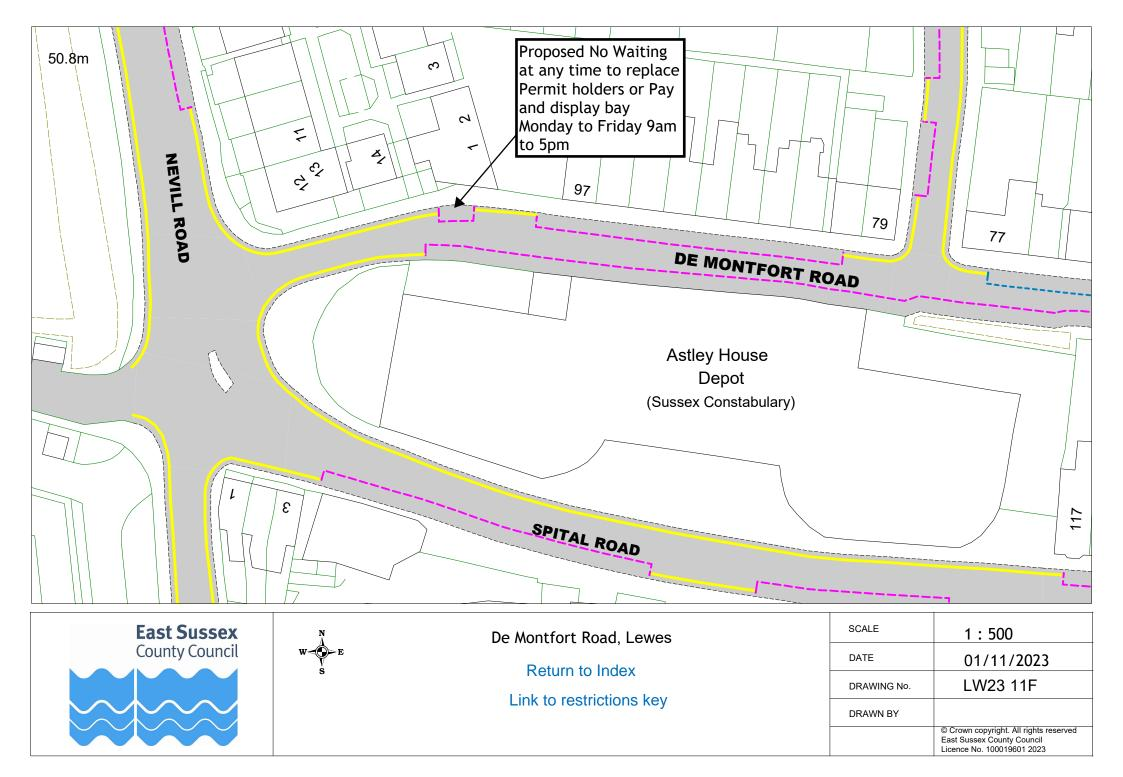


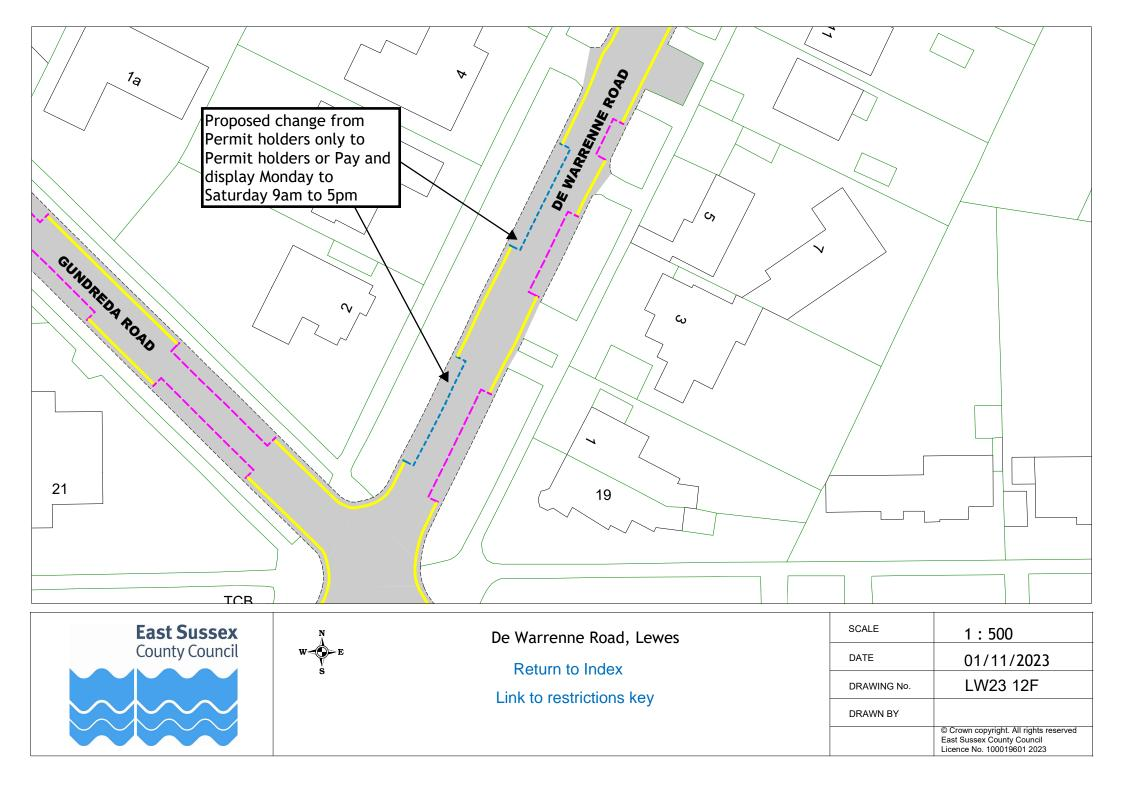


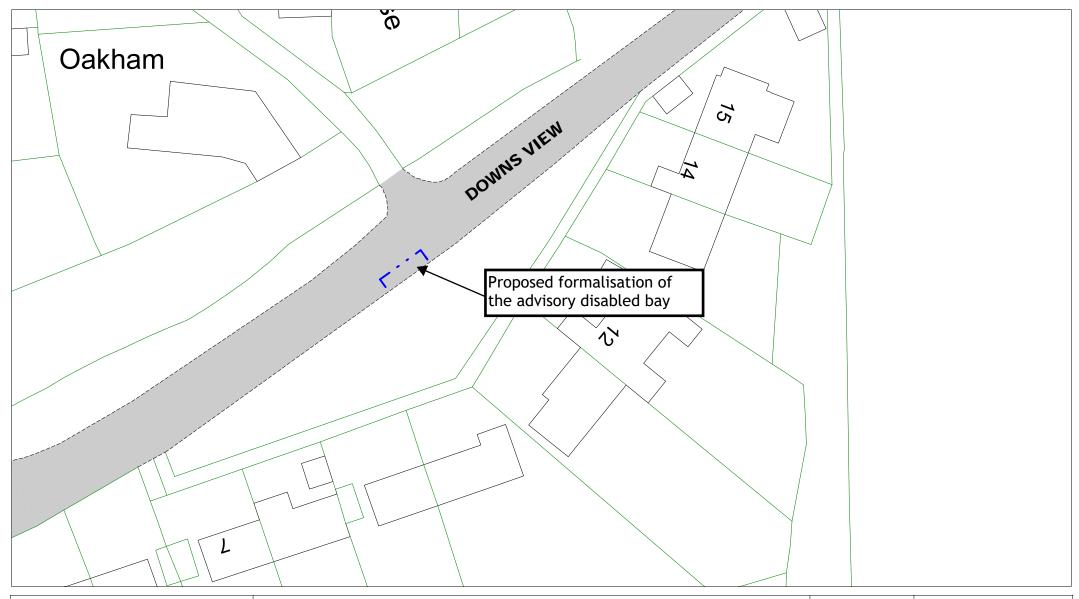
Cripps Avenue, Peacehaven

SCALE	1:500
DATE	01/11/2023
DRAWING No.	LW23 09F
DRAWN BY	
	© Crown copyright. All rights reserved East Sussex County Council Licence No. 100019601 2023







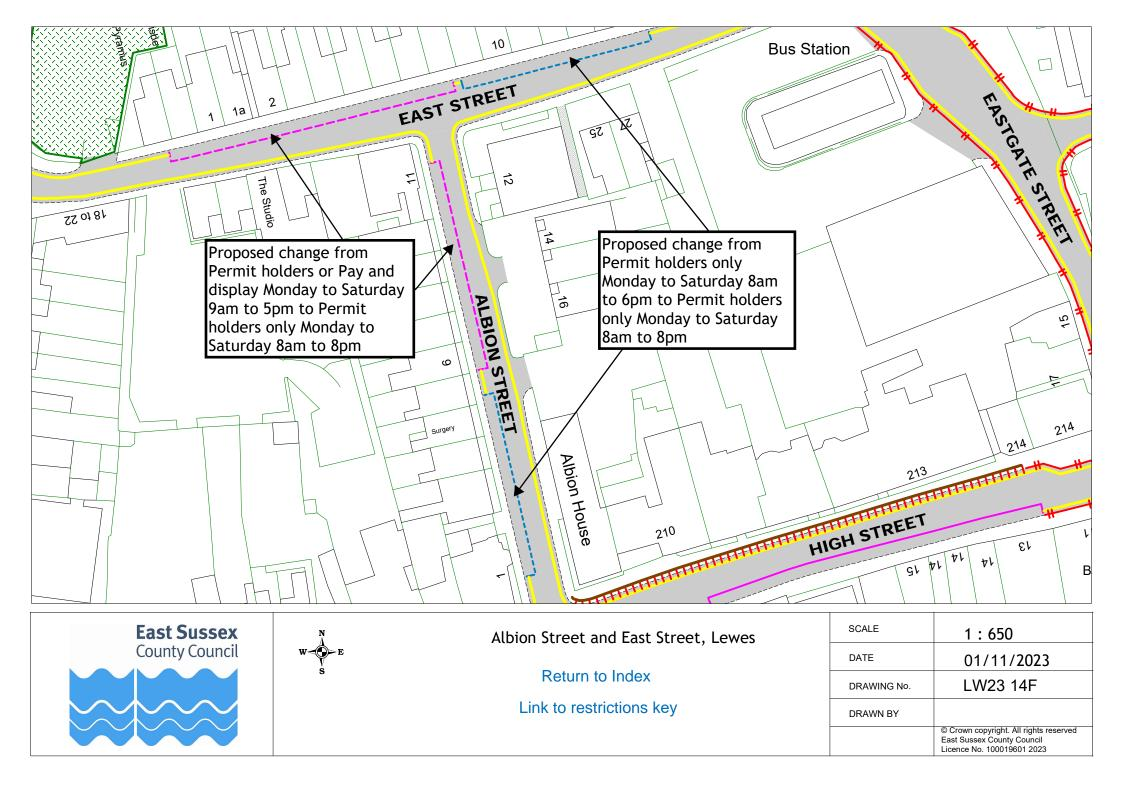


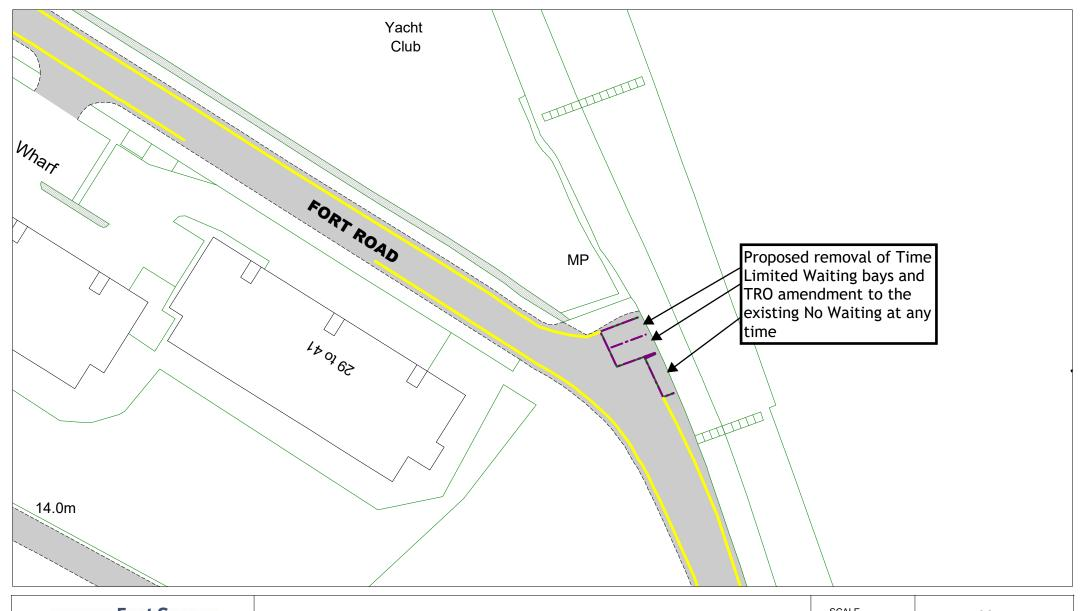




Downs View, North Chailey

SCALE	1:500
DATE	25/08/2023
DRAWING No.	LW23 13F
DRAWN BY	
	© Crown copyright. All rights reserved East Sussex County Council Licence No. 100019601 2023



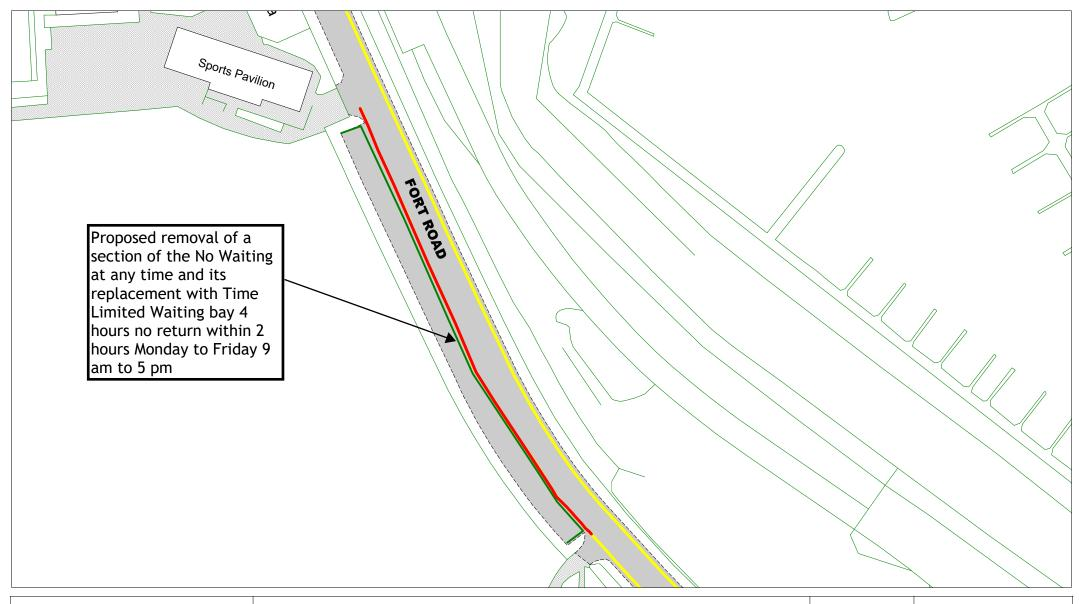






Fort Road, Newhaven

SCALE	1:500
DATE	01/11/2023
DRAWING No.	LW23 15F
DRAWN BY	
	© Crown copyright. All rights reserved East Sussex County Council Licence No. 100019601 2023

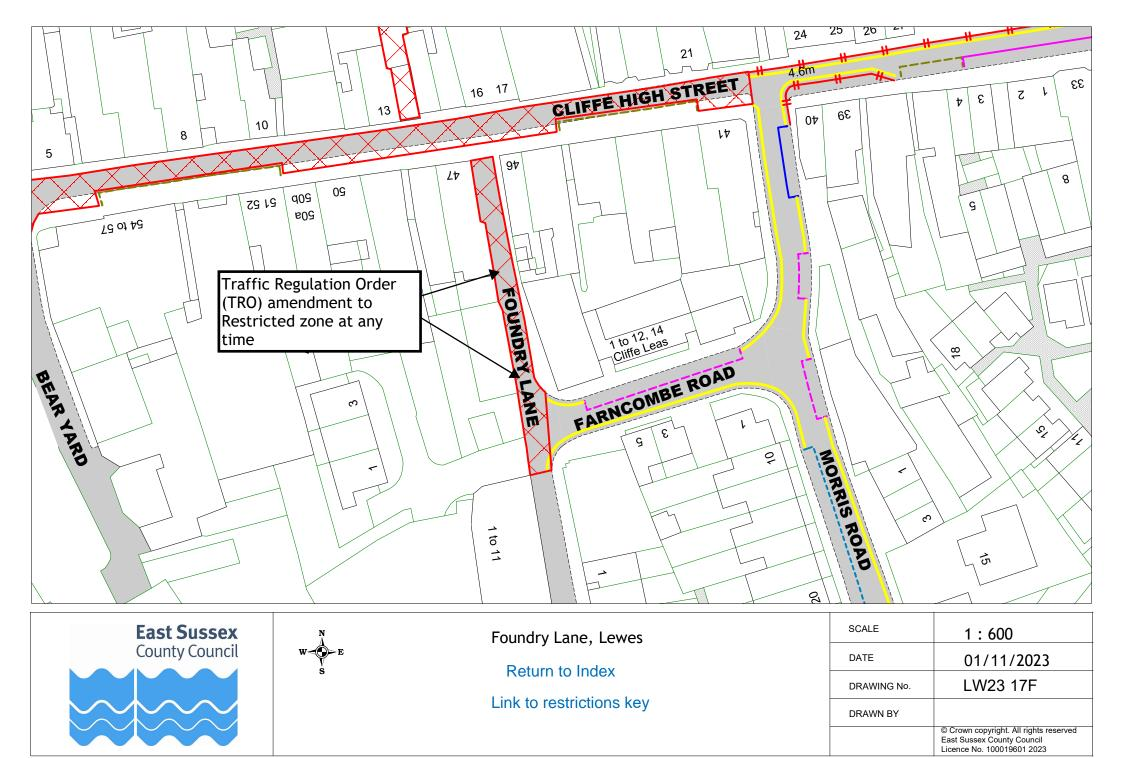


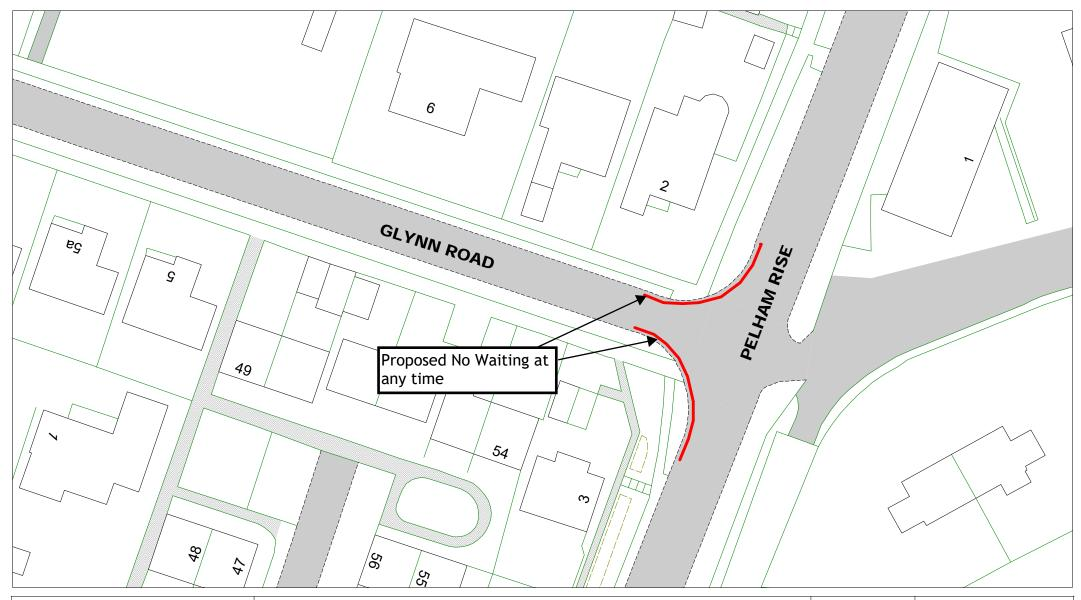




Fort Road, Newhaven

SCALE	1:650
DATE	01/11/2023
DRAWING No.	LW23 16F
DRAWN BY	
	© Crown copyright. All rights reserved East Sussex County Council Licence No. 100019601 2023



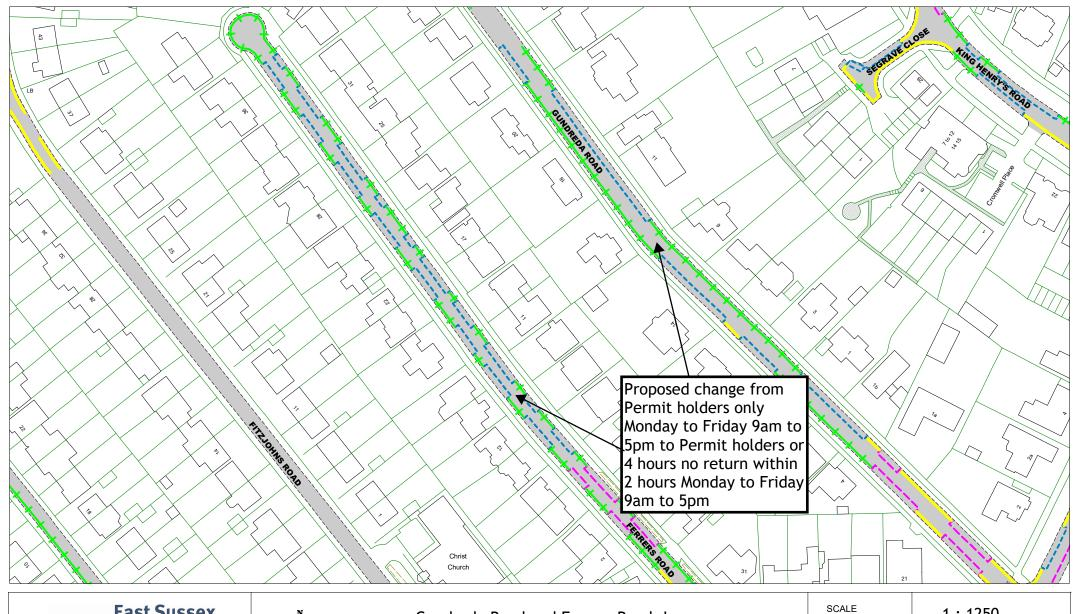






Glynn Road, Peacehaven

SCALE	1:500
DATE	01/11/2023
DRAWING No.	LW23 18F
DRAWN BY	
	© Crown copyright. All rights reserved East Sussex County Council Licence No. 100019601 2023

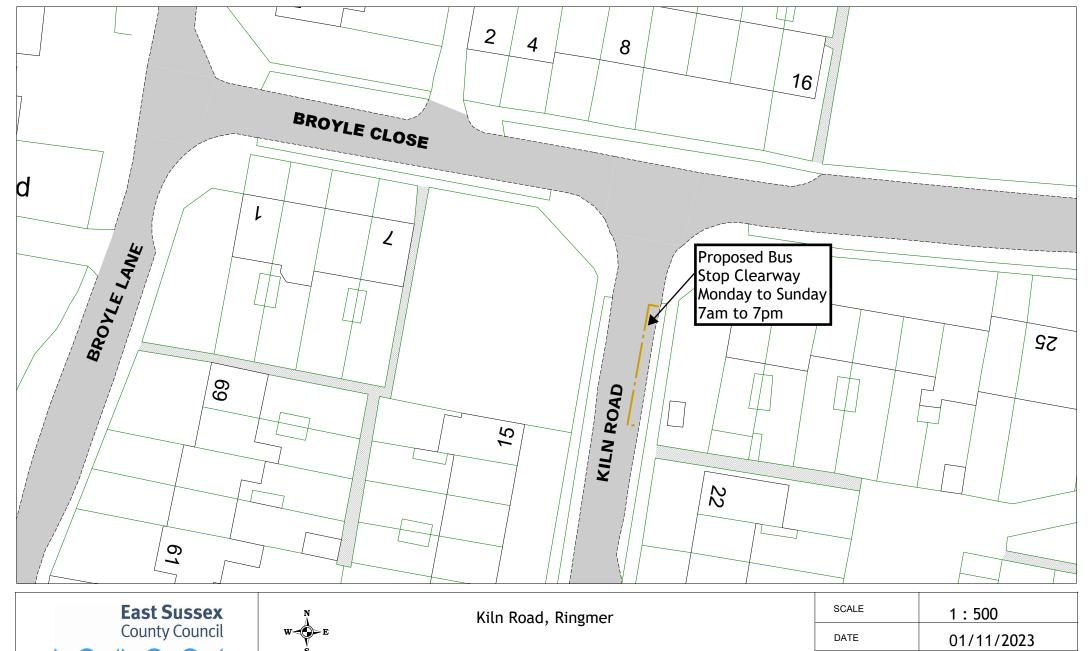






Gundreda Road and Ferrers Road, Lewes

SCALE	1:1250
DATE	01/11/2023
DRAWING No.	LW23 19F
DRAWN BY	
	© Crown copyright. All rights reserved East Sussex County Council Licence No. 100019601 2023



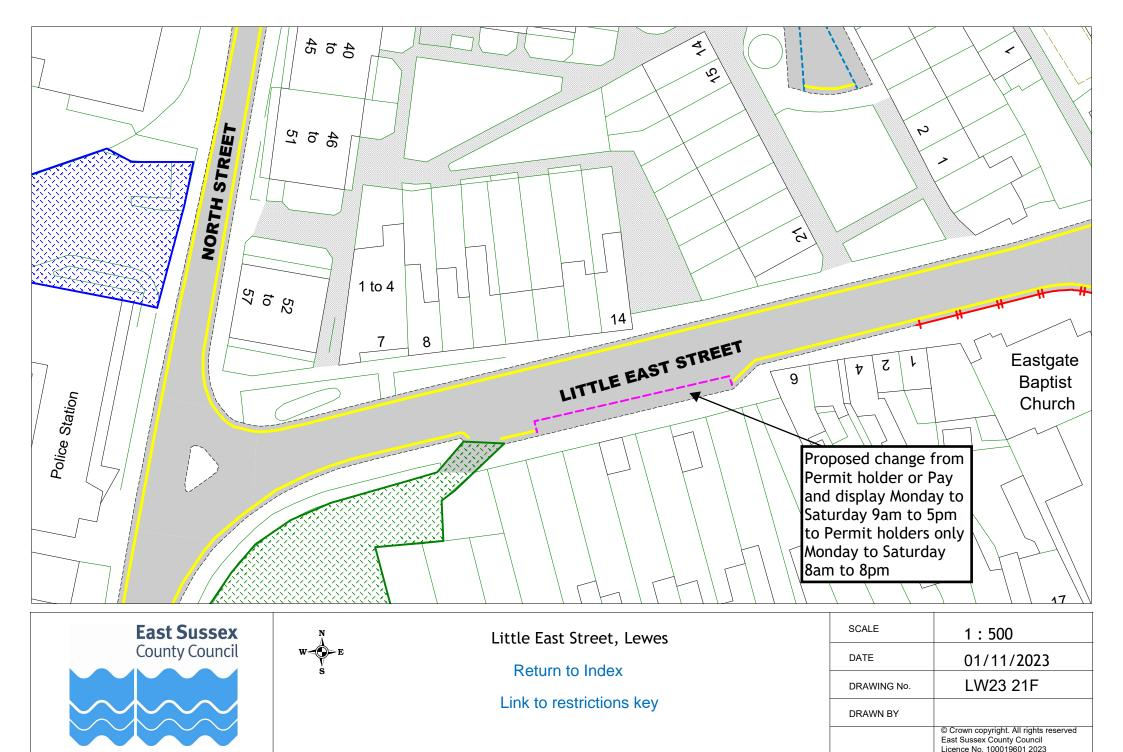


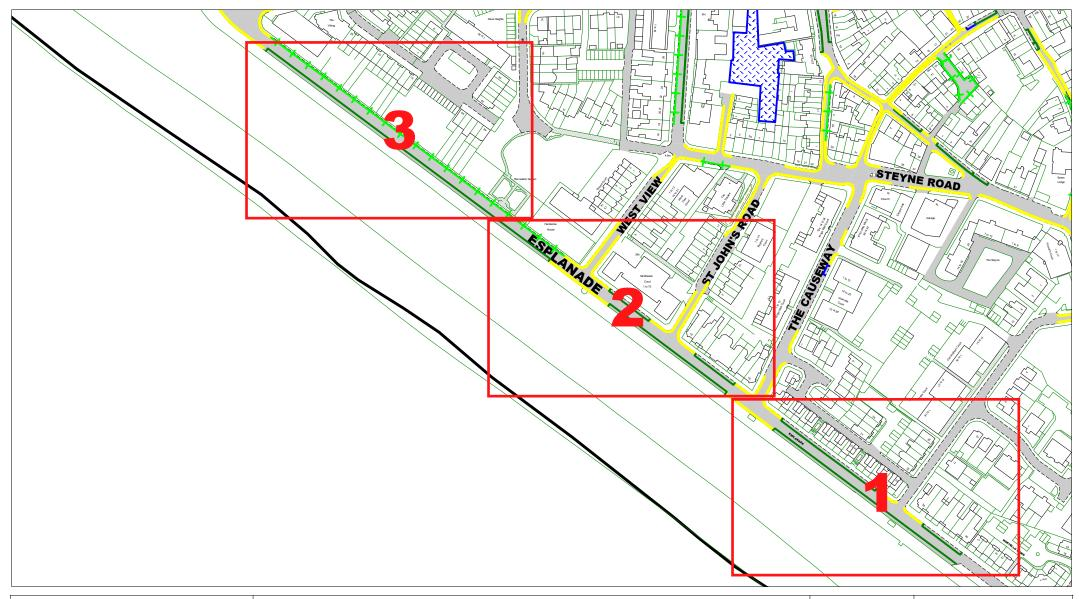


Return to index

Return restrictions key

SCALE	1:500
DATE	01/11/2023
DRAWING No.	LW23 20F
DRAWN BY	
	© Crown copyright. All rights reserved East Sussex County Council Licence No. 100019601 2023









Esplanade, Seaford sea side only

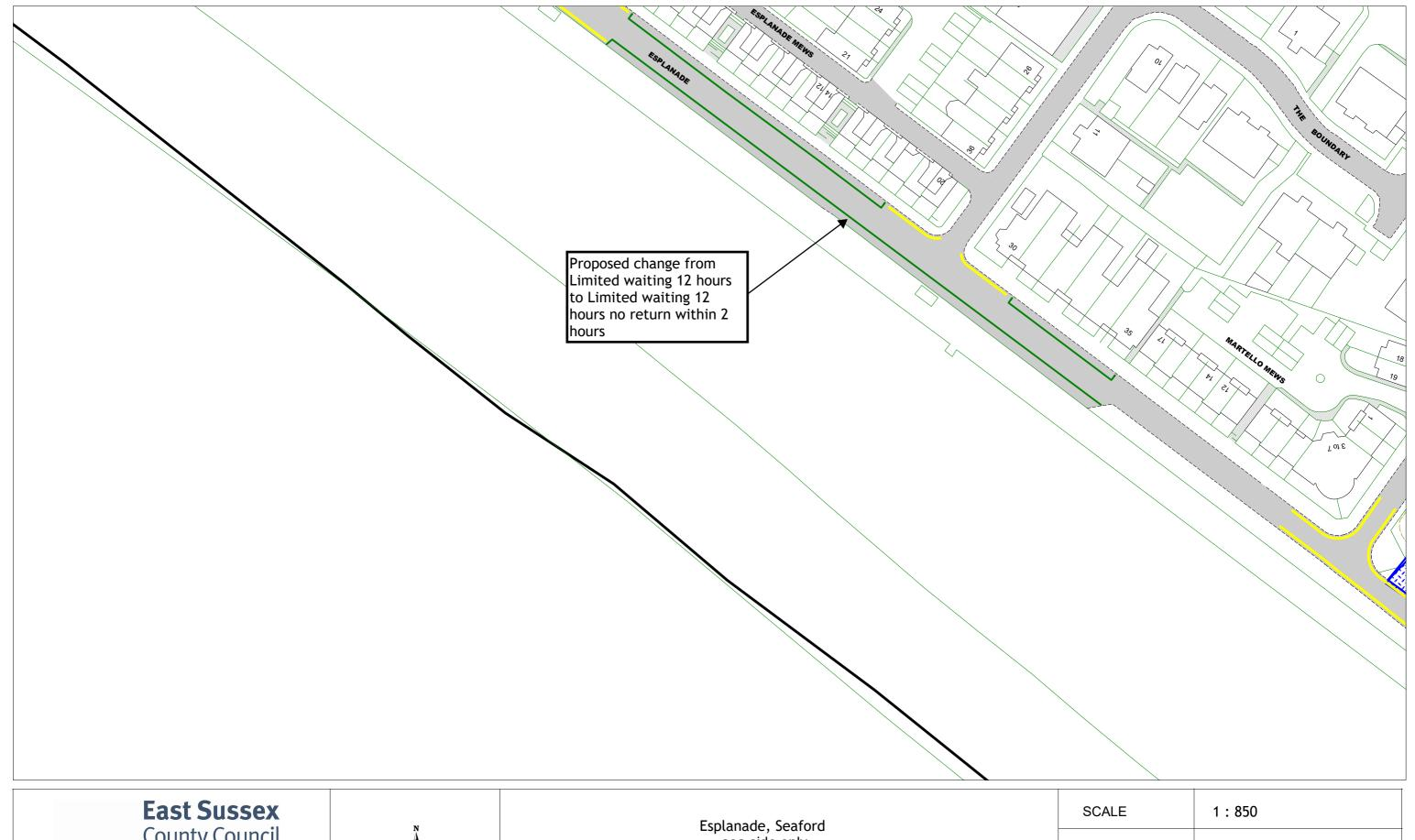
Overview plan in relation to LW23 22.1

LW23 22.2

LW23 22.3

Return to Index

SCALE	1:2500
DATE	01/11/2023
DRAWING No.	LW23 22F
DRAWN BY	
	© Crown copyright. All rights reserved East Sussex County Council Licence No. 100019601 2023



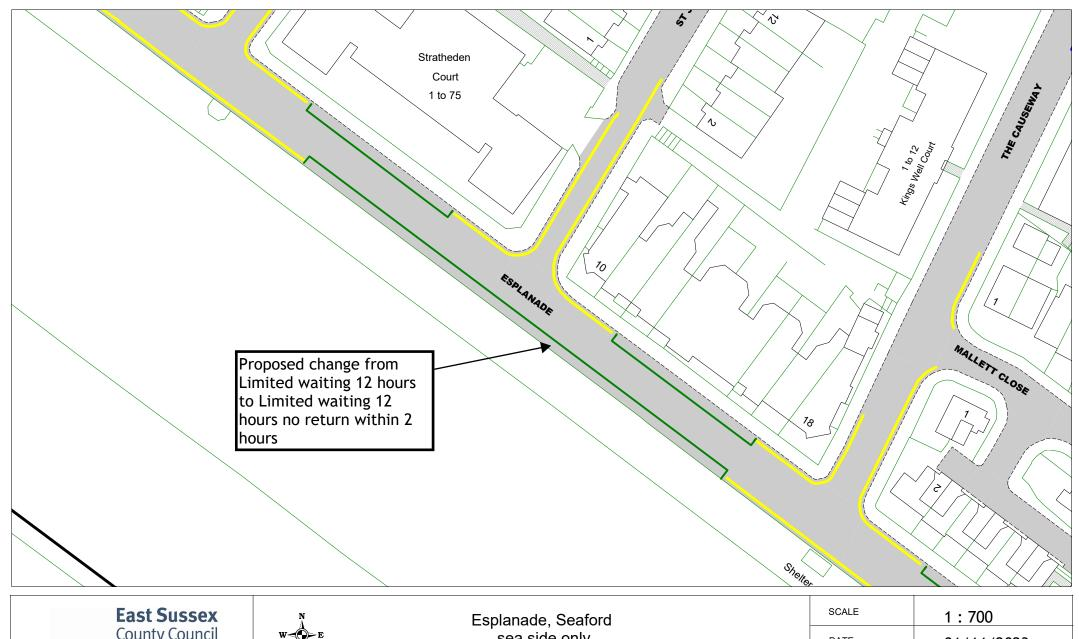




Esplanade, Seaford sea side only

Return to Overview

SCALE	1:850
DATE	01/11/2023
DRAWING No.	LW23 22.1F
DRAWN BY	
	© Crown copyright. All rights reserved East Sussex County Council Licence No. 100019601 2023



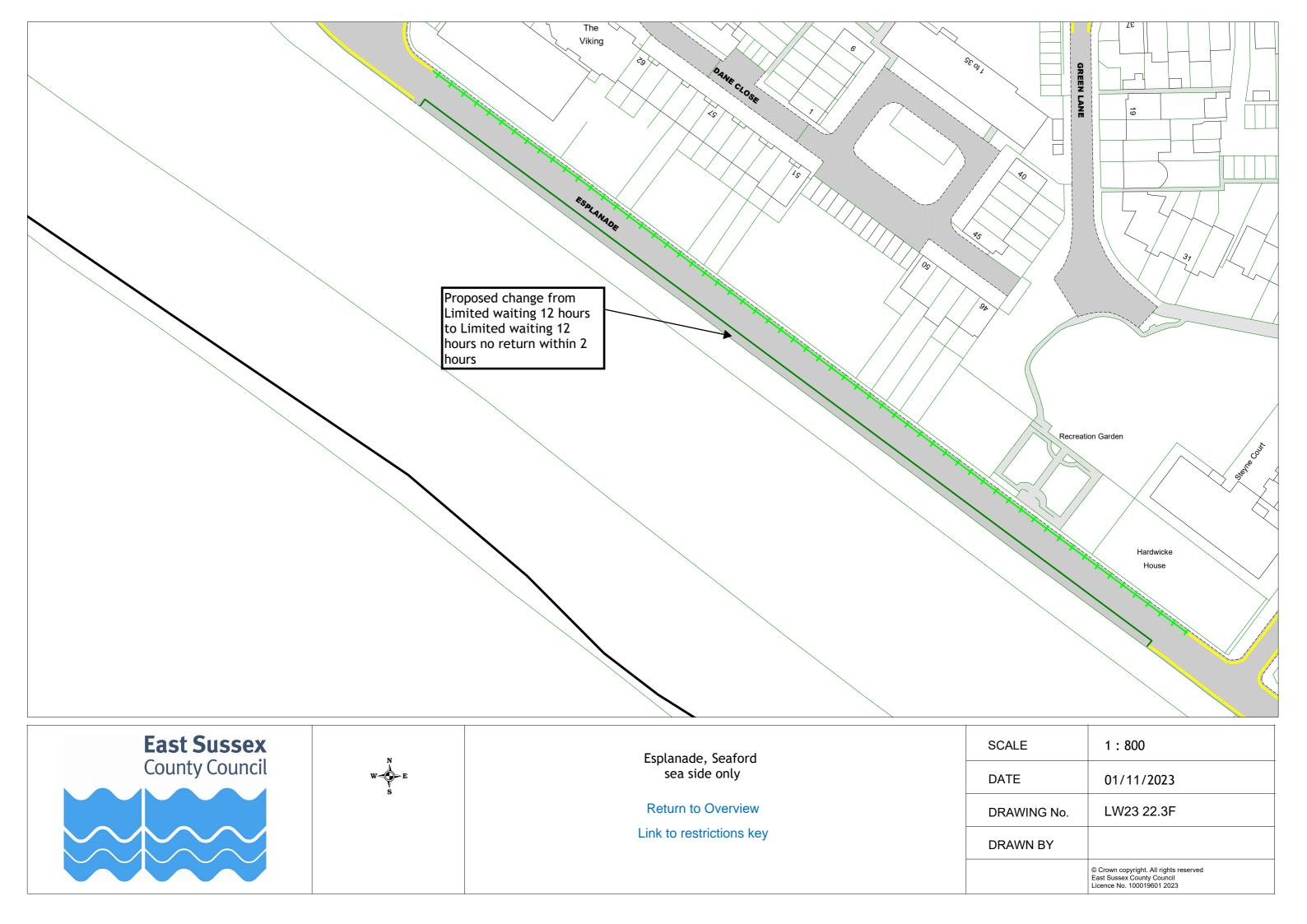


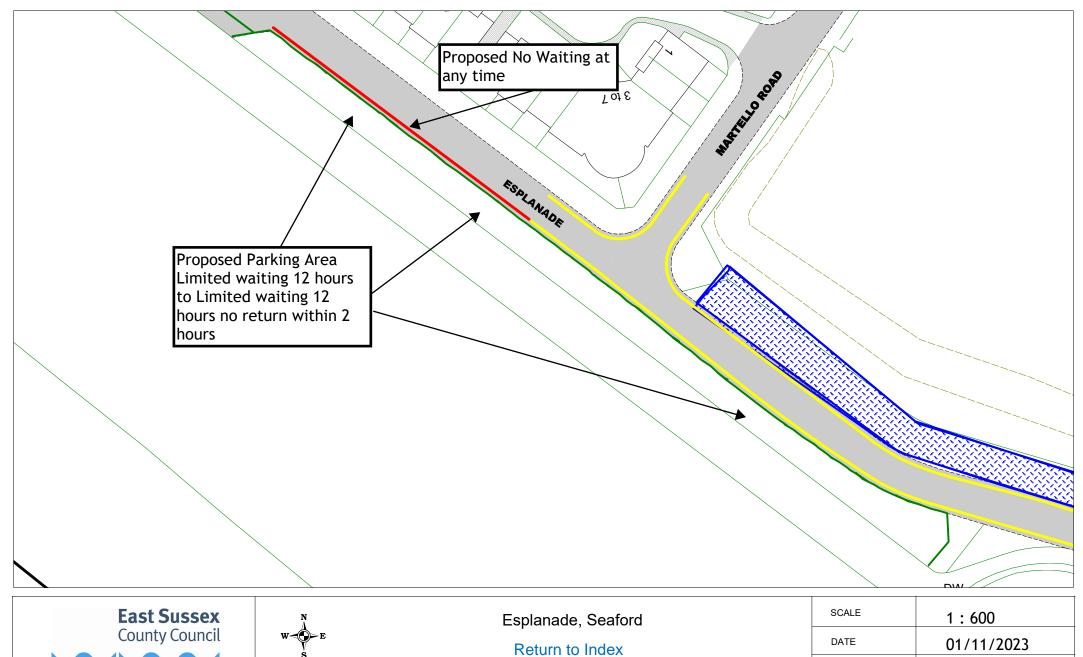


sea side only

Return to Overview Link to restrictions key

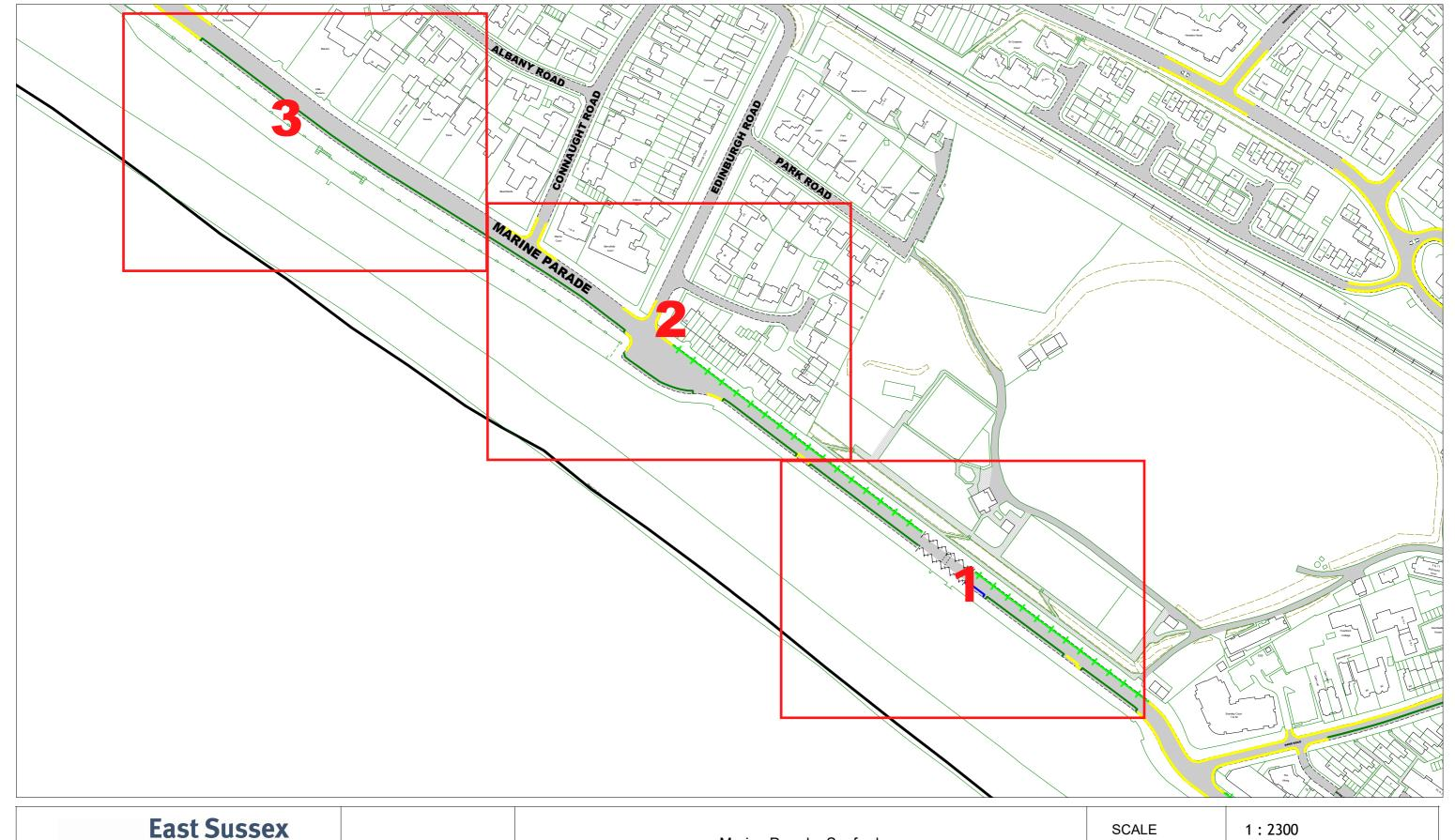
SCALE	1:700
DATE	01/11/2023
DRAWING No.	LW23 22.2F
DRAWN BY	
	© Crown copyright. All rights reserved East Sussex County Council Licence No. 100019601 2023







SCALE	1:600
DATE	01/11/2023
DRAWING No.	LW23 23F
DRAWN BY	
	© Crown copyright. All rights reserved East Sussex County Council Licence No. 100019601 2023







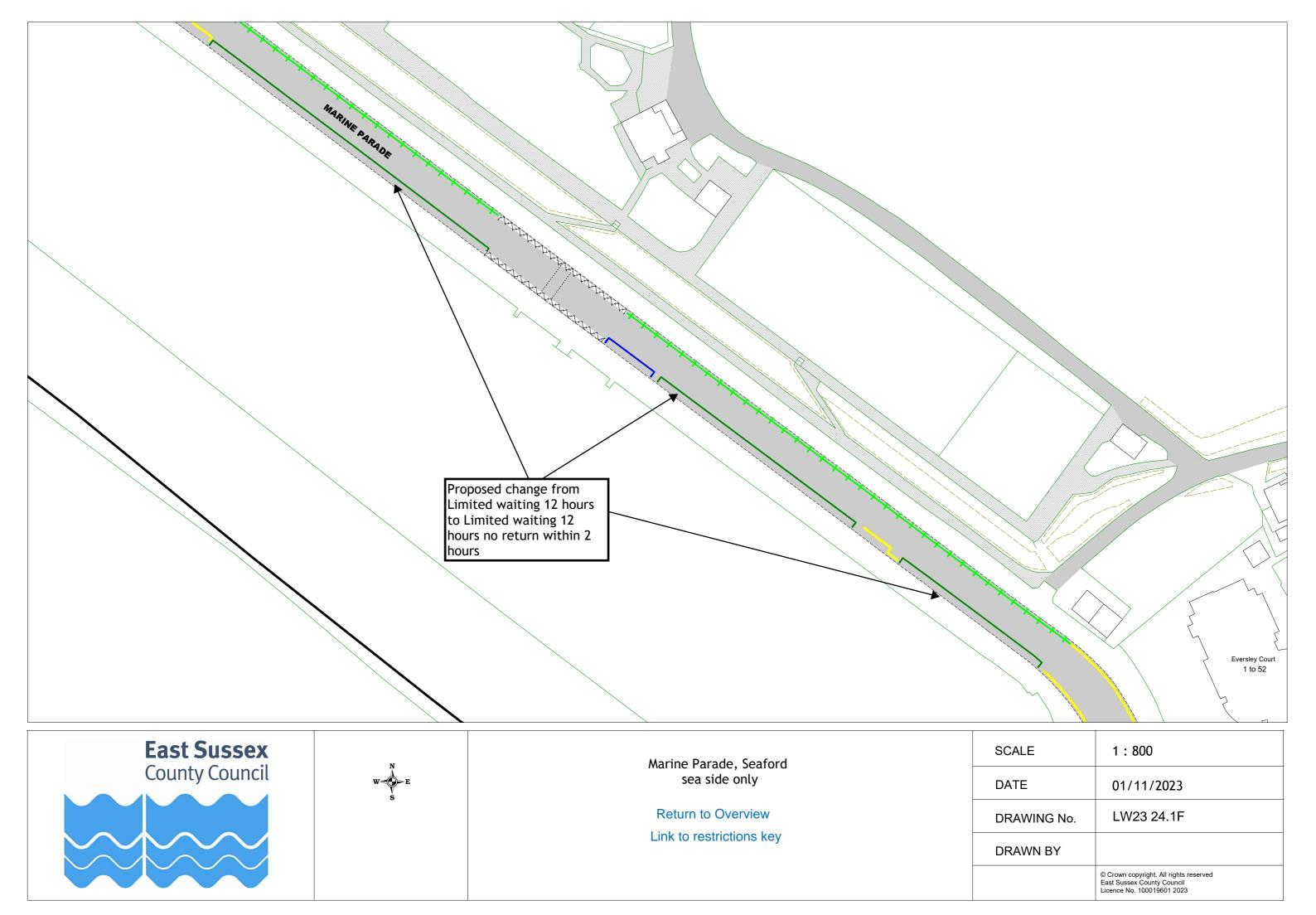
Marine Parade, Seaford sea side only

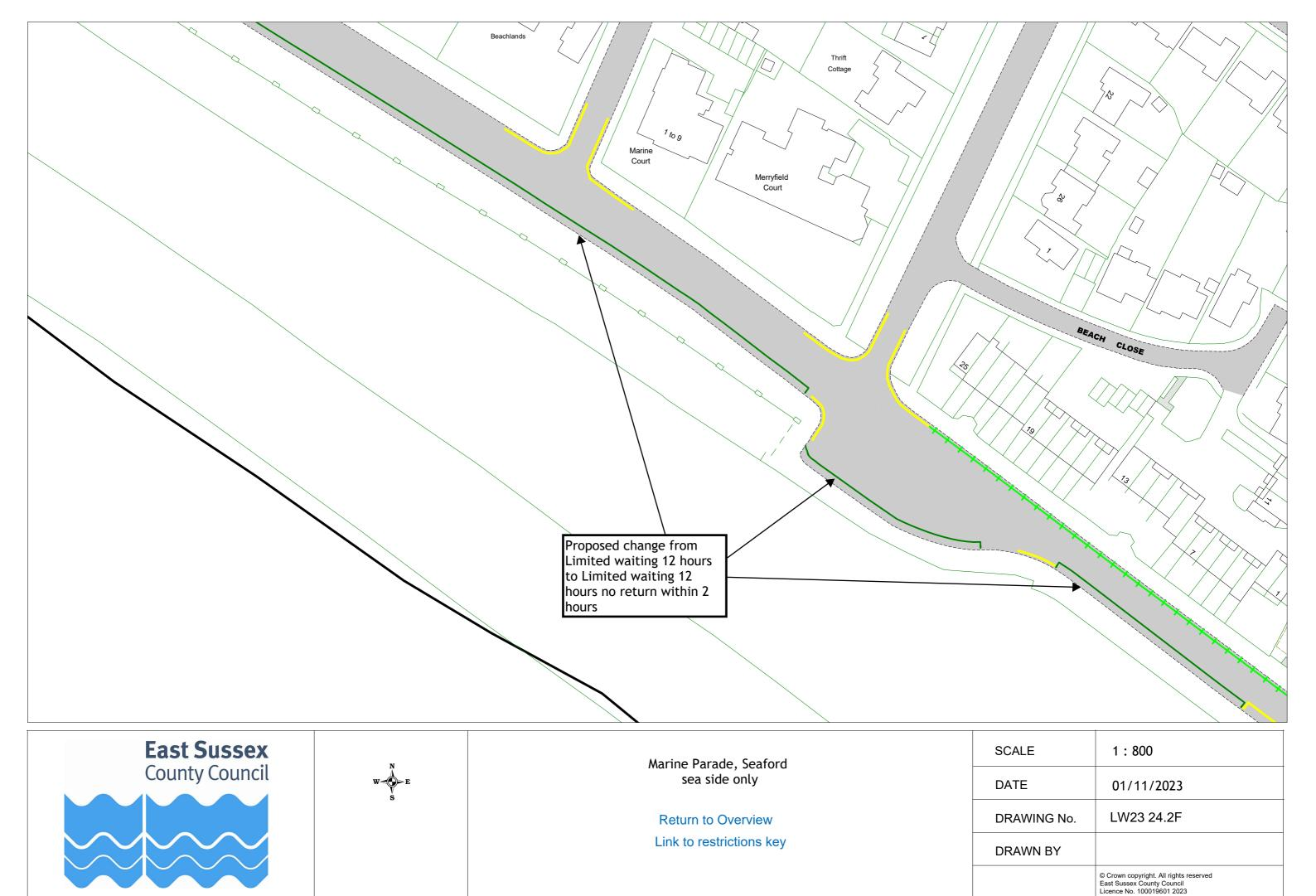
Overview plan in relation to LW23 24.1

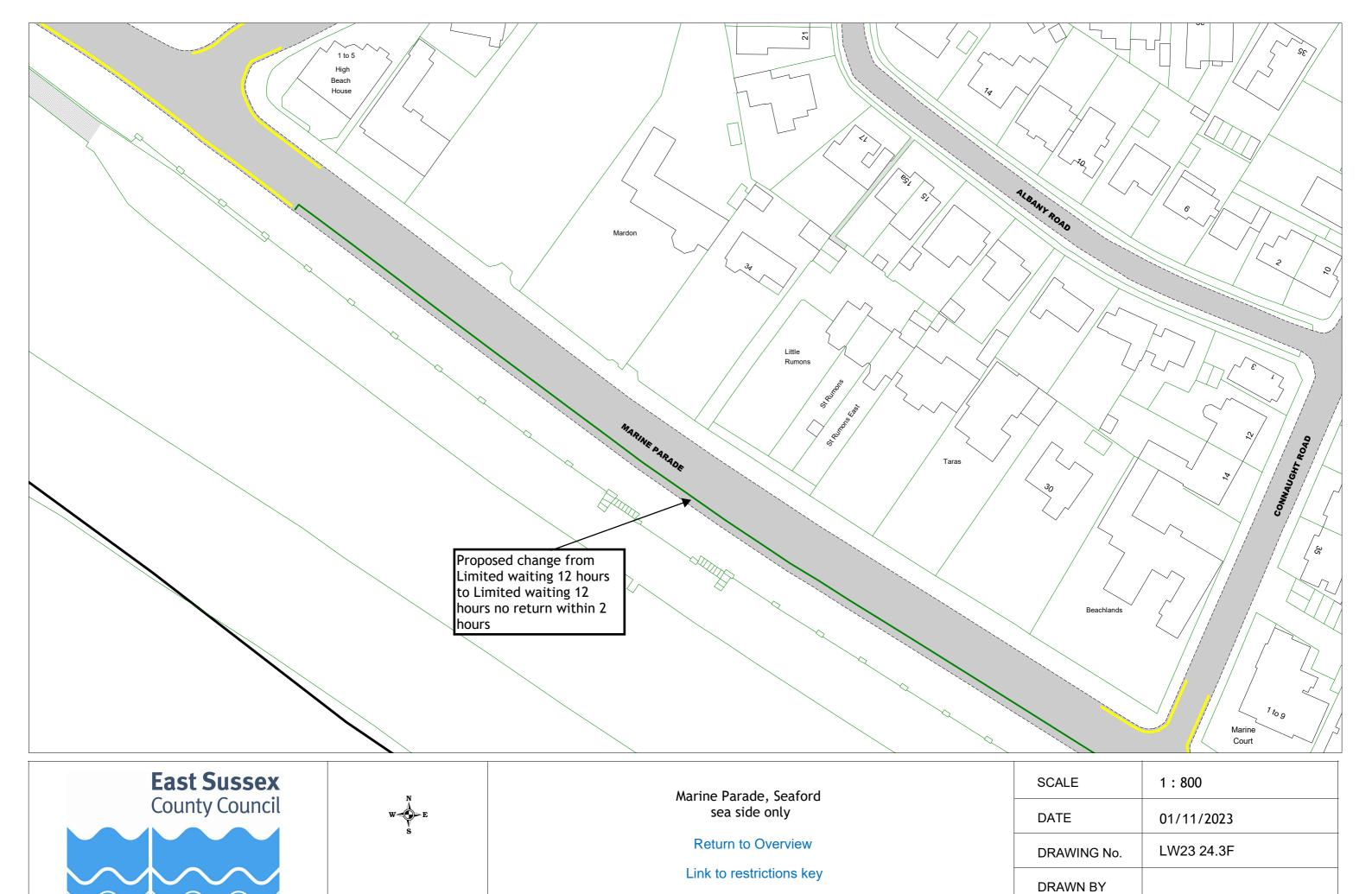
LW23 24.2

LW23 24.3

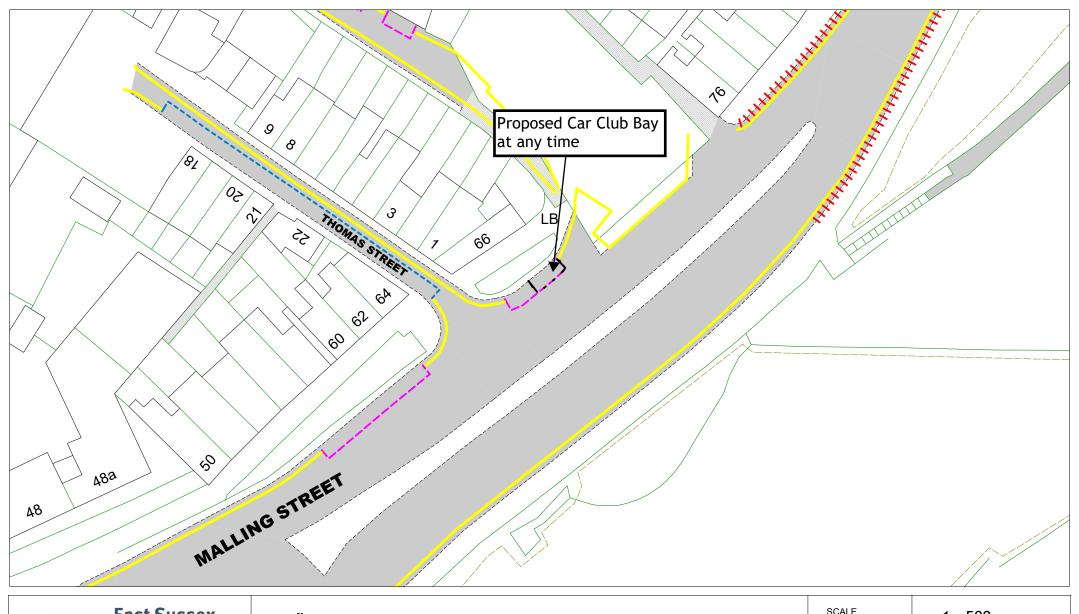
SCALE	1:2300
DATE	01/11/2023
DRAWING No.	LW23 24F
DRAWN BY	
	© Crown copyright. All rights reserved East Sussex County Council Licence No. 100019601 2023







© Crown copyright. All rights reserved East Sussex County Council Licence No. 100019601 2023

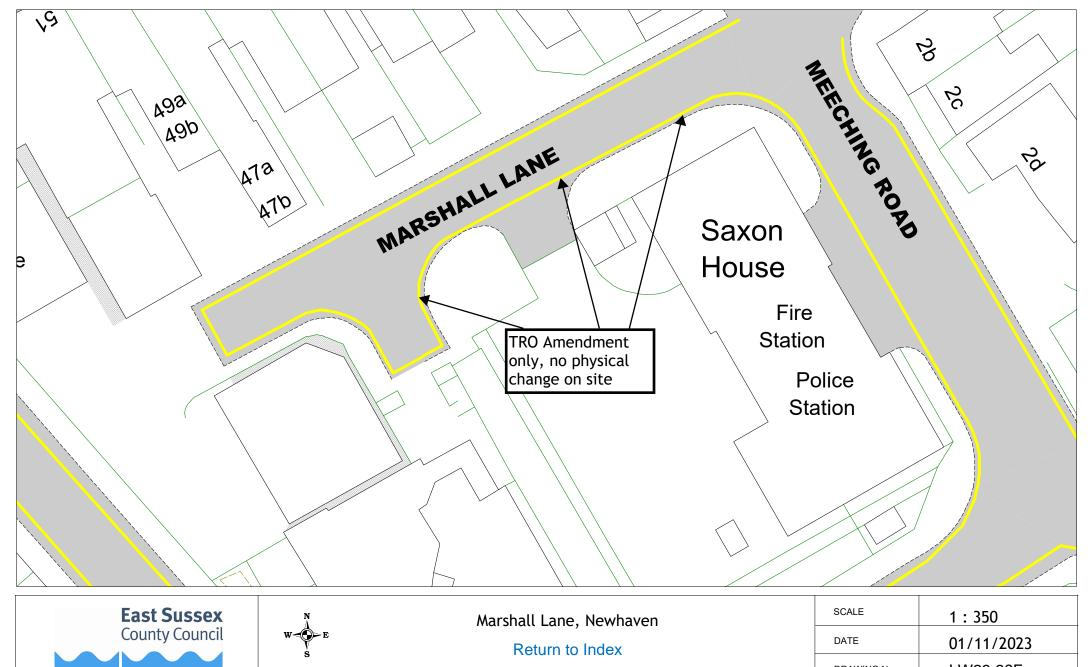






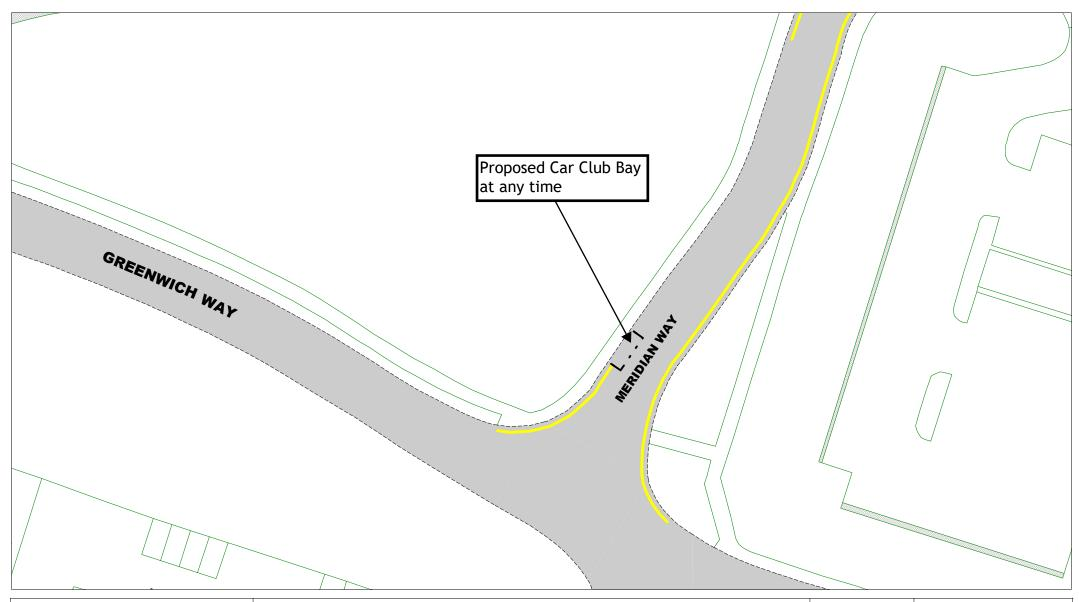
Malling Street, Lewes

SCALE	1:500
DATE	01/11/2023
DRAWING No.	LW23 25F
DRAWN BY	
	© Crown copyright. All rights reserved East Sussex County Council Licence No. 100019601 2023





SCALE	1:350
DATE	01/11/2023
DRAWING No.	LW23 26F
DRAWN BY	
	© Crown copyright. All rights reserved East Sussex County Council Licence No. 100019601 2023



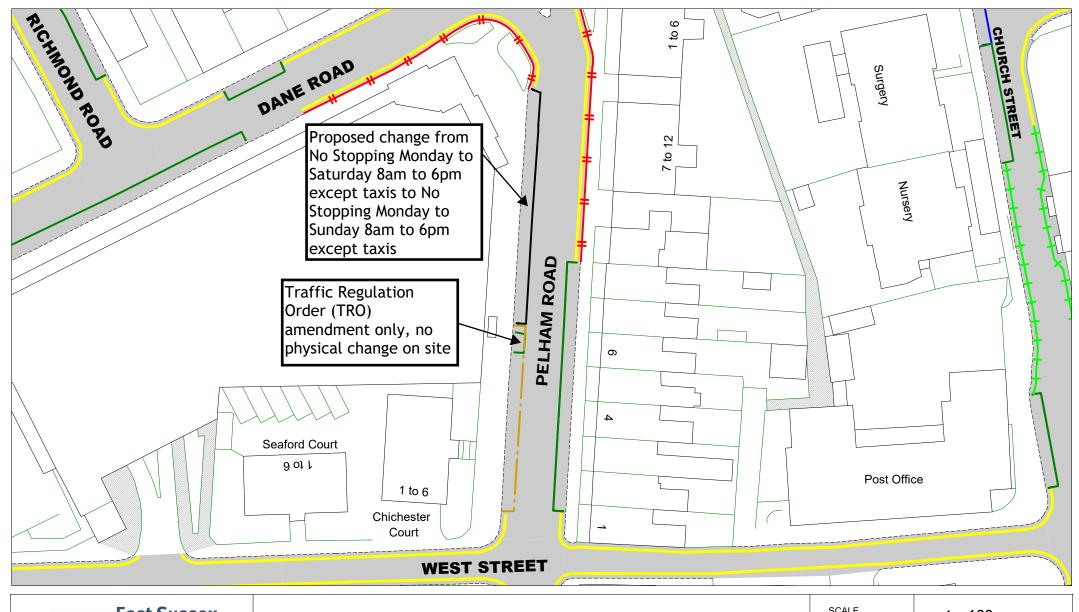




Meridian Way, Peacehaven

Return to Index

SCALE	1:500
DATE	01/11/2023
DRAWING No.	LW23 27F
DRAWN BY	
	© Crown copyright. All rights reserved East Sussex County Council Licence No. 100019601 2023



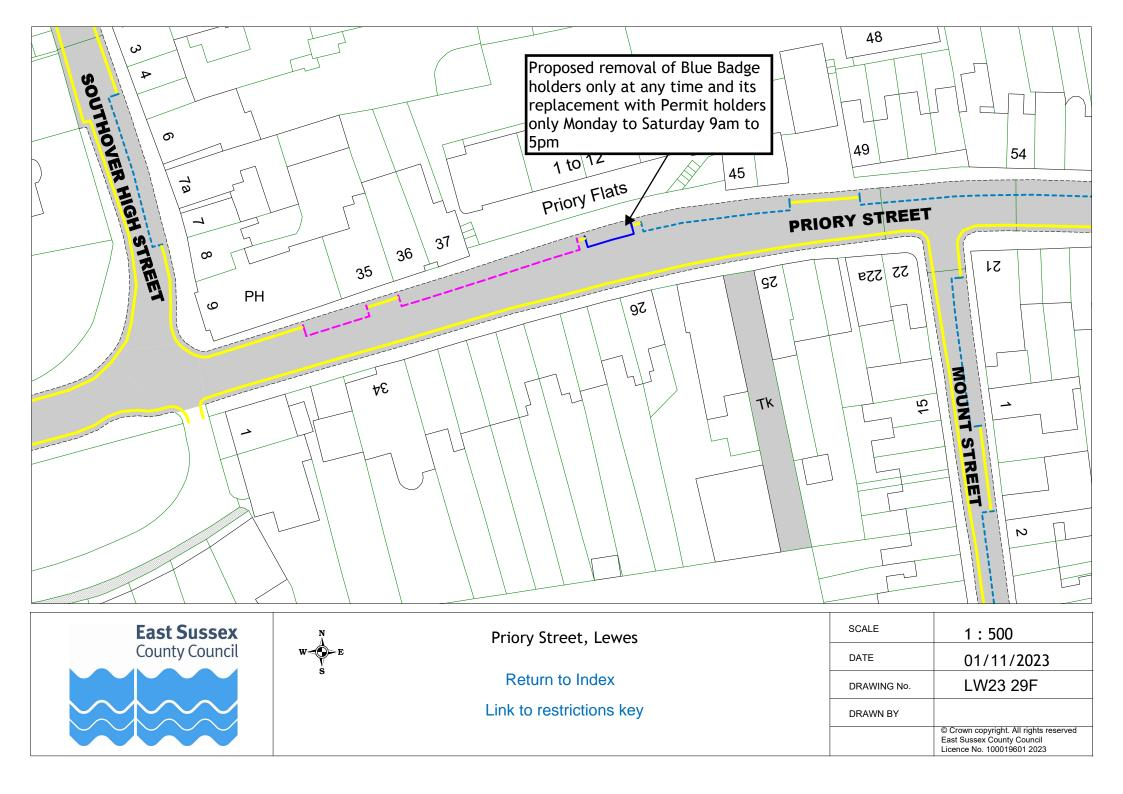


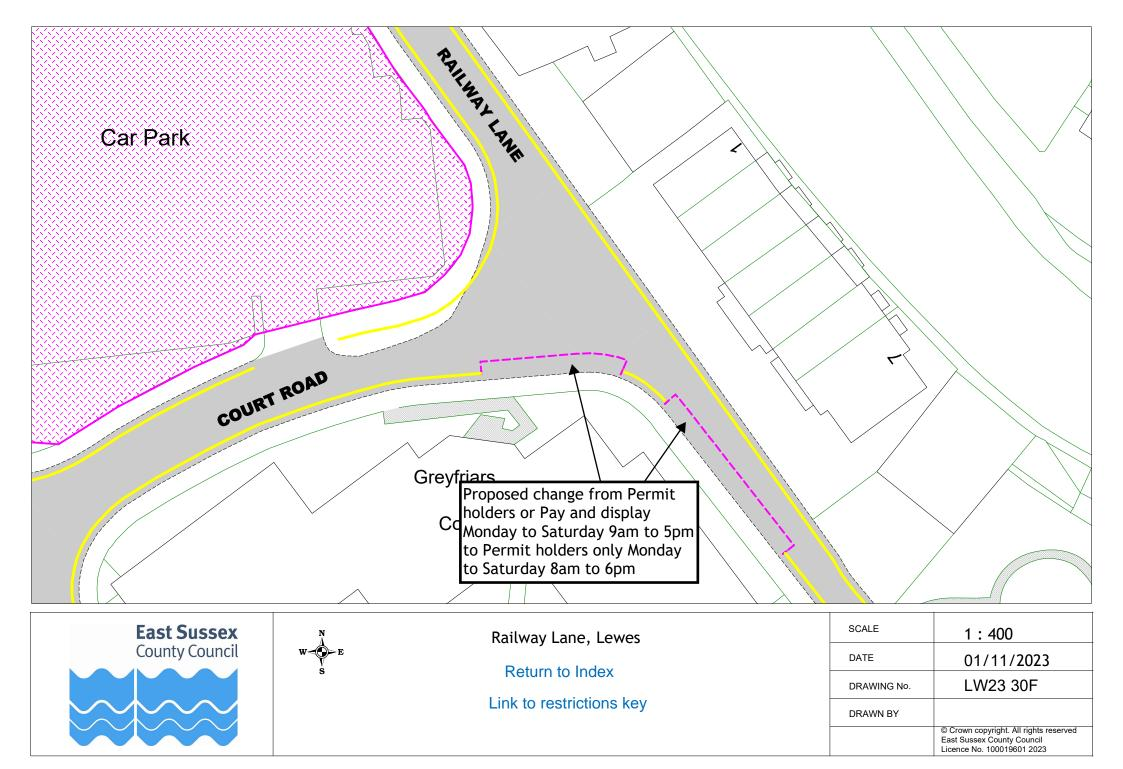


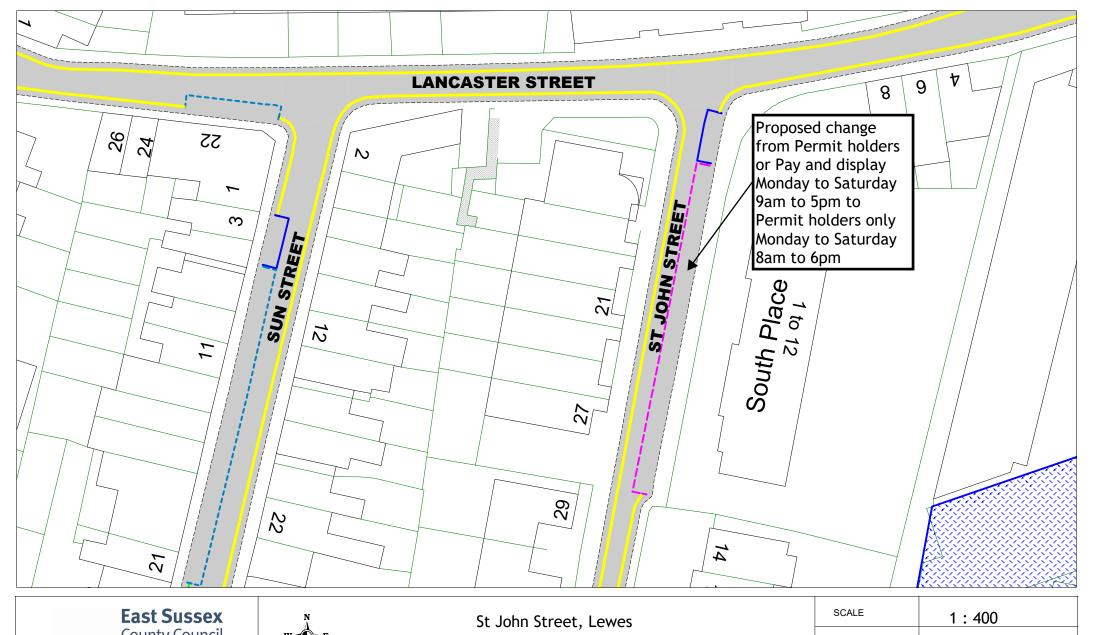
Pelham Road, Seaford

Return to Index

SCALE	1:600
DATE	01/11/2023
DRAWING No.	LW23 28F
DRAWN BY	
	© Crown copyright. All rights reserved East Sussex County Council Licence No. 100019601 2023



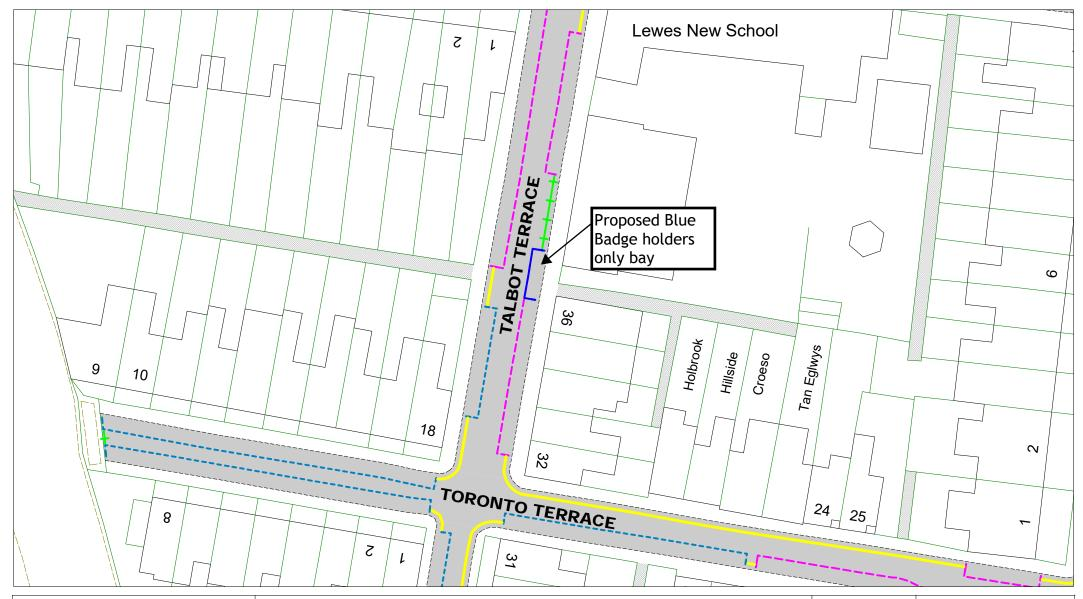








SCALE	1:400
DATE	01/11/2023
DRAWING No.	LW23 31F
DRAWN BY	
	© Crown copyright. All rights reserved East Sussex County Council Licence No. 100019601 2023







Talbot Terrace, Lewes

Return to Index

SCALE	1:500
DATE	01/11/2023
DRAWING No.	LW23 32F
DRAWN BY	
	© Crown copyright. All rights reserved East Sussex County Council Licence No. 100019601 2023

